REPORT OF THE INTERSESSIONAL MEETING OF PANEL 2

(Part I - Issues related to management of BFT fisheries and farming) (Online, 1-3 March 2022)

1. Opening of the Meeting and meeting arrangements

The meeting was opened by the Chair of Panel 2, Mr. Shingo Ota (Japan).

2. Nomination of Rapport

The European Union (EU) agreed to serve as rapporteur for the meeting.

Maeve White (EU-Ireland) was appointed as rapporteur for part one of the meeting.

3. Adoption of Agenda

Part I of the proposed Agenda was adopted and is attached as **Appendix 1**. The Chair explained that proposals submitted by CPCs would be considered under item 6 of the Agenda.

The Executive Secretary introduced the participating delegations. **Appendix 2** includes a list of delegates from each participating CPC as well as observers.

4. Consideration of fishing, farming, inspection and capacity management plans for 2022 presented by CPCs

The Chair reminded Panel 2 that the Secretariat had circulated a template to be used for the fishing plans this year (Document CP-47) but not all CPCs had used it. Japan had submitted a list of questions for CPCs, some of which had already been answered but some questions remained outstanding. The "Questions and comments on Fishing, Farming, Inspection and Capacity Management Plans" are compiled and contained in **Appendix 3**.

It was also agreed that CPCs should include a list of all designated ports for landing and transhipment in their fishing plans, whether in the body of the text of their report or as an annex.

The Chair suggested that the plans be reviewed in alphabetical order as usual.

Albania

Albania indicated that its plan was very similar to last year's. Albania requested to carryover 8.5 t from 2021 to 2022. In answer to Japan's question on the minimum number of random control checks in farms, Albania stated that 100% of cages would be covered due to the size of the farms.

The Chair requested that only ports designated for landing and transhipment of tuna should be included in the list of designated ports. The European Union expressed concern that the bycatch quota of 1 t was quite low and reminded Albania that discarded bycatch should also be recorded and deducted from the quota. Albania explained that their artisanal vessels are <6m and unable to catch BFT. The European Union asked that a text reflecting this be added to the fishing plan.

Japan and the European Union both questioned why the wild input (700 t) increased from last year (170 t) while the catch quota remained the same as in 2021. These CPCs also requested an explanation about why the farming capacity (1,200 t) increased from last year (500 t) and wondered if the number of cages increased. Albania explained that farms intend to import live BFT from other CPCs. Japan asked for clarification on the definition of capacity as the term "average" seems to mean different things to different CPCs. Albania explained that it was using the term average as found in the SCRS calculation on growth rate. It was confirmed that the figures were approximate but correct figures would be provided to ICCAT in due course when fish are imported and placed in the cages.

The United States suggested that row 3 should include text from last year (with reference to para 35 of *Recommendation by ICCAT amending the Recommendation 19-04 amending recommendation 18-02 establishing a multi-annual conservation and management plan for bluefin tuna in the eastern Atlantic and the Mediterranean* (Rec. 21-08)) to clarify bycatch: "If any bluefin tuna below the minimum size are caught and retained or discarded dead, they will be confiscated and will be counted against Albania's quota." The United States also suggested adding footnote 1 below the capacity table to show all of the math, including transfer of the unused 2021 quota.

Albania submitted a revised plan with corrections suggested by Panel 2 and the plan was subsequently endorsed.

Algeria

Algeria introduced its revised fishing plan which was responding to four queries submitted by Japan. This plan included all necessary tools and means to comply with ICCAT Recommendations which had been transposed into national legislation. Algeria would place inspectors on each vessel to supervise and monitor compliance. Algeria had reduced the bycatch quota to 5 t compared to 9 t in 2019 as the 9 t was not being fully utilised.

In response to a query from the Chair, Algeria confirmed that there was no carryover request for the 2021 unused allocation. The Chair also queried page 7 of the fishing plan which states that Algeria cannot dispatch any inspection vessel this year as part of the Joint International Inspection Scheme, while page 8 states that efforts are being made to participate with other CPCs.

Algeria explained that funds were not currently available for the inspection scheme, and it had worked with Tunisia and tried to cooperate with other CPCs. Inspectors on vessels would perform dual roles of inspecting and observing vessels to ensure compliance with ICCAT Recommendations. The European Union pointed out that there is provision that if a CPC has more than 15 purse seiners, it should dispatch an inspection vessel, and expected to see that in the next revision.

The Chair queried if Algeria could work with other CPC enforcement programmes but, if not, Panel 2 should examine the risk analysis conducted by Algeria. The European Union supported this, while stressing the need to see rationale on not participating in the Joint International Inspection Scheme.

Algeria was asked to use the new table and ensure figures are entered correctly. A footnote was also required to explain the calculation of the adjusted quota as per other fishing plans.

The European Union questioned how Algeria would handle the change to Rec. 21-08 which enters into force in June this year and is midway through the fishing season. The Chair noted that Japan had also asked this question, but the response was unclear.

Algeria replied that they had already answered Japan stating that this would be a transition during the fishing season while vessels would be out to sea. They intended to partly implement what could be implemented, and Algeria was updating regulations for this purpose.

The European Union also noted that there is a 121% increase in the capacity of purse seiners in the Algerian fishing plan in comparison to 2018. While developing coastal countries are entitled to a derogation from the 20% maximum increase under paragraph 20 of *Recommendation by ICCAT amending the Recommendation 18-02 establishing a multi-annual management plan for bluefin tuna in the eastern Atlantic and the Mediterranean* (Rec. 19-04), the European Union questioned the longer-term capacity plan and whether the final number would be commensurate with fishing opportunities. Algeria stated that a strategy was in place, and they did not intend to grow indefinitely. They assured Panel 2 that, in any case, these vessels would always follow rules and will stay within the capacity limit.

The United States asked for "Eastern Atlantic and Mediterranean" to be specified in the text rather than international waters. Algeria clarified that it was the Mediterranean.

Algeria submitted an updated version of the plan which covered the transition from Rec. 19-04 to Rec. 21-08 and the Mediterranean as the fishing ground under fisheries openings. Algeria also added new text on its risk analysis to get an exemption from the mandatory participation in the Joint International Inspection Scheme. The capacity table was updated as requested by the Chair along with a footnote explaining the calculation of the figures.

The European Union suggested a new text as regards the transition to Rec. 21-08 that it would apply Rec. 21-08 as of its entry into force during the 2022 bluefin tuna fishing campaign. Algeria agreed to make this change. With these changes the Algerian fishing plan for 2022 was endorsed.

China

China submitted a fishing plan for 2022 in line with previous years. Following comments from Japan submitted in advance of the intersessional meeting, China made the capacity table clearer and added a sentence on designated ports for in-port transhipment.

The Chair confirmed China's intention not to carry over any unused quota from the 2021 fishing season and asked for a list of all designated domestic ports.

The United States, supported by the Chair, asked that the text on designated ports used in Section 6 of China's 2021 report be reinserted in the 2022 fishing plan.

The European Union asked China to specify the domestic laws referred to in their fishing plan. The European Union pointed out that how China intends to monitor quota usage was unclear and requested additional explanation. China replied that a text would be added to make this clear.

China submitted a revised version with six modifications; confirmation of no carryover, capacity table updated, domestic law and regulations added, list of ports added, including additional ports in Cabo Verde and Spain, inspection plan updated, and observer coverage updated to 50%. This revised plan was endorsed.

Egypt

In response to Japan's comments on bycatch, Egypt advised that they were checking requirements to register new vessels as they were currently under-capacity. Egypt expressed its intention to amend the fishing plan once vessels are registered and update all calculations. Egypt clarified that the majority of their fleet would not target bluefin tuna and landing inspections would be in place for bycatch, but no bycatch had been recorded so the 1% set aside for bycatch would be enough.

The Chair confirmed that there is no request for carryover of unused quota and advised Egypt that under paragraph 50 of Rec. 21-08, CPCs shall identify the total number of fishing vessels larger than 24 m and purse seiners as part of the fishing plan to judge if its total capacity is over- or under-capacity.

The European Union asked if bycatch is recorded in logbooks and requested clear language. The European Union also stated that the inspection plan did not provide details on cross checks, noting that how they would be performed should be specified. Egypt clarified that they would be recorded in logbooks although there had been no bycatch and that logbooks would be cross checked in port on landing.

The European Union further asked if the plan could show that fishermen are required to discard bluefin tuna if any accidental catches occur, and these also need to be recorded. Egypt advised that they had issued regulations to not allow any vessel to catch bluefin tuna unless authorised. Egypt also advised that it had done a study with the GFCM which confirmed there had been no discards as most of the fleet operate within coastal waters where there are no bluefin tuna. The Chair requested that Egypt add text to their plan explaining this study and characteristics of vessels not going outside of coastal waters and that there was no possibility that these vessels would catch bluefin tuna.

Egypt submitted a revised plan which included the number of purse seiners authorised (3) and a statement in paragraph 37 on bycatches outlining the GFCM study showing no discards as most vessels are less than 24 m and operate inshore. The capacity table was updated to include reference to these three vessels and to reflect under capacity. In response to the request of the European Union, Egypt added language to the plan to make it clear how cross checks would be performed. Egypt's revised fishing plan was endorsed.

European Union

The European Union expressed its intention to implement Rec. 21-08 from early January, however, they reserved the right to submit the revised farming plan as under Rec. 19-04. There were no significant changes compared to 2021 apart from a transfer to the United Kingdom of 0.25% of the total European Union quota and a request to carry over 5% of the unused quota from 2021. Purse seiners and towing vessels would provide VMS data every hour with a two-hour interval for other vessels. The recreational tagging programmes would continue with 175 tagging vessels around Ireland and Nordic areas. The provisional farming plan redistributed unused capacity in unused farms to others but all within the European Union ceiling.

The Chair requested the list of designated ports to be annexed to the fishing plan with language referring to the same in section one. The Chair also reminded that two questions had been posed by Japan. The first question related to the catch limit for recreational fishing, and the European Union advised that there would be a limit of one fish per vessel per day and that these fish cannot be sold as commercialisation of recreational catches is prohibited.

The second question from Japan related to an investigation into the monitoring and control of farms in Croatia. The European Union responded that as this was an ongoing infringement procedure by the European Union with regard to Croatia, they were not authorised to make details of the case publicly available but provided a press release. Extended discussions were held on this point with CPCs asking for more details than the European Union was able to provide considering the ongoing status of the investigation. Japan and the United States were concerned that this was evidence of non-compliance within European Union farms and lack of proper monitoring and control on farms. Japan informed that it had suspended imports of Croatian farmed tuna and started bilateral consultation with the European Union as it was not confident that they had been properly monitored under ICCAT rules, and that the European Union would be able to properly monitor them in the coming farming season.

The European Union responded that: (i) it wished to give further details on Croatia but was constrained by law; (ii) the European Union took these observations very seriously, and, hence, had started the infringement procedure; (iii) no one should question the commitment of European Union to properly implement ICCAT rules; (iv) the infringement procedure was initiated in February 2022, and Croatia had two months to respond or request an extension; (v) the timeline of the procedure depended on this response since Croatia may disagree with the findings. The European Commission will review the response and provide a reasoned opinion as final decision; however, Croatia may bring this to court if they disagree. If it goes to court, it will go to at least 2023; and (vi) cases are often resolved in the first stage if the Member State agrees with findings and have remedy or can prove that the findings were incorrect.

The Chair questioned how the fishing plan can be endorsed if the result of the infringement procedure is unknown. The European Union stressed that there had been no precedent of a plan not being endorsed because a CPC did not implement the controls and that compliance is a discrete process that is separate to the fishing plan and should not be conflated. Iceland supported the European Union on this point.

The United States expressed concern about the situation and noted that these plans should represent how CPCs will actually monitor, control, and enforce their fisheries for eastern Atlantic and Mediterranean bluefin tuna for 2022. Agreeing that the Compliance Committee should consider this case during the 2022 Annual Meeting, the United States asked the European Union to provide assurances for the record of the March Panel 2 meeting that they would follow up on the case while ensuring that EU Member States follow all the rules this year and to provide details of the case, including discussing any wrongdoing and actions taken to address it, during the Compliance Committee sessions at the Annual Meeting.

While Japan was not fully satisfied with the European Union's explanation, it agreed with the United States and asked the European Union to record its commitment to follow up this case and keep ICCAT informed of progress as well as make necessary measures if infringement found in Croatia is confirmed. With these conditions, Japan will not block endorsement of the EU fishing plan. Japan also requested that the European Union engage in bilateral discussion with Japan on import of bluefin tuna farmed in Croatian farms before 2021 to Japan.

The European Union provided a statement for the record. The statement on the infringement procedure, "Statement by the European Union on the implementation of the European Union's eastern Atlantic and Mediterranean bluefin tuna fishing, farming, inspection and capacity management plan for 2022" is included as **Appendix 4**. The European Union also pointed out that no other CPC has a system as transparent as the European Union, saying that if similar problems occur in other CPCs, it does not get raised until a meeting of the Compliance Committee. The European Union had an additional level of compliance and security through an independent body monitoring the fishing activity of Member States. The European Union said that it does more than any other CPC in this area and is taking steps to ensure compliance.

Japan also asked questions to all farming CPCs on the definition of capacity and to specify if they plan to apply derogations regarding the use of ICCAT regional observers at harvest. The European Union farming management plan stated it would implement 100% regional observer coverage, and Japan asked the European Union to specify if a derogation was to be applied. Japan also queried if the European Union was planning to carryover farmed bluefin tuna from the previous farming season.

The European Union reminded Japan that there was no definition of farming capacity in the ICCAT Recommendations, and each CPC had discretion on internal definitions. The European Union suggested that Panel 2 should look at a harmonised approach in future. There is no definition in European Union law either in terms of total farming capacity, maximum amount that can be in cages at any moment. Interpretation could differ between Member States, but the EU noted it was open to examining the topic and harmonising the approach between CPCs. Regarding the derogation for harvest, the European Union confirmed that this would not be applied until it is transposed into European Union law.

The United States sought clarification on the text on intra-farm transfers. The European Union clarified that this was an editing error and agreed to remove the text. The United States also recalled that last year, there was Panel 2 agreement that work was needed regarding wild fish input capacity definitions. The United States noted it would like Panel 2 to harmonise the definitions on farming capacity this year in Rec. 21-08.

The European Union's revised plan included language on underharvest and carryover. It clarified that sport and recreational catches could not be marketed and included the European Union legislation outlining the same. A text outlining the carryover in farms was added along with a footnote on bycatch. Language was added to clarify that transposition into European Union legislation was underway. The revised EU plan was endorsed.

Iceland

Iceland set aside 10 t for bycatch which is 4.4% of the quota and clarified that if this should not be enough, they would have every means to regulate the catches of vessels and bycatch throughout the fishing season and a formal notification would be made to ICCAT.

The Chair asked for a list of designated ports for landings to be added to the plan. The United States asked Iceland to add a footnote for adjusted quota calculations.

Iceland made these two adjustments, and the revised plan was endorsed.

Japan

Japan's 2022 fishing plan was almost the same as last year's. Since the human observer coverage was reduced last year due to Covid-19, Japan trialled an Electronic Monitoring Scheme (EMS) on bluefin vessels. For 2022 subject to Covid-19 Japan would make every effort to ensure 20% observer coverage and continue EMS trials. Japan expressed its intention to provide results of these trials at the Second Meeting of the Electronic Monitoring Measures (EMS) Working Group in June.

The Chair advised that while landings are possible only at domestic ports, domestic ports for landing are not designated, and requested Japan to include these in the revised plan.

The European Union asked if there were a reference to the current situation and contingency from Covid-19 in the plan regarding observer coverage and requested Japan describe it. The European Union also requested Japan to include risk analysis for Japan not being part of the Joint International Inspection Scheme for longliners.

Japan advised that the contingency plan for observers is the trial of the EMS. Due to Covid-19 Japan had and may have future difficulty in placing human observers for distant-water fishing vessels. Japan further advised that the risk analysis was included in section 4 of the fishing plan which described measures that would go beyond what is required by ICCAT. Japan agreed to provide further details on the risk analysis if the European Union requires.

The United States recollected that Japan used to deploy an inspection vessel as part of the Joint International Inspection Scheme and requested Japan to briefly describe what changed in terms of their monitoring and control that they now think it is strong enough without deployment of an inspection vessel.

The Chair advised Panel 2 that Japan used to dispatch one inspection vessel to the North Atlantic but, in the last several years, Japan had been encroached by so many fishing vessels from neighbouring countries that Japan needed to control vessels within its own EEZ and could no longer send such vessels to the North Atlantic. A discussion took place a few years back where Japan asked for this derogation.

The European Union advised that they were not questioning this history; however, the essence of the text on the risk assessment was saying that they do not need it as they can detect it through eBCD. If that was the case, no inspection would be necessary, which is not the case in the European Union's view. The European Union requested Japan to add a text to explain the situation in more detail.

Japan agreed to review this and provide an additional text for review.

Japan made two revisions: an addition of the list of domestic ports for landing (10 ports) and an additional text on risk analysis, explaining that all bluefin, whether legal or illegal, would have to be landed at domestic ports subject to 100% inspection and all would have to be tagged so that poached bluefin tuna could be easily identified. Japan's revised plan was endorsed.

Korea

Korea requested to carryover 10 t of unused quota from 2021. As Korea had no other tuna vessels in the ICCAT temperate zone there was a very low chance of bycatch and Korea set aside 0.5 t for bycatch purposes. Korea expressed its intention to perform landing inspections on 20% of its bluefin tuna landings.

The United States asked Korea to use the updated template and add a footnote on bycatch. The Chair asked Korea to include a list of designated ports in their revised fishing plan.

Korea added the list of ports and revised the capacity table using the new template with two footnotes clarifying a maximum of 4 longliners and bycatch calculations.

The plan was endorsed with the understanding that Korea would advise ICCAT once the list of domestic ports for landing is confirmed.

Libya

Libya submitted a similar plan as last year but updated to take account of Rec. 21-08. The Chair confirmed that there was no request to carryover unused quota from the 2021 season. The plan was endorsed after some minor errors were rectified.

Morocco

Morocco's plan was basically the same as last year. Morocco requested a carryover of 24.65 t from last year. It would use 18 traps and four purse seiners along with small scale artisanal vessels. 20 t was set aside for bycatch. Morocco authorised three farms. The fishing plan defined "the wild input" as the amount that will be farmed and "the farming capacity" as the maximum wild bluefin tuna that a farm is authorised to cage during season. Morocco recognised that not all CPCs would agree with this definition and looked forward to a common definition. Morocco expressed its intention to continue the study on growth rate based on stereoscopic footage and length and weight at caging using artificial intelligence and would contribute to the SCRS study.

The Chair advised that fishery openings on page 2 referred to several different seasons depending on different location and Morocco would need to make a request to apply the derogation to the earlier open fishing season. Names of ports designated for transhipment should also be added.

A discussion was held on the correct assignation of the small-scale vessels which target bluefin during their migration, namely, whether these vessels should be subject to a sectoral quota instead of bycatch quota. The Secretariat pointed out that all 17,000 vessels would have to be added to the ICCAT list of authorised vessels if they are to have a designated sectoral quota rather than the bycatch quota. While recognizing the large number of vessels involved, it was suggested that it might be appropriate for the vessels in question to be on the ICCAT record. Morocco explained that: (i) these are very small vessels <7m that do not target bluefin but happen to catch them as they are inshore during the migration; (ii) these vessels do have logs and their catches are reported in the eBCD.; (iii) this bycatch is discussed every year because it is so unique and many of the vessels catch only 1 or 2 fish; and (iv) Morocco will make sure that the quota reflects it. Morocco asked Panel 2 to make an exception for this quantity of fish caught by small-scale vessels as 424.65 t is being allocated to small-scale vessels along with a 20 t for bycatch. While not wishing for this issue to hinder endorsement of Morocco's 2022 fishing plan, it was suggested that this matter could be further considered by Panel 2 during the 2022 ICCAT Annual Meeting, as needed.

The Chair requested that this remains in the bycatch column and that the issue be discussed by the eBCD Technical Working Group (TWG) for a solution. Morocco explained that it is not necessary to reopen the issue within the eBCD Technical Working Group, given that there is already a procedure for reporting bycatch, and that through application of this procedure, the vessels concerned are registered on the eBCD record and their catches are reported in the eBCD system. The Chair also suggested that Morocco use the same language as is used by the European Union in section three of their plan.

The European Union pointed out that for different fishing seasons, purse seiners would be unable to move from one area to another and therefore only able to partake in one fishing season.

The European Union asked for clarification on random controls in fattening farms, as the fishing plan did not make it clear if Morocco intended to do random controls. Morocco stated that the plan clearly indicated that random controls of at least 10% of the number of cages on each farm will be carried out following the conclusion of caging operations.

In response to the European Union comment, Morocco advised that it would submit the number of vessels specific to each season ahead of the opening of the seasons.

Japan asked Morocco, for the sake of consistency, to follow the same format as other CPCs in the capacity management table where a CPC deducts bycatch from its original quota plus carryover and show whether there is any over- or under-capacity.

Morocco modified fishery openings and asked for a derogation for 15 May in the East Mediterranean. A list of designated ports was added.

The Chair requested that some figures in the capacity table be changed to reflect the discussion as well as follow the established practice. This revised plan was then endorsed.

Norway

Norway submitted a new plan to address the comments that Japan circulated ahead of the meeting. This year's plan followed Rec. 21-08 and requested a 5% transfer of the unused quota from 2021 totalling 15 t. The main difference from the 2021 plan was an 18 t sectoral quota for small-scale vessels and removal of quota for longliners. The small-scale quota would be for a maximum of 25 vessels. Norway corrected the number of purse seiners in several categories as there was an error.

Discussions centred on Norway's study into catch rates to assess if there is any over-capacity. Norway stressed that they had presented a study regarding catch rates in the Norwegian EEZ to the SCRS. The Chair of the SCRS advised that this report had been received but had yet to be validated. Panel 2 agreed to formally request the SCRS to review the paper.

The European Union asked for the exact lengths of vessels to be included in the plan to assess capacity. Norway explained that the small-scale vessel lengths are limited to 14.99m with three over that length being now incorporated in the longliners. Most longliners are 10m. The reason for including longliners in the plan was that Norway used to have them but now this gear is not the best for the Norwegian waters. The vessels are still in use but will use rods instead of longlines. In response to the question posed by the European Union on whether Norway had any towing vessels which would probably be necessary for Norway to conduct short-term storage of live bluefin tuna, Norway replied that the short-term live storage would not start until necessary modifications would be made to Rec. 21-08 and it would see if a purse seine vessel could transport cages or a towing vessel is necessary.

The Chair requested Norway to revise the capacity table and the list of boats and consider additional info on length of small-scale vessels and purse seiners.

Norway updated their plan to describe the number of purse seiners and revised the capacity table. There would be seven purse seiners between 24-40m and 1 >40m as was last year. There would also be three long line vessels. It clarified that vessels >11m would be obliged to transmit data. In answer to a question from the United States, the quota set aside for bycatch would be the same as 2021. Norway also referred to the exemption that the calculation of the capacity using the standard catch rates should not apply to the northeast Atlantic or those fishing mainly in its own EEZ and asked the Chair if they should demonstrate that the standard catch rates are not directly applicable to Norway every year in the fishing plan.

The Chair advised Norway that they would not have to demonstrate it every year but suggested that Norway request the SCRS to examine these methods and validate if they are suitable as had been discussed in previous years.

Norway's fishing plan was endorsed with correction of an error in the capacity table.

Syria

Syria did not attend the meeting and was unavailable to take questions. The Secretariat forwarded the following questions asked by the Chair and European Union:

- 1. Please confirm that Syria does not have any intention to request carry-over of any under-harvest from 2021.
- 2. Please indicate whether the fish will be destined for farming purposes, or whether they will be landed.
- 3. Please give more details on the domestic legislation under which the plan will be executed.
- 4. Please confirm that both national and regional observers will be boarded on the vessel, as currently indicated in the plan.
- 5. The comment on capacity/vessels is misplaced under the farming section.
- 6. The names of the authorised ports for landing/transhipment should be included in the plan.

Syria submitted a revised plan after the meeting, responding to all these points and the revised plan was endorsed through correspondence.

Tunisia

Tunisia expressed its intention to implement from 2022 Rec. 21-08. As a precautionary measure, one percent of the quota would be reserved for bycatch. Based on monitoring of bluefin tuna fattening activity in Tunisia (season 2021), Tunisia has not requested carryover of its quota for 2022 since all the fattening amount has been used up. Tunisia would participate in the Joint International Inspection Scheme. Japan provided several minor comments, which Tunisia agreed to reflect in the next version.

The Chair asked Tunisia to include the list of designated ports, amend adjusted quota and under capacity figures and revise the text as appropriate.

The United States noted that there was no reference to sealing activities, including whether they would request one year delay as per paragraph 238 of Rec. 21-08. Tunisia agreed to add such a reference to the fishing plan.

The European Union had similar questions for Tunisia as with Algeria regarding the development of capacity. As Tunisia increased purse seiners to 54 in 2022, the European Union asked if there is a development plan with end point in sight or there will be a constant increase in capacity. The European Union also stated that there was no indication in the plan about the VMS transmission frequency of towing vessels. It also pointed out that the number of farms would increase from 3 to 7 while the wild input capacity, which was fully utilized in 2021, would be the same as last year, questioning how such increase could be explained.

Tunisia replied that what had been fully utilized was not the input capacity and it meant that the fish in cages were fully harvested, resulting in no carry-over of the fish to the next farming season. Tunisia stressed that the increase in the number of vessels would be a gradual one compared with the previous years, reminding that Tunisia in 2012 immobilised almost half its fleet, i.e., some 20 vessels and had been trying to revive these vessels over the years. Tunisia stated that it would need those 54 vessels for the development and equitable allocation of its quota throughout Tunisia.

Tunisia amended the plan to include remarks on quota figures on the first page. Bycatch and adjusted quota figures were updated in line with the correct formula for calculating the same. Tunisia confirmed that it would use Rec. 21-08 for random controls. The list of designated ports was also included. Table 1 added *"and towing vessels"* to be in line with Rec. 18-10.

The Chair reminded Tunisia to amend the footnote under the capacity table and the plan was endorsed on that basis.

Turkey

Turkey informed that it would apply Rec. 21-08. Turkey would be happy to work with CPCs on common definitions of farming capacity.

The Chair confirmed that no carryover of unused quota had been requested and advised that as the fishing plan referred to multiple fishing seasons, Turkey would need to request a derogation to allow this.

The European Union noted that Turkey's plan was saying that operators may wish to use Rec. 21-08 in the Mediterranean high seas and sought clarification on whether some vessels could be fishing in both seasons. The European Union also requested confirmation that towing vessels would transmit VMS data every hour. The European Union also noted that the input capacity had increased from 2319 to 2792 while the farming capacity remained the same.

Turkey advised that it had not yet received applications for vessels to operate in the high seas, but Turkey would be able to notify upon request of any such applications once submitted. Turkey also advised that the VMS interval would be one hour for catching and other vessels in line with previous years and that it had no intention to increase the farming capacity, but the input capacity could be increased if the farmers increase the amount of live bluefin tuna imports, so as precaution the wild input were increased within the limit of reference years.

Turkey did not agree to the European Union's interpretation of Rec. 21-08 regarding fisheries opening as Rec. 21-08 did not prevent a vessel from moving between different areas so in previous years purse seiners operated from 15 May in the Eastern Mediterranean and then were entitled to move to the high seas once that season opened on 26 May. Turkey considered that the farming capacity is an established capacity while the input capacity is the limit that shall not be exceeded, and the input could be increased within the limit.

The European Union suggested that Panel 2 should look at whether a restriction to one fishing season should be included in the next review. The Chair agreed with European Union on the ambiguity in paragraph 28 of Rec. 21-08 and Panel 2 could consider modifying it in the future review.

Turkey added text regarding the derogation and explained that the VMS interval being every hour for towing vessels. The plan was then endorsed.

United Kingdom

The United Kingdom submitted the 2022 fishing plan in line with Rec. 21-08, which was similar to the last year's plan with quota to be used solely for bycatch and the catch and release tagging project. The United Kingdom advised that it was considering expanding the tagging project further from England and Wales to Scotland and Northern Ireland. The United Kingdom would have no commercial fishery in 2022 and had no intention to carry over any unused quota from the 2021 fishing season.

The Chair requested that the list of designated ports be added to the fishing plan. The United Kingdom submitted a revised plan, adding the list of United Kingdom ports as annex to the plan and making minor corrections. The revised plan was then endorsed.

Chinese Taipei

Chinese Taipei did not attend the meeting. The Chair explained that they would continue to refrain from targeting bluefin tuna and there would be no change to the past fishing plan. With no comments from Panel 2, the 2022 fishing plan was endorsed.

5. Determination of actions to be taken with respect to the plans under item 4

This item was discussed along with Item 4.

The Panel endorsed all the plans presented under Item 4 during the meeting. The endorsed plans are included in **Appendix 5**.

6. Consideration of issues of interpretation, and possible drafting amendments as required

Japanese proposal on growth rate observed in tuna farms

Japan submitted a revised proposal to the one submitted at the 2021 Annual meeting "Revised proposal on growth rates observed in bluefin tuna farms in the Eastern Atlantic and the Mediterranean". The revised proposal is attached as **Appendix 6**. Japan was concerned with the observed growth rates after farming as they could indicate underestimation of weight at capture undermining ICCAT conservation and management measures. Japan asked for data to analyse growth rates more effectively. Japan had concerns related to imports of farmed tuna and asked for greater transparency in farming practices.

Japan explained that at the 2021 Annual meeting, it had asked farming CPCs to monitor growth rates and to explain the reasons if growth rates are higher than those figures in the SCRS table and that while farming CPCs were providing farming information, this should be formalised in a recommendation to streamline the obligations of farming CPCs. Japan suggested that the eBCD system should consider developing functionality to automatically calculate growth rates.

Japan's proposal included a table summarising the basic role and responsibilities of farming CPCs, importing CPCs, and ICCAT regarding monitoring growth rates. Japan was of the opinion that it is a fundamental responsibility of the farming CPC to ensure that growth rates are coherent with the rate published by SCRS as stipulated in existing recommendations. The role of the importing CPC is to monitor growth rates to confirm that the farming CPC is managing farming activities properly so that importing CPCs can contribute to robust farming. The role of ICCAT is to decide or discuss any non-compliance identified.

Japan further advised that farming CPCs were providing comprehensive data to Japan on a voluntary basis, but there was no clear requirement in ICCAT regulations. Japan also stated that importing CPCs should have an obligation to monitor growth rates. If a higher growth rate is discovered, the importing CPC should advise the farming CPC who should then report to Panel 2. Japan also believed that the importing CPC should also have access to data on tuna being imported into other markets on eBCD and in that case the Secretariat would be asked to compile data.

The European Union welcomed the proposal as this had been an offline/ad hoc bilateral process to date. While the European Union was very interested in a transparent process applicable to all farming CPCs, there were some questions on whether this would fully replace the ad hoc process or if it would be an additional requirement. If this proposal does not replace the ad hoc process, it would not be beneficial.

The European Union also pointed out that in anticipation of receiving new updated growth tables, Japan's previous legitimate concerns could become out-of-date because the new tables would make these kinds of cases more rare/marginal. The question, therefore, would be whether we should create a significant additional reporting mechanism for something that might become much rarer.

The European Union also requested clarification on the frequency of reporting to the Secretariat, i.e., whether it should be annually or more frequent and if it could be changed during the year.

Japan expressed the intention to streamline what CPCs were doing bilaterally and multilaterally. If, in the short-term, the information could be made available through eBCD, the current bilateral framework would no longer be necessary, which could reduce the burden on farming CPCs. Japan also clarified that the reporting frequency should be annually to Panel 2, which would discuss and review growth rates in the previous year.

The United States welcomed Japan's efforts on this to address longstanding issues. The United States requested clarification on the European Union's point regarding the new growth formula just released. The United States requested the SCRS and the Secretariat to clarify if it would apply to fattening or if, it was for weight estimates at catch. It was clarified that the SCRS was to provide by August a new algorithm for fattened fish as the algorithm looking at wild caught fish was not appropriate for farmed fish.

The European Union clarified that the SCRS had presented certain updated growth rates last year which were supposed to be further validated this year or next year and when they would become available, the anomalies detected in the past could be explained as the previous tables did not reflect current farming practices. This would reduce the need for very heavy reporting obligations. The European Union expressed its willingness to work with Japan on this. The EU noted it would prefer for this to apply to every CPC so that the entire process could be more transparent and could provide sufficient assurance to Japan that Japan would no longer require a bilateral process.

Japan expressed its expectation that such anomalies would decrease with the new SCRS tables but stressed again that bilateral communication would no longer be necessary if data from the eBCD system could become available for importing CPCs. If an importing CPC would see anomalies, they would engage in bilateral dialogue with the farming CPC. The SCRS Chair confirmed that the final review of the growth rate study had not been completed yet as it had not been validated.

Japan advised Panel 2 that it would consider comments provided and resubmit the proposal.

European Union proposal

The European Union provided a draft template for reporting random controls, which was supported by Morocco. The United States suggested "the number of random controls shall cover at least 10% of the number of cages in each farm after completion of caging operations, always involving at least one control per farm and rounded up where needed" for clarity as a footnote for the box with percentage of cages controlled to indicate minimum requirement. This should show 10% minimum standard with every farm having at least 1 control. The United States also queried if there should be a reference to eBCD and record number tied together to connect this to Rec. 21-08 requirements.

The European Union agreed that eBCD information would be useful and proposed to add new column in section 2 to add eBCD data.

These changes plus grammatical edits were made to the proposal and endorsed by Panel 2. It was confirmed that this template would be used for the coming farming season. The revised "Template proposal to report random controls" is attached as **Appendix 7**.

Norwegian proposal on short-term storage

Norway reminded CPCs that they presented a concept paper on short-term storage of bluefin tuna at the 2021 Annual meeting where Panel 2 asked Norway to submit a concrete proposal at the 2022 Annual meeting. Norway advised Panel 2 that it submitted a proposal to this meeting to get valuable inputs from CPCs to brush up the proposal. Norway explained that the proposal was for short-term storage of 3 months with no aim for fattening with the goal to ensure better meat quality and avoid saturation of the market during Norway's short bluefin tuna fishing season. Norway suggested that this proposal be incorporated into Rec. 21-08.

The "Draft proposal amending ICCAT Recommendation 21-08" included two additions to definitions, namely, for storing cages and short-term storage of bluefin tuna. Norway was open to whether the short-term storage should be incorporated in its fishing plan, or a separate plan should be submitted for the short-term storage.

The European Union informed Norway that paragraph 145 of Rec. 21-08, which states that farming CPC should make sure a schematic plan is maintained with unique number of all cages, should also apply to the short-term storage and it would be useful to give a short description on different phases.

Norway advised that it was developing a four-phase plan:

- 1. Catches made by purse seiner will be monitored using an under-water sonar and camera.
- 2. Catches will be transferred through a transfer channel to a transport cage connected to net.
- 3. After transfer, the transport cage will be disconnected from the purse seine net and the vessel will bring the cage to a storage cage on coast.
- 4. Fish will be transferred from the transport cage to the storage cage.

Japan was broadly in favour of the proposal with a question on the duration of the short-term storage since previously Norway had explained that the purpose was to give bluefin a cooling down period to avoid burnt meat and if that is the objective, three months may be too long and several days or a week should be sufficient. Japan also asked if fish are fed when they are kept for more than several weeks and if fed, it would be difficult to control whether fish would gain weight and the control of the activities would be more complicated.

Norway confirmed that they had referred to burnt meat at the 2021 Annual meeting and the main goal would be to get a higher quality, but it would also be connected to the very short fishing season in Norway. This leads to every Norwegian bluefin coming to the market at the same time and Norway would like to prolong the season for market purposes. Regarding feeding, Norway had an experience of live storage of cod and three months was used for bluefin tuna as this had been incorporated in the national legislation for cod. Norway stated that this proposal was connected to research being done over the last few years and Norway hoped to get further data this year on how bluefin would respond to no feeding. Norway understood that the fish are usually very fat when they get to their waters and will not be hungry. Norway understood

the concern of the European Union and Japan and had no intention to create farming loopholes. Although in the case of cod, there is a legislation that there is a maximum of 4 weeks in a cage without being fed, Norway expressed its willingness to discuss this point further in Panel 2 and would try to provide further scientific information by autumn that bluefin could survive without being fed for a long period.

The European Union stated that this was an important topic which would require a well-defined scheme to avoid undermining controls for farming activities and that if a scheme is to be adopted, perhaps it should be limited to the Norwegian zone initially to collect more information. The European Union further indicated that since it resembles caging activities, when drafting a recommendation, there could be two basic choices; an amendment to Rec. 21-08 or a separate recommendation that would cross-reference parts of Rec. 21-08 related to caging and farming, which may be a preferable option. The United States supported this suggestion.

The European Union made several additional comments. First, it requested further definition of the terms, i.e., whether the first transfer would be a transfer to a transport cage and whether caging would be moving fish to a storage cage. Panel 2 should be very clear about the different stages and control issues that might arise. If fish are fed, it should fall under the existing farming regulations and a new recommendation would be only necessary when fish are not fed. It would be important to have clarity of which existing provisions should be applied, namely, whether caging, transfer, harvesting, random controls, etc should be applied without any exception or whether there would be any derogations. The European Union believed that random controls should be applied, for example, since random controls could minimise inherent risks.

Norway agreed that there would be a need to make definitions clearer and ensure that the proposal would not make loopholes.

Iceland strongly supported Norway's proposal, saying that this would be a very brave experiment that could benefit others if successful, and it did not consider that the activity was farming if no feeding was involved. Iceland stressed that Norway was very experienced with farming of salmon and cod and could use this knowledge on storage of bluefin and they must know how to control their industry. Iceland urged Panel 2 not to use the lack of clarity in rules to stop this experiment.

Japan advised Norway that there may be a need to discuss how to record the activity in the eBCD system, saying that it could be similar to farming activities or considered a simple catch from purse seine. Japan suggested amending Rec. 21-08 and also the Recommendation on eBCD. Norway agreed that this activity would have to be recorded, as is done with other activities and must also be very transparent. Norway advised that it revise the proposal to address this question in cooperation with other CPCs.

The United States agreed with the European Union comments on applicability of the existing farming rules, noting that it was not clear whether any derogation to obligations such as the use of stereoscopic cameras for transfer would be applied.

The European Union said that Panel 2 should decide whether this would require amendment of Rec. 21-08, or a new recommendation would be established with cross references to Rec. 21-08. The Chair asked Norway to consider a separate proposal that considers obligations under Rec. 21-08 as trying to incorporate all regulations for this new activity under Rec. 21-08 would be too complicated, noting that Norway could possibly refer to specific paragraphs in Rec. 21-08 being applicable to the short-term storage or, simply copy the applicable provision in Rec. 21-08 and produce a short document for this activity. It was confirmed that: (i) Norway will draft a short proposal incorporating comments made by CPCs and the Secretariat will translate and circulate it for further comments; (ii) Once comments have been received, either Norway or the Chair will further revise it based on the comments for further discussion at the annual meeting; and (iii) The deadline for comments will be established by the Chair once the proposal is circulated by the Secretariat.

Secretariat paper on sealing

The Secretariat put forward a proposal "Specifications for ICCAT Seals" which relates to seals for the regional observer programme under certain circumstances mentioned in Annex 14 of Rec. 21-08, explaining that as this is the first time a specific "ICCAT seal" is mentioned, Panel 2 would need to agree to the technical specifications for these seals and work with the consortium to source seals.

Following discussions, it was agreed that the seals should be a bright colour such as yellow or orange, with text and the ICCAT logo in black using laser printing and tamper proof seals. The Secretariat modified the proposal accordingly and the modified proposal is attached as **Appendix 8**. The European Union submitted seals that were in use by Spain for consideration by Panel 2. The European Union suggested that only the seal number and ICCAT logo would be required as seals have a unique number that is traceable.

It was agreed that the ICCAT seal would be only required for the ROP and not for national observers and the Secretariat and Consortium would source seals and the cost should be included in the overall ROP fees collected by the consortium. CPCs could produce their own seals for national observers. For CPCs that would have trouble procuring seals for national observers, the Chair offered to provide information on a Japanese company.

The European Union believed that the reference in Annex 14 to national observers may be a mistake, which was supported by Morocco. It was agreed to discuss amending Annex 14 at the annual meeting.

The United States questioned if there would be a benefit to standardise national seals also, but the Chair stated that the national authority is the entity to place and check seals so they should be familiar with their own seals and, thus, such standardization would not be required.

In light of the conclusions reached on separate use of ICCAT seals and CPC seals, Morocco indicated that in some cases of transfer, the ICCAT seals will necessarily be opened without the presence of a regional observer, referring to a specific case of intra-farm transfers and random control transfers after which target cages will receive CPC seals.

It was agreed that the Secretariat should circulate suggested technical specifications of the seal for further discussion on this point.

The Chair drew attention to a list of requests for clarification which had been submitted previously by the consortium responsible for the implementation of the ICCAT Regional observer programme for bluefin tuna. These questions had been circulated in advance to CPCs, and most were in agreement regarding the interpretation, but some discrepancies remained. These were discussed and the agreed interpretations have been included as **Appendix 9**.

7. Other matters

7.1 Weight-lengths relationships for estimating weight at caging

The ICCAT Secretariat presented the document "Updated algorithms for estimating bluefin tuna weight at catch for fish destined for farming operations" using size measurements normally taken by stereoscopic camera systems. Panel 2 noted differences in the algorithm in different areas. This document is attached as **Appendix 10**.

The Chair asked Turkey to clarify how they could estimate the weight of the fish if fishermen move from one area to another as this is permitted in Turkey's view. Turkey clarified they had not received applications for operators moving zones and they could not provide any practical response for this concern but confirmed that it would follow progress on the algorithms put by the SCRS and if catches from different zones are made, it would request farm operators to adopt separate devices to distinguish fish from different zones.

The Chair, with support from the European Union, stated that the only answer would be no mixing of fish caught from different areas and for this purpose it would be necessary to keep fish in different cages or the algorithm could not apply. Turkey agreed that fish caught in different zones in which different SCRS algorithms should apply will be kept in different cages to ensure weights estimated in the most appropriate way in line with the new algorithm suggested by the SCRS.

8. Adoption of Report and closure

The Panel agreed to adopt the report of Part 1 of its intersessional meeting by correspondence.

The Chair thanked all participants for their work and adjourned the meeting.

(Part II - BFT MSE)

(Online, 4 March 2022)

1. Opening of the Meeting

The meeting was opened by the Chair of Panel 2, Mr. Shingo Ota (Japan).

2. Appointment of Rapporteur

Mr. Mathieu Pellerin (Canada) was appointed as rapporteur.

3. Adoption of Agenda and meeting arrangements

The Panel adopted the draft Agenda without any change (**Appendix 1**). **Appendix 2** lists the delegates from the participating CPCs, and observers.

- 4. Update on BFT-MSE framework and CMPs by SCRS
- 5. Feedback and guidance on additional changes to the CMPs by PA2
- 6. Development of initial operational management objectives

These Agenda items were discussed together.

Dr John Walter (Western Atlantic Rapporteur of the SCRS's Bluefin Tuna Species Group) presented an update on BFT-MSE framework (attached as **Appendices 11 and 12**), including the candidate management procedures (CMPs) under development, the performance statistics used to evaluate CMPs in relation to the management objectives, the key tradeoffs related to these management objectives, as well as a demonstration of the management framework and path forward. The SCRS requested views from Panel 2 on several specific questions:

Q1: % TAC change (Stability) and retention of the default of no caps on the maximum TAC

The SCRS reported that caps on TAC for EBFT were explored, but that they did not provide significant benefits to CMP performance. Panel 2 agreed with the SCRS advice that testing should move forward without applying maximum TAC caps.

Consistent with the direction given to the SCRS in 2019 on the stability management objective, Panel 2 requested that the SCRS test several scenarios regarding the % change in TAC between management periods., specifically: +20%/-30%; +20%/-20%; +20%/-10% and no limits. It was noted that this was the first time testing of 10% had been requested and further recalled that the stability rule adopted for northern albacore in 2021 constrained TAC increases to 25% and decreases to 20% unless the stock was below BTHRESH. In that case, the downward TAC change restriction was removed. The United States noted the value of this type of approach to support TAC stability while also ensuring speedy action to address a stock decline that threatens the stock. The SCRS noted that the number of analyses requested would take time. The Panel acknowledged that it would be up to the developers to see what amount of testing is realistic before the next intersessional meeting of Panel 2 on bluefin tuna MSE (9-10 May 2022).

Q2: Performance statistics

Panel 2 reiterated its request to the SCRS to continue developing a statistic for fishing mortality as well as B_{LIM} . The SCRS indicated that providing B_{LIM} at the May 2022 Panel 2 BFT MSE meeting is a priority. The SCRS recommended that Panel 2 wait until it sees the proposed B_{LIM} and the performance of the CMPs relative to that level before deciding on a percentage probability for the stocks not falling below B_{LIM} .

Given the interim management objective that asked for evaluation of a 60% or greater probability of the stock being in the green zone of the Kobe plot, a CPC requested the SCRS to produce a statistic looking at this for the 30-year projection period and at the end of it. The SCRS indicated that this statistic could and would be calculated, and a graph of its equivalent by year over the 30-year projection period would be produced.

One CPC asked if the SCRS could provide results for lowest depletion 10th percentile (LD_{10}), instead of only LD_5 and LD_{15} . The SCRS indicated that they could provide and would LD_{10} results for some CMPs to show whether this statistic is informative before Panel 2 decides if it would want to see this performance statistic tested in all CMPs.

One CPC asked about the possibility of using AvgBR as a tuning target, but the SCRS advised against it at this stage. Instead, Panel 2 agreed to request the SCRS to report AvgBR values as an additional statistic shown in the results, for example as an additional column in the quilt plots.

Q3: Initial operational management objectives and management period testing

Several CPCs requested that the SCRS continue to test both 2 and 3 years management periods, as requested at the Panel 2 Meeting on Atlantic Bluefin Tuna (BFT) Management Strategy Evaluation (MSE) (12 November 2021). In order to reduce the workload of the SCRS, Panel 2 agreed that the comparison of 2 and 3 years management periods will be conducted later in the process once CMPs are narrowed (culled) after the May 2022 Panel 2 BFT MSE meeting.

One CPC asked the SCRS if it would be possible to test the effect of using different and higher values for the 2022 western BFT TAC as a starting point for CMPs, to evaluate the anchoring effect of the actual 2022 TAC and future potential TAC levels.

One CPC requested the SCRS to perform tests with a tuning target of 60% proportion of Br30 results being equal to or above 1.0 for both East and West bluefin tuna stocks. Another CPC suggested targeting a 70% probability. The SCRS recommended not tuning to a percentage right now, but to keep the tuning as it is currently and then report results for whether there was a greater than 60% probability of Br30 being above 1.0 for each CMPs. Panel 2 agreed to maintain 60% probability of being in the green quadrant for the time being as a management objective, noting that the SCRS would report back at the May 2022 Panel 2 BFT MSE meeting, as suggested above.

Although one CPC requested the SCRS to test development tuning with AvC30, the SCRS indicated that this would be impossible to conduct by the next Panel 2 BFT MSE meeting in May; Panel 2 did not endorse the request.

The SCRS raised the idea of using a phase-in approach for certain CMPs that have difficulty with respect to stability of the TAC for the first one or two management periods, which could cause CPCs to view those CMPs unfavorably. The SCRS noted that these initial drops in TAC are related to the structure of those CMPs, rather than a decline in stock level that would require such a reduction of TAC in response (as evidenced by the fact that other CMPs do not produce these early reductions in TAC yet perform very well and do not pose a risk to the stock). Testing of such an approach was not specifically requested by Panel 2 although it was recognized that developers had broad discretion in testing the performance of CMPs relative to the stability management objective.

Q4: The process of CMP selection/performance tuning and additional information required to facilitate decision points for the May 2022 Panel 2 BFT MSE meeting

The SCRS suggested a two-step process for facilitating CMP selection, which includes development tuning for CMP comparison and performance tuning of a culled list of CMPs to determine the final CMP specifications. Panel 2 agreed that the SCRS present results for all 9 existing CMPs at its next meeting in May, along with guidance to facilitate discussion and allow managers to weigh in on evaluating all CMPs. The meeting agreed that no culling is to be done before that next Panel 2 BFT MSE meeting, but that the SCRS can note poorly performing CMPs that they would recommend for culling along with the rationale for doing so.

The Panel expressed concern about the SCRS proposal to limit the number of finalist CMPs for Panel 2 consideration at its October meeting to a maximum of 3 when the results of the testing were not yet known. It was agreed that this should not be a hard and fast limit as it may constrain the number of CMPs provided to the Panel for consideration to an arbitrarily low figure. One CPC noted in particular that the current approach could result in only one CMP being recommended by the SCRS this fall. It was agreed that, given the differing perspectives and priorities CPCs may have when reviewing the CMPs, the SCRS should be more flexible with regard to the number of finalist CMPs to be recommend to Panel 2 in October and that it would be important for the Panel to have a choice.

To facilitate the communication of results to the Panel in May, one CPC requested the SCRS to present CMP results using both quilt plots and spiderweb (or radar) plots. Another CPC also requested the SCRS to provide a quality overview of the indices used in CMPs, to which SCRS confirmed that they would provide that information. The SCRS did note, however, that the indices had already been through a rigorous scientific review and the selection process was based on scientific merit.

The SCRS expressed concerns regarding the workload and their capacity to respond to the high number of requests made by Panel 2 members, considering the limited amount of time available before the next Panel 2 meeting.

Panel 2 members agreed to continue the BFT MSE development process in accordance with the current calendar of intersessional meetings for the time being, but the Chair suggested that an additional day might need to be added to the May Panel 2 meeting given the number of issues to be discussed at that meeting. There was general support for the Chair's suggestion. It was also confirmed that no CMP culling would be done by the SCRS prior to the May Panel 2 meeting.

In response to a question posed by the Chair on the need to hold additional ambassador meetings after the May Panel 2 BFT MSE Meeting, the SCRS responded that there would be value in doing so and possible dates would be explored. Panel 2 agreed that it would decide at the May Panel 2 BFT MSE Meeting if additional meetings of Panel 2 are required.

7. Other matters

No other matters were discussed.

8. Adoption of Report and closure

It was agreed that the meeting report would be adopted by correspondence. The Chair thanked all participants for their work and adjourned the meeting.

Appendix 1

Agenda

Part I (Issues related to management of BFT fisheries and farming) (1-3 March 2022)

- 1. Opening of the Meeting and meeting arrangements
- 2. Nomination of Rapporteur
- 3. Adoption of Agenda
- 4. Consideration of fishing, farming, inspection and capacity management plans for 2022 presented by CPCs
- 5. Determination of actions to be taken with respect to the plans under item 4
- 6. Consideration of issues of interpretation, and possible drafting amendments as required
- 7. Other matters
 - 7.1 Weight-lengths relationships for estimating weight at caging
- 8. Adoption of Report and closure

Part II (BFT MSE) (4 March 2022)

- 1. Opening of the Meeting and meeting arrangements
- 2. Nomination of Rapporteur
- 3. Adoption of Agenda
- 4. Update on BFT-MSE framework and CMPs by SCRS
- 5. Feedback and guidance on additional changes to the CMPs by PA2
- 6. Development of initial operational management objectives
- 7. Other matters
- 8. Adoption of Report and closure

Appendix 2

List of participants¹

CONTRACTING PARTIES

ALBANIA

Palluqi, Arian*

Responsible in charge of sector, Ministry of Agriculture and Rural Development, Fisheries Directorate, Fisheries and Aquaculture Unit, Blv. "Dëshmoret e Kombit", Nr.2, kp.1001, 1010 Tiranë, Shqipëri Tel: + 355 695 487 657; +355 4223 2796, Fax: +355 4223 2796, E-Mail: Arian.Palluqi@bujqesia.gov.al

ALGERIA

CHAHI, Ouahiba née ALI TOUDERT

Sous-Directrice de la Grande Pêche et de la pêche spécialisée, Ministère de la Pêche et des Productions Halieutiques, Route des Quatre Canons, 1600

Tel: +213 21 43 33 37; +213 7 72 34 44 21, Fax: +213 21 43 31 97, E-Mail: ouahiba.chahi@mpeche.gov.dz; ouahibachahi@gmail.com

Hentour, Abderrahmane

Sous Directeur du contrôle des activités de la pêche et d'aquaculture, Ministère de la Pêche et des Productions Halieutiques, Route des quatre canons, 16000 Tel: +213 559 139 817, Fax: +213 214 33161, E-Mail: abdou.hentour@gmail.com

Kouadri-Krim, Assia

Sous-Directrice infrastructures, industries et services liés à la pêche, Ministère de la Pêche et des Productions Halieutiques, Direction du développement de la pêche, Route des Quatre Canons, 1600 Tel: +213 558 642 692, Fax: +213 214 33197, E-Mail: assiakrim63@gmail.com; assia.kouadri@mpeche.gov.dz

CANADA

Waddell, Mark *

Director General, Fisheries and Oceans Canada, 200 Kent Street, Ottawa ON K1A0E6 Tel: +1 613 897 0162, E-Mail: mark.waddell@dfo-mpo.gc.ca

Atkinson, Troy

Nova Scotia Swordfisherman's Association, 155 Chain Lake Drive, Suite #9, Halifax, NS B3S 1B3 Tel: +1 902 499 7390, E-Mail: hiliner@ns.sympatico.ca

Drake, Kenneth

Prince Edward Island Fishermen's Associations, 43 Coffin Road, Morell P.E.I. COA1S0 Tel: +1 902 626 6776; +1 902 566 4050, E-Mail: kendrake@eastlink.ca

Duprey, Nicholas

Senior Science Advisor, Fisheries and Oceans Canada, 200-401 Burrard Street, Vancouver, BC V6C 3R2 Tel: +1 604 499 0469, E-Mail: nicholas.duprey@dfo-mpo.gc.ca

Hanke, Alexander

Research Scientist, Fisheries and Oceans Canada, 531 Brandy Cove Road, St. Andrews, NB E5B 2L9 Tel: +1 506 529 5912, E-Mail: alex.hanke@dfo-mpo.gc.ca

Kay, Lise

Policy Advisor, Fisheries and Oceans Canada, 200 Kent Street, Ottawa, ON K1A 0E6 Tel: +1 343 542 1301, E-Mail: Lise.Kay@dfo-mpo.gc.ca

Pellerin, Mathieu

Resource Manager, Fisheries and Oceans Canada, 104 Rue Dalhousie, QC G1K 7Y7 Tel: +1 418 572 9957, E-Mail: mathieu.pellerin@dfo-mpo.gc.ca

¹ Some delegate contact details have not been included following their request for data protection.

^{*} Head Delegate.

Tilley, Anna

Government of Newfoundland and Labrador Department of Fisheries, Forestry and Agriculture, 30 Strawberry Marsh Road, St. John's NL A1B 4N8 Tel: +1 709 680 4542, E-Mail: annatilley@gov.nl.ca

CHINA, (P. R.)

Sun, Haiwen *

Director, Division of Distant Water Fisheries, Bureau of Fisheries, Ministry of Agriculture and Rural Affairs, Nº 11 Nongzhanguan Nanli, Chaoyang District, 100125 Beijing Tel: +86 10 5919 2966, Fax: +86 10 5919 3056, E-Mail: bofdwf@126.com

Fang, Lianyong

Assistant Director, China Overseas Fisheries Association, Room 1216, Jingchao Massion, Nongzhanguannan Road, Cahoyang District, 100125 Beijing Tel: +86 10 65853488, Fax: +86 10 65850551, E-Mail: fanglianyong@cofa.net.cn

Feng, Ji

Shanghai Ocean University, 999 Hucheng Huan Rd, 201306 Shanghai Tel: +86 159 215 36810, E-Mail: 276828719@qq.com; f52e@qq.com

Zhu, Jiangfeng

Professor, Shanghai Ocean University, College of Marine Sciences, 999 Hucheng Huan Rd., 201306 Shanghai Tel: +86 21 619 00554; +86 156 921 65061, Fax: +86 21 61900000, E-Mail: jfzhu@shou.edu.cn

EGYPT

Abdou Mahmoud Tawfeek Hammam, Doaa

General Manager of Agreements Administration (GAFRD), General Authority for fish Resources Development, 210, area B - City, 5th District Road 90, 11311 New Cairo Tel: +201 117 507 513, Fax: +202 281 17007, E-Mail: gafrd_EG@hotmail.com; doaahammam01@gmail.com

Atteya, Mai

Production Research Specialist, New Cairo Tel: +201 003 878 312, Fax: +202 281 117 007, E-Mail: janahesham08@gmail.com

Badr, Abdelrazek Mohamed

Fisheries Specialist, 210, area B - City, 5th District Road 90, 11311 New Cairo Tel: +201 228 708 220, Fax: +202 281 117 007, E-Mail: abdelrazek.mohamed004@gmail.com

Badr, Fatma Elzahraa

Fish Production Specialist, Agreements Administration (GAFRD), 210, area B - City, 5th District Road 90, 11311 New Cairo

Tel: +201 092 348 338, Fax: +202 281 117 007, E-Mail: fatima.elzahraa.medo@gmail.com

Shawky, Doaa Hafez

International Agreements Specialist, Foreign Affairs Specialist, New Cairo Tel: +201 017 774 198, Fax: +202 281 117 007, E-Mail: doaahafezshawky@yahoo.com; gafrd_eg@hotmail.com

EUROPEAN UNION

Jessen, Anders * Deputy Director, Head of Unit - European Commission, DG Mare B 2, B-1049 Brussels, Belgium

Aláez Pons, Ester

International Relations Officer, European Commission - DG MARE - Unit B2 - RFMOs, Rue Joseph II - 99 03/057, 1049 Brussels, Belgium Tel: +32 2 296 48 14; +32 470 633 657, E-Mail: ester.alaez-pons@ec.europa.eu

Bajada, Thomas

Permanent Representation of Malta to the European Union, Rue Archimède, 25, 1000 Brussels, Belgium Tel: +322 338 2635, E-Mail: thomas.bajada.1@gov.mt

Biagi, Franco

Senior Expert Marine & Fishery Sciences, Directorate General for Maritime Affairs and Fisheries (DG-Mare) - European Commission, Unit C3: Scientific Advice and data collection, Rue Joseph II, 99, 1049 Brussels, Belgium Tel: +322 299 4104, E-Mail: franco.biagi@ec.europa.eu

Broche, Jerome

Deputy Head of unit D.4, European Commission DG MARE, Fisheries Control and Inspections, Rue Joseph II 99, B-1049 Brussels, Belgium Tel: +32 229 86128, E-Mail: jerome.broche@ec.europa.eu

Caruana, Randall

Fisheries Inspector, European Commission, Directorate-General for Maritime Affairs and Fisheries, Fisheries Control and Inspections, J99 01/053, B-1049 Brussels, Belgium Tel: +356 2292 6862; +356 790 40577, Fax: +356 2292 1299, E-Mail: Randall.CARUANA@ec.europa.eu

Costica, Florina

DG Mare, Rue Joseph II, 99, 1040 Brussels, Belgium Tel: +32 493 540 902, E-Mail: florina.costica@ec.europa.eu

Depickere, Paulien

Rue Joseph II, 79, 1000 Brussels, Belgium Tel: +32 476 832 367, E-Mail: paulien.depickere@ec.europa.eu

Howard, Séamus

European Commission, Rue Joseph II 99, 1000 Brussels, Belgium Tel: +32 229 50083; +32 488 258 038, E-Mail: Seamus.HOWARD@ec.europa.eu

Khalil, Samira

European Commission, DG Maritime Affairs and Fisheries, Unit B-1 "International Affairs, Law of the Sea and RFOs", J II - 99 3/74, Brussels, Belgium Tel: +32 2 298 03 39; +32 229 11111, E-Mail: samira.khalil@ec.europa.eu

Malczewska, Agata

European Commission DG MARE, J-99 4/073, 1000 Belgium, Belgium Tel: +32 229 6761; +32 485 853 835, E-Mail: agata.malczewska@ec.europa.eu

Miranda, Fernando

DG MARE, Joseph II St, 99, B-1000 Brussels, Belgium Tel: +322 299 3922, E-Mail: fernando.miranda@ec.europa.eu

Vázquez Álvarez, Francisco Javier

Active Senior, European Commission DG Maritime B2 Affairs and Fisheries, Rue Joseph II - 99 Room 3/77, 1049 Brussels, Belgium Tal. 22 2 205 92 64 + 22 495 152 944 F Meile francisco Javier VAZOUEZ ALVAREZI@ert es curere av

Tel: +32 2 295 83 64: +32 485 152 844, E-Mail: francisco-Javier.VAZQUEZ-ALVAREZ1@ext.ec.europa.eu

Ansell, Neil

European Fisheries Control Agency, Avenida García Barbón 4, 36201 Vigo, Spain Tel: +34 986 120 658; +34 698 122 046, E-Mail: neil.ansell@efca.europa.eu

Arrhenius, Fredrik

Ministry of Enterprise and Innovation Department for Rural Affairs Division for Fisheries, Game Management and Reindeer Husbandry, Box 11930, 10333 Stockholm, Sweden Tel: +46 736 656 143, E-Mail: fredrik.arrhenius@regeringskansliet.se

Attard, Nolan Fisheries Research Unit Department of Fisheries and Aquaculture, 3303 Marsa, Malta Tel: +356 795 69516; +356 229 26894, E-Mail: nolan.attard@gov.mt

Borosa Pecigoš, Tatjana

Ministry of Agriculture, Directorate of Fisheries, Alexandera Von Humboldta 4B, 10040 Zagreb, Hrvatska, Croatia Tel: +385 164 43190, E-Mail: tatjana.borosa@mps.hr

Boulay, Justine

Bureau du Contrôle des Pêches, Fisheries Control Unit, Direction des Pêches Maritimes et de l'Aquaculture, Directorate for Sea Fisheries and Aquaculture, Ministère de l'Environnement, de l'Energie et de la Mer, Ministère de l'Agriculture et de l'Alimentation, Tour Séquoia, 1 place Carpeaux, 75000 Paris, France Tel: +33 140 819 555, E-Mail: justine.boulay@agriculture.gouv.fr

Brull Cuevas, Mª Carmen

Panchilleta, S.L.U.; Pesqueries Elorz, S.L.U., Ctra. de la Palma, Km.7, Paraje Los Marines, 30593 Cartagena, Murcia, Spain Tel: +34 639 185 342, Fax: +34 977 456 783, E-Mail: carme@panchilleta.es

Chatziefstathiou, Michael

Ministry of Rural Development and Food, General Directorate for Fisheries - Directorate of Marine Fisheries, 17671 Athenas Kallithea, Greece

Tel: +30 210 928 7152, Fax: +30 210 928 7110, E-Mail: mchatzief@minagric.gr

Conte, Fabio

Dipartimento delle Politiche Europee e Internazionali, Ministero delle Politiche Agricole Alimentari, Forestali e Del Turismo, Direzione Generale della Pesca Marittima e dell'Acquacoltura - PEMAC III, Via XX Settembre, 20, 00187 Rome, Italy

Tel: +39 06 4665 2838, Fax: +39 06 4665 2899, E-Mail: f.conte@politicheagricole.it

Cornax Atienza, María José

European Fisheries Control Agency (EFCA), García Barbón, 4, 36201 Vigo, Pontevedra, Spain Tel: +34 674 784 385; +34 986 12 06 10, E-Mail: maria.cornax@efca.europa.eu

Crespin, Rosalie

Comité National des Pêches Maritimes et des Elevages Marins, 134 avenue Malakoff, 75116 Paris, France Tel: +33 172 711 814, E-Mail: rcrespin@comite-peches.fr

Del Cerro Martín, Gloria

Secretaría General de Pesca, C/ Velázquez, 144 2ª Planta, 28006 Madrid, Spain Tel: +34 91 347 5940, Fax: +34 91 347 6042, E-Mail: gcerro@mapa.es

Eliasen, Peter Jørgen

Senior Consultant, Ministry of Food, Agriculture and Fisheries, Sustainable Fisheries, Fisheries Policy, Slotholmsgade 12, 1216 Copenhagen, Denmark Tel: +452 261 5937, E-Mail: pejoel@mfvm.dk

García García, Beatriz

Inspectora de Pesca, Ministerio de Agricultura, Pesca y Alimentación. Secretaría General de Pesca, S.G. Control e Inspección, C/ Velázquez, 147 - 3ª planta, 28002 Madrid, Spain Tel: +34 680 574 382, E-Mail: bggarcia@mapa.es

Gatt, Mark

Ministry for Agriculture, Fisheries, Food and Animal Rights Fort San Lucjan, Triq il-Qajjenza, Department of Fisheries and Aquaculture, Malta Aquaculture Research Centre, Fort San Lucjan, MRS 3303 Marsaxlokk, Malta

Gordoa, Ana

Senior Scientist, Centro de Estudios Avanzados de Blanes (CEAB - CSIC), Acc. Cala St. Francesc, 14, 17300 Blanes, Girona, Spain

Tel: +34 972 336101; +34 666 094 459, E-Mail: gordoa@ceab.csic.es

Guerin, Benoît

1407 Chemin des Maures, 83400 St Raphaël, France Tel: +33 632 02 68 15, E-Mail: bgseaconsulting@gmail.com

Haziza, Juliette

EU-France-European and International Office / Maritime Fisheries and Aquaculture Directorate, Ministère de la Mer, Tour Sequoia, 1 Place Carpeaux, 92800 Puteaux, France Tel: +33 140 819 531, E-Mail: juliette.haziza@agriculture.gouv.fr

Johansson, Magnus

Ministry of Enterprise and Innovation, 10333 Stockholm, Sweden Tel: +46 734 65701, E-Mail: magnus.johansson@regeringskansliet.se

Kafouris, Savvas

Fisheries and Marine Research Officer, Department of Fisheries and Marine Research (DFMR); Ministry of Agriculture, Natural Resources and Environment, 101, Vithleem Street, Strovolos, 1416 Nicosia, Cyprus Tel: +357 228 07825, Fax: +357 2231 5709, E-Mail: skafouris@dfmr.moa.gov.cy; skafouris80@gmail.com

Koutsis. Kostas

Ministry of Rural Development and Food, General Directorate of Fisheries, 150, Syggroy Avenue - GR17671 Athens, 17671, Greece

Tel: +302 109 287 117, E-Mail: kkoutsis@minagric.gr

Lanza. Alfredo

Ministero delle Politiche Agricole Alimentari, Forestali e Del Turismo, Direzione Generali della Pesca Maritima e dell'acquacoltura - PEMAC VI, Via XX Settembre, 20, 00187 Rome, Italy Tel: +39 331 464 1576; +39 646 652 843, Fax: +39 646 652 899, E-Mail: a.lanza@politicheagricole.it

Larzabal, Serge

Président, Commission Thon Rouge, CNPMEM Syndicat Marins CGT, 12 quai Pascal Elissalt, 64500 Ciboure, France Tel: +33 680 211 995, Fax: +33 1 727 11 850, E-Mail: sergelarzabal@gmail.com; sergelarzabal@yahoo.fr; president@cidpmem6440.eu

Lombardo, Francesco

Ministry for Agriculture, Fisheries and Animal Rights Fort San Lucjan, Triq il-Qajjenza, Marsaxlokk, Department of Fisheries and Aquaculture, MRS3303 Marsa, Malta

Lončar, Milan

Ministry of agriculture Directorate of Fisheries Surveillance and Fisheries Control Sector Fisheries control unit - South - Regional office Split Senior fishery inspector, 21000 Split, Croatia Tel: +385 99 815 6432, Fax: +385 21 444 027, E-Mail: milan.loncar@mps.hr

Magnolo, Lorenzo Giovanni

Ministero delle Politiche Agricole Alimentari, Forestali e Del Turismo, Direzione Generale della pesca Marittima e dell'Acquacoltura, Via XX Settembre, 20, 0187 Rome, Italy Tel: +39 0 646 652 818, E-Mail: lorenzo.magnolo@politicheagricole.it

Males, Josip

Institute of Oceanography and Fisheries, Šetalište I. Meštrovića 63, 21000 Split, Croatia Tel: +385 214 08000, Fax: +385 213 58650, E-Mail: josip-males@hotmail.com; males@izor.hr

Mélard, Anaïs

Ministère de l'Agriculture et de l'Alimentation, Direction des Pêches Maritimes et de l'Aquaculture, Bureau des Affaires Européennes et Internationales, Tour Sequoia 1 Place Carpeaux, 92400 La Défense, Cedex, Paris, France Tel: +33 140 819 531, E-Mail: anais.melard@agriculture.gouv.fr

Mihanovic, Marin

Ministry of Agriculture - Directorate of Fisheries, Trg Hrvatske bratske zajednice 8, 21000 Split, Croatia Tel: +385 981 858 182; +385 214 44053, Fax: +385 16 44 3200, E-Mail: marin.mihanovic@mps.hr

Milly, David

Directeur de l'OP Pêcheurs D'Aquitaine, membre des Commissions thon rouge et thon blanc du CNPMEM, Quai Pascal Elissalt BP 328, 64500 Ciboure, France Tel: +3305 5947 1939; +33 0617 29 90 56, Fax: +33 05 59478113, E-Mail: david.milly@pecheursdaquitaine.eu

Monteiro de Barros, Vanessa

DGRM, Avenida de Brasilia, 1449-030 Lisbon, Portugal Tel: +351 914 692 038, E-Mail: vbarros@dgrm.mm.gov.pt

Moura, Nuno

DGRM, Avenida Brasilia, 1449-030 Lisbon, Portugal Tel: +351 213 025 148, E-Mail: nunomoura@dgrm.mm.gov.pt

Oikonomou, Maria

Ministry of Rural Development & Food, Directorate General for Fisheries, 150, Syngrou A. 176 71 Kallithea, 176 71 Athens. Greece

Tel: +302 109 287 186, E-Mail: moikonom@minagric.gr

Petrina Abreu, Ivana

Ministry of Agriculture - Directorate of Fishery, Ulica Grada Vukovara 78, 10000 Zagreb, Croatia Tel: +385 164 43171; +385 99 2270 967, Fax: +385 164 43200, E-Mail: ipetrina@mps.hr

Rodríguez-Marín, Enrique

Ministerio de Ciencia e Innovación. Centro Nacional Instituto Español de Oceanografía (CNIEO) del Consejo Superior de Investigaciones Científicas (CSIC)., C.O. de Santander, Promontorio de San Martín s/n, 39004 Santander, Cantabria, Spain

Tel: +34 942 291 716, Fax: +34 942 27 50 72, E-Mail: enrique.rmarin@ieo.es

Rouyer, Tristan

Ifremer - Dept Recherche Halieutique, B.P. 171 - Bd. Jean Monnet, 34200 Sète, Languedoc Rousillon, France Tel: +33 782 995 237, E-Mail: tristan.rouyer@ifremer.fr

Rueda Ramírez, Lucía

Ministerio de Ciencia, Innovación y Universidades, Instituto Español de Oceanografía Málaga, Puerto pesquero s/n, 29640 Fuengirola Málaga, Spain Tel: +34 952 197 124, E-Mail: lucia.rueda@ieo.es

Sarricolea Balufo, Lucía

Secretaría General de Pesca, Ministerio de Agricultura, Pesca y Alimentación, Calle Velázquez, número 144, 28006 Madrid, Spain

Tel: +34 913 476 170; +34 618 330 518, E-Mail: lsarricolea@mapa.es

Šebalj, Valentina

Ministry of Agriculture, Ivana Mažuranića 30, 23000 Zadar, Croatia Tel: +385 23 309 820, E-Mail: valentina.sebalj@mps.hr

Seguna, Marvin

Chief Fisheries Protection Officer, Ministry for Agriculture, Food and Animal Rights Fort San Lucjan, Triq il-Qajjenza, Department of Fisheries and Aquaculture, Ghammieri Ingiered Road, MRS 3303 Marsa, Malta Tel: +356 229 26918, E-Mail: marvin.seguna@gov.mt

Teixeira, Isabel

Chefe de Divisão de Recursos Externos da Direção-Geral de Recursos Naturais, Segurança e Serviços Marítimos, DGRM, Avenida Brasilia, 1449-030 Lisbon, Portugal Tel: +351 919 499 229, E-Mail: iteixeira@dgrm.mm.gov.pt

Wendling, Bertrand

SaThoAn - Cap St. Louis 3B, 29 Promenade JB Marty, 34200 Sête, France Tel: +33 603 328 977, Fax: +33 4 6746 0513, E-Mail: bertrand@sathoan.fr

White, Maeve

Seafisheries Policy and Management Division, Department of Agriculture, Food and the Marine, National Seafood Centre, Clogheen, Clonakility, P85 TX47 Co Cork, Ireland Tel: +35 323 885 9490, E-Mail: maeve.white@agriculture.gov.ie

HONDURAS

Cardona Valle, Fidelia Nathaly Colonia Lomo Linda Norte, Avenida FAO, edificio SENASA, 11101 Tegucigalpa Francisco Morazán Tel: +504 877 88713, E-Mail: investigacion.dgpa@gmail.com

ICELAND

Helgason, Kristján Freyr Ministry of Food, Agriculture and Fisheries, Department of Fisheries, Skulagata 4, 101 Reykjavik Tel: +354 545 9700, E-Mail: kristjan.freyr.helgason@mar.is

JAPAN

Ota, Shingo *

Japan's Commissioner to ICCAT, Advisor to the Minister of Agriculture, Forestry and Fisheries, 1-2-1 Kasumigaseki, Chiyoda-Ku, Tokyo 100-8907 Tel: +81 3 3502 8460, Fax: +81 3 3504 2649, E-Mail: shingo_ota810@maff.go.jp

Daito, Jun

Manager, Japan Tuna Fisheries Co-operative Association, 31-1, Eitai 2-Chome, Koto-ku, Tokyo 135-0034 Tel: +81 356 462 382, Fax: +81 356 462 652, E-Mail: daito@japantuna.or.jp

Hosokawa. Natsuki

Technical Official, International Affairs Division, Resources Management Department, Fisheries Agency of Japan, 1-2-1 Kasumigaseki, Chiyoda-Ku, Tokyo 100-8907 Tel: +81 3 350 28460, Fax: +81 3 5646 2649, E-Mail: natsuki_hosokawa730@maff.go.jp

Ito, Kohei

Assistant Director, International Affairs Division, Resources Management Department, Fisheries Agency of Japan, 1-2-1 Kasumigaseki, Chiyoda-Ku, Tokyo 100-8907 Tel: +81-3-3502-8204, Fax: +81 3 3504 2649, E-Mail: kohei ito060@maff.go.jp

Koike, Kumi

Interpreter, Japan Tuna Fisheries Co-operative Association, P.O. Box 1025, Tokyo 135-0034 Tel: +81 356 462 382, Fax: +81 356 462 652, E-Mail: kumi.koike@bigpond.com

Miura. Nozomu

Assistant Director, International Division, Japan Tuna Fisheries Co-operative Association, 2-31-1 Eitai Koto-ku, Tokyo 135-0034

Tel: +81 3 5646 2382, Fax: +81 3 5646 2652, E-Mail: miura@japantuna.or.jp; gyojyo@japantuna.or.jp

Morita, Hiroyuki

Assistant Director, Responsible for the JCAP-2 Programme, International Affairs Division, Resources Management Department, Fisheries Agency of Japan, 1-2-1 Kasumigaseki, Chiyoda-Ku, Tokyo 100-8907 Tel: +81 3 3502 8460, Fax: +81 3 3504 2649, E-Mail: hiroyuki_morita970@maff.go.jp

Nakatsuka, Shuya

Deputy Director, Highly Migratory Resources Division, Fisheries Resources Institute, Japan Fisheries Research and Education Agency, 2-12-4, Fukuura, Kanazawa Kanagawa, 236-8648 Tel: +81 45 788 7950, E-Mail: snakatsuka@affrc.go.jp

Narisawa, Yukito

Director, Tuna Fisheries Office, International Affairs Division, Fisheries Agency of Japan, 1-2-1 Kasumigaseki, Tokyo Chiyoda-ku 100-8907

Tel: +81 3 3502 8460, Fax: +81 3 3504 2649, E-Mail: yukito_narisawa920@maff.go.jp

Suzuki, Ziro

Visiting Scientist, Pacific Bluefin Tuna Resources Group, National Research Institute of Far Seas Fisheries, Japan Fisheries Research and Education Agency, 2-14-10 Otsubo, Shizuoka Shimizu 424-0847 Tel: +81 54 349 1077, E-Mail: sszuzukizziro@gmail.com

Uozumi, Yuji

Adviser, Japan Tuna Fisheries Co-operation Association, Japan Fisheries Research and Education Agency, Tokyo Koutou ku Eitai 135-0034

Yoshida, Hiroyuki

Deputy Director, Japan Tuna Fisheries Co-operative Association, 2-31-1 Eitai Koto-Ku, Tokyo Tel: +81 3 5646 2382, Fax: +81 5646 2652, E-Mail: yoshida@japantuna.or.jp

KOREA REP.

Shim, Soobin *

Deputy Director, International Cooperation Division, Ministry of Oceans and Fisheries, Government Complex Bldg.5, Dasom 2-ro, 30110 Sejong

Tel: +82 10 9356 1682; +82 44 200 5333, Fax: +82 44 200 5349, E-Mail: sbin8shim@korea.kr

Baek, Sangiin

Korea Overseas Fisheries Association, 6th fl. Samho Center Bldg. "A" 83, Nonhyeon-ro, 06775 Seoul Seocho-gu Tel: +82 258 91614, Fax: +82 258 91630, E-Mail: sjbaek@kosfa.org

Choo, Seung-Hyun

Sajo Industries Co., LTD, 107-39, Tongil-Ro, Seodaemun-Gu, Seoul, Korea, 03740 Tel: +82 1 041 417 092, Fax: +82 2 365 6079, E-Mail: shc1980@sajo.co.kr

Kim, Taeho

Korea Overseas Fisheries Association, 6th Fl. Samho Center Bldg. "A" 83, Nohnyeon-ro, Seocho-gu, 06775 Seoul Tel: +82 2 589 1615, Fax: +82 2 589 1630, E-Mail: taehokim@kosfa.org

Yang, Jae-geol

Policy Analyst, Korea Overseas Fisheries Cooperation Center, 6th FL, S Building, 253, Hannuri-daero, 30127 Sejong Tel: +82 44 868 7364, Fax: +82 44 868 7840, E-Mail: jg718@kofci.org

LIBYA

F. Gafri, Hasan *

Director - Libyan Commissioner to ICCAT, Ministry of Agriculture, Livestock and Fisheries, Department of Marine Wealth, Aldahra Street, P.O. Box 80876, Tajura Tripoli

Tel: +218 916 274 377, E-Mail: gafrihasan@gmail.com; abdusalam.zbida@gmail.com

El Rabeie, Mohamed Noor Hilal M.

General Authority for Marine Wealth, Aldahra Street, Tripoli

Tel: +218 913 462 440, E-Mail: Elrabeie.mohamed@gmail.com

Showehdi, Mohamed Lamin

Researcher and Lecturer in Fish Diseases and Management (Fish Parasitology), Tripoli Althahra Tel: +218 924 150 795, E-Mail: mohamedelshwhdy@hotmail.com; M.showehdi@uot.edu.ly

MOROCCO

Aichane, Bouchta *

Directeur des Pêches Maritimes, Département de la Pêche Maritime, Nouveau Quartier Administratif; BP 476, Haut Agdal Rabat

Tel: +212 537 688 244-46, Fax: +212 5 37 68 8245, E-Mail: aichane@mpm.gov.ma

Abid, Noureddine

Chercheur et ingénieur halieute au Centre Régional de recherche Halieutique de Tanger, Responsable du programme de suivi et d'étude des ressources des grands pélagiques, Centre régional de l'INRH à Tanger/M'dig, B.P. 5268, 90000 Drabed, Tanger

Tel: +212 53932 5134; +212 663 708 819, Fax: +212 53932 5139, E-Mail: noureddine.abid65@gmail.com

Ben Bari, Mohamed

Directeur du Contrôle des Activités de la Pêche Maritime (DCAPM), Ministère de l'agriculture, de la pêche maritime, du développement rural et des eaux et forêts, Département de la Pêche Maritime, Nouveau Quartier Administratif; BP 476, 10090 Haut Agdal Rabat

Tel: +212 537 688 196, Fax: +212 537 688 382, E-Mail: benbari@mpm.gov.ma

Benmoussa, Mohamed Karim

Vice Président de l'Association Marocaine des Madragues, Maromadraba/Maromar, Concessionnaire de madragues, Représentant du groupement BENMOUSSA, Sté Maromadraba Nouveau port de larache, BP 573, 92000 Larache Tel: +212 661 136 888, Fax: +212 539 501 01813, E-Mail: mkbenmoussa@gmail.com

Bensbai, Jilali

Chercheur, Institut National de Recherche Halieutique à Casablanca - INRH/Laboratoires Centraux, Ain Diab près du Club équestre Oulad Jmel, Rue Sidi Abderrhman / Ain Diab, 20100 Casablanca Tel: +212 661 59 8386, Fax: +212 522 397 388, E-Mail: bensbaijilali@gmail.com

Bouja, Rachid

Représentant de la société ORSEAFISH E-Mail: rbouja@gmail.com

Fakri, Mohamed

Cadre à la Direction du Contrôle des Activités de la Pêche Maritime (DCAPM), Ministère de l'Agriculture, de la Pêche Maritime, du développement rural et des eaux et Forêts, Département de la Pêche Maritime, Nouveau Quartier Administratif, BP 476 Agdal, Rabat

Tel: +212 537 688 518, Fax: +212 537 688 382, E-Mail: mohamed.fakri@mpm.gov.ma

Fatih, Rania

Direction des Pêches Maritimes au Département de la Pêche Maritime, 11000 Rabat Tel: +212 659 366 729, E-Mail: r.fatih@mpm.gov.ma

Haoujar, Bouchra

Cadre à la Division de Durabilité et d'Aménagement des Ressources Halieutiques, Département de la Pêche Maritime, Nouveau Quartier Administratif, BP 476, 10150 Haut Agdal, Rabat Tel: +212 253 768 8121, Fax: +212 537 688 089, E-Mail: haoujar@mpm.gov.ma

Hassouni. Fatima Zohra

Chef de la Division de Durabilité et d'Aménagement des Ressources Halieutiques, Département de la Pêche Maritime, Nouveau Quartier Administratif, Haut Agdal, B.P.: 476 Rabat Tel: +212 537 688 122/21, Fax: +212 537 688 089, E-Mail: hassouni@mpm.gov.ma

Hmani, Mounir

Secrétaire Général de l'Association Marocaine de la pêche aux madragues (AMPM), Société Al Madraba del Sur SARL, 66 Av. Mohamed V, 94000 Tanger Tel: +212 539 932 550, Fax: +212 539 91 2555, E-Mail: almadrabadelsur@hotmail.com

Hmidane, Abdellatif

Chef de Service à la Direction de Contrôle des Activités de la Pêche Maritime, Ministère de l'Agriculture, de la Pêche Maritime, du Développement Rural et des Eaux et Forêts / Département de la Pêche Maritime, Nouveau Quartier Administratif, 10100 Haut Agdal Rabat

Tel: +212 537 688 195, Fax: +212 537 688 382, E-Mail: hmidane@mpm.gov.ma

Jellal, Mohammed

Chef de la Division du Matériel et des Equipements à la DAGJ (Comité d'organisation et de suivi) E-Mail: mjellal@mpm.gov.ma

Oukacha, Hassan

Associé dans la Société Maroco Turc Tuna Fischeries S.A., Agadir Port Agadir Tel: +212 661 202216, E-Mail: mttfmaroc@gmail.com; manuload@iam.net.ma

Rouchdi, Mohammed

Représentant du groupement YLARAHOLDING, Nouvelle Zone Portuaire Larache BP 138, Larache Tel: +212 537 754 927, Fax: +212 537 754 927, E-Mail: rouchdi@ylaraholding.com

Sabbane, Kamal

Cadre à la Direction de Contrôle des Activités de la Pêche Maritime, Ministère de l'Agriculture de la Pêche Maritime, du Développement Rural et des Eaux et Forêts, Département de la Pêche Maritime, Quartier Administratif BP 476, 10090 Agdal, Rabat

Tel: +212 537 688 196, Fax: +212 537 688 382, E-Mail: sabbane@mpm.gov.ma

Slimani, Majid

Représentant de la société MAROFARM Tel: +212 661 428 517, E-Mail: ms@marofarm.com

NORWAY

Sørdahl, Elisabeth * Ministry of Trade, Industry and Fisheries, Department for Fisheries and Aquaculture, Kongensgate 8, Postboks 8090 Dep., 0032 Oslo Tel: +47 22 44 65 45, E-Mail: elisabeth.sordahl@nfd.dep.no

Brix, Maja Kirkegaard Rodriguez

Directorate of Fisheries, Strandgaten 229, Postboks 185 Sentrum, 5804 Bergen Tel: +47 416 91 457, E-Mail: mabri@fiskeridir.no; Maja-Kirkegaard.Brix@fiskeridir.no

Mjorlund, Rune

Directorate of Fisheries, Strandgaten 229, 5004 Bergen Tel: +47 952 59 448, E-Mail: rune.mjorlund@fiskeridir.no

Nottestad. Leif

Principal Scientist, Institute of Marine Research, Research Group on Pelagic Fish, P.O. Box 1870 Nordnesgaten, 33, 5817 Bergen, Hordaland County Tel: +47 5 99 22 70 25, Fax: +47 55 23 86 87, E-Mail: leif.nottestad@hi.no

Pettersen, Hermann

Strandgaten 229, 5004 Bergen, Vestlandet Tel: +47 981 13353, E-Mail: hermann.pettersen@fiskeridir.no

Selbekk, Kari Kongens gate 8, 0153 Oslo Tel: +47 911 95712, E-Mail: Kari.selbekk@nfd.dep.no

TUNISIA

M'Rabet. Ridha *

Directeur Général de la Pêche et de l'Aquaculture - DGPA, Ministère de l'Agriculture, des Ressources Hydrauliques et de la Pêche, 30 Rue Alain Savary, 1002 Tunis

Tel: +216 71 892 253, Fax: +216 71 799 401, E-Mail: ridha.mrabet@iresa.agrinet.tn; bft@iresa.agrinet.tn

Meiri. Hamadi

Directeur adjoint, Conservation des ressources halieutiques, Ministère de l'agriculture et des ressources hydrauliques et de la pêche, Direction Générale de la Pêche et de l'Aquaculture, 30, Rue Alain Savary - Le Belvédère, 1002 Tunis Tel: +216 24 012 780, Fax: +216 71 799 401, E-Mail: hamadi.mejri1@gmail.com

Sohlobji, Donia

Directrice de la Préservation de Ressources Halieutiques. Direction Générale de la Pêche et de l'Aquaculture. Ministère de l'Agriculture des Ressources Hydrauliques et de la Pêche, 32 Rue Alain Savary, 2036 Le Belvédère Tel: +216 534 31307; +216 71 890 784, Fax: +216 71 799 401, E-Mail: doniasohlobji1@gmail.com; bft@iresa.agrinet.tn

Zarrad, Rafik

Chercheur, Institut National des Sciences et Technologies de la Mer (INSTM), BP 138 Ezzahra, Mahdia 5199 Tel: +216 73 688 604; +216 972 92111, Fax: +216 73 688 602, E-Mail: rafik.zarrad@gmail.com

TURKEY

Elekon, Hasan Alper

Senior Fisheries Officer, General Directorate of Fisheries and Aquaculture (Balıkcılık ve Su Ürünleri Genel Müdürlüğü), Ministry of Food, Agriculture and Livestock (MoFAL), T.C. Tarım ve Orman Bakanlığı, Üniversiteler Mah. Dumlupınar Bulvari, No: 161 / 1-0, 06800 Lodumlu, Ankara

Tel: +90 312 258 30 76, Fax: +90 312 258 30 75, E-Mail: hasanalper.elekon@tarimorman.gov.tr; hasanalper@gmail.com

Günes. Erdinc

Head of Department, General Directorate of Fisheries and Aquaculture, Ministry of Food, Agriculture and Liveslock, Gida Tarım ve Hayvancılık Bakanlığı, Balıkçılık ve Su Ürünleri Genel Müdürlüğü Eskişehir yolu 9. km, 06100 Lodumlu, Ankara E-Mail: erdinc.gunes@tarimorman.gov.tr; erdincgunes67@gmail.com

Topcu, Burcu Bilgin

EU Expert, Ministry of Agriculture and Forestry, General Directorate of Fisheries and Aquaculture, Balıkçılık ve Su . Ürünleri Genel Müdürlüğü Adres : T.C. Tarım ve Orman Bakanlığı, Üniversiteler Mah. Dumlupınar Bulvarı, No: 161 / 1 0,06800 Lodumlu/Ankara

Tel: +90 532 207 0632; +90 312 258 3077, Fax: +90 312 258 30 39, E-Mail: burcu.bilgin@tarimorman.gov.tr; bilginburcu@gmail.com

UNITED KINGDOM OF GREAT BRITAIN AND NORTHERN IRELAND

Christopher, Abbi E

Asst Fisheries Officer, Department of Agriculture and Fisheries, Government of the Virgin Islands, Fisheries Management Division, Paraquita Bay, Tortola, VG1120, Virgin Islands Tel: +284 468 6146, E-Mail: AeChristopher@gov.vg

De Oliveira, José

The Centre for Environment, Fisheries and Aquaculture Science, CEFAS, Pakefield Road, Lowestoft - Suffolk, IP19 8JX Tel: +44 150 252 7727, E-Mail: jose.deoliveira@cefas.co.uk

Fitzsimons, Seamus

DAERA(NI), Rathkeltair House, Market Street, Downpatrick BT30 6LZ Tel: +44 284 461 8113, E-Mail: Seamus.Fitzsimons@daera-ni.gov.uk

Owen, Marc

Team Lead, International Fisheries, Department for Environment, Food and Rural Affairs, Defra, First Floor, Seacole Wing, 2 Marsham Street, London SW1P 4DF

Tel: +44 755 732 5524, E-Mail: marc.owen@defra.gov.uk

Sampson, Harry

Senior International Fisheries Policy Officer, Department for Environment, Food and Rural Affairs (Defra), Marine & Fisheries Directorate, Nobel House 17 Smith Square, London SW1P 3JR Tel: +44 208 026 4403; +44 755 742 8543, E-Mail: harry.sampson@defra.gov.uk; trfmo@defra.gov.uk

UNITED STATES

Kryc, Kelly * Deputy Assistant Secretary for International Fisheries, National Oceanic and Atmospheric Administration (NOAA), 1401 Constitution Ave, Washington, DC 20230 Tel: +1 202 961 8932; +1 202 993 3494, E-Mail: kelly.kryc@noaa.gov

Blankenbeker, Kimberly

Foreign Affairs Specialist, Office of International Affairs and Seafood Inspection (F/IASI), NOAA, National Marine Fisheries Service, 1315 East-West Highway, Silver Spring Maryland 20910 Tel: +1 301 427 8357, Fax: +1 301 713 1081, E-Mail: kimberly.blankenbeker@noaa.gov

Blankinship, David Randle

Chief, Atlantic Highly Migratory Species Management Division, NOAA - National Marine Fisheries Service, 263 13th Ave South, Saint Petersburg, Florida 33701 Tel: +1 727 824 5313, Fax: +1 727 824 5398, E-Mail: randy.blankinship@noaa.gov

Bogan, Raymond D.

Alternate U.S. Recreational Commissioner, Sinn, Fitzsimmons, Cantoli, Bogan, West and Steuerman, 501 Trenton Avenue, P.O. Box 1347, Point Pleasant Beach, Sea Girt New Jersey 08742 Tel: +1 732 892 1000; +1 732 233 6442, Fax: +1 732 892 1075, E-Mail: rbogan@lawyernjshore.com

Brown, Craig A.

Chief, Highly Migratory Species Branch, Sustainable Fisheries Division, Southeast Fisheries Science Center, NOAA, National Marine Fisheries Service, 75 Virginia Beach Drive, Miami, Florida 33149 Tel: +1 305 586 6589, E-Mail: craig.brown@noaa.gov

Delaney, Glenn Roger

Alternate U.S. Commercial Commissioner, 601 Pennsylvania Avenue NW Suite 900 South Building, Washington, D.C. 20004

Tel: +1 202 434 8220, Fax: +1 202 639 8817, E-Mail: grdelaney@aol.com

Golet, Walter

School of Marine Sciences, The University of Maine/Gulf of Maine Research Institute, 350 Commercial Street, Portland, Maine 04101-4618

Tel: +1 207 228 1671, E-Mail: walter.golet@maine.edu

Keller, Bryan

Foreign Affairs Specialist, Office of International Affairs and Seafood Inspection (F/IASI), NOAA, National Marine Fisheries Service, 1315 East-West Highway, Silver Spring, Maryland 20910 Tel: +1 202 897 9208, E-Mail: bryan.keller@noaa.gov

Lauretta, Matthew

Fisheries Biologist, NOAA Fisheries Southeast Fisheries Center, 75 Virginia Beach Drive, Miami, Florida 33149 Tel: +1 305 361 4481, E-Mail: matthew.lauretta@noaa.gov

Loughran, Tyler

NOAA, Herbert C. Hoover Building 1401 Constitution Avenue NW, Washington 20230 Tel: +1 206 920 4847, E-Mail: tyler.loughran@noaa.gov

McLaughlin, Sarah

Fishery Management Specialist, NOAA - National Marine Fisheries Service, Highly Migratory Species Management Division, 55 Great Republic Drive, Gloucester, Massachusetts 01930 Tel: +978 281 9260, Fax: +978 281 9340, E-Mail: sarah.mclaughlin@noaa.gov

Miller, Shana

The Ocean Foundation, 1320 19th St., NW, 5th Floor, Washington, DC 20036 Tel: +1 631 671 1530, E-Mail: smiller@oceanfdn.org

O'Malley, Rachel

Foreign Affairs Specialist, Office of International Affairs and Seafood Inspection (F/IASI), NOAA, National Marine Fisheries Service, 1315 East-West Highway, Silver Spring, Maryland 20910 Tel: +1 301 427 8373, Fax: +1 301 713 2313, E-Mail: rachel.o'malley@noaa.gov

Peterson, Cassidy

NOAA Fisheries, 101 Pivers Island Rd, Miami, FL 28516 Tel: +1 910 708 2686, E-Mail: cassidy.peterson@noaa.gov

Schalit, David

President, American Bluefin Tuna Association, P.O. Box 854, Norwell, Massachusetts 02061 Tel: +1 917 573 7922, E-Mail: dschalit@gmail.com **Sissenwine**, Michael P. Marine Policy Center, Woods Hole Oceanographic Institution, 39 Mill Pond Way, East Falmouth Massachusetts 02536 Tel: +1 508 566 3144, E-Mail: m.sissenwine@gmail.com

Walline, Megan J.

Attorney-Advisor, NOAA Office of General Counsel, Fisheries & Protected Resources Division, U.S. Department of Commerce, 1315 East-West Highway SSMC-III, Silver Spring Maryland 20910 Tel: +301 713 9695, Fax: +1 301 713 0658, E-Mail: megan.walline@noaa.gov

Walter, John

Research Fishery Biologist, NOAA Fisheries, Southeast Fisheries Center, Sustainable Fisheries Division, 75 Virginia Beach Drive, Miami, Florida 33149 Tel: +305 365 4114; +1 804 815 0881, Fax: +1 305 361 4562, E-Mail: john.f.walter@noaa.gov

Weiner, Christopher

PO Box 1146, Wells, Maine 04090 Tel: +1 978 886 0204, E-Mail: chrisweiner14@gmail.com

OBSERVERS FROM NON-GOVERNMENTAL ORGANIZATIONS

ASOCIACION NACIONAL DE ACUICULTURA DE ATÚN ROJO - ANATUN

Martínez Cañabate, David Ángel

Anatun, C/ Uruguay, parcela 8-27 Polígono Industrial Oeste Alcantarilla, 30169 Alcantarilla, Cartagena, Murcia, Spain Tel: +34 696 440 361; +34 968 845 265, Fax: +34 968 165 324, E-Mail: es.anatun@gmail.com

FEDERATION OF MALTESE AQUACULTURE PRODUCERS - FMAP

Caruana, Saviour

Federation of Maltese Aquaculture Producers, Tarxien Road, GXQ2901 Ghaxaq, Malta Tel: +356 2180 9460, Fax: +356 2180 9462, E-Mail: saviour@fishandfish.com.mt

Gouder, Charlon

Head Executive, Federation of Maltese Aquaculture Producers (FMAP), Grand Central Offices, 157 Archbishop Street, VLT 1440 Valletta, Malta Tel: +356 794 48106, E-Mail: cg@aquacultureresources.com; rd@aquacultureresources.com; info@aquacultureresources.com; goudercharlon@gmail.com

PEW CHARITABLE TRUSTS - PEW

Evangelides, Nikolas 5 Underwood Street, London N1 7LY, United Kingdom Tel: +44 793 964 2615, E-Mail: nevangelides@pewtrusts.org

Galland, Grantly

Officer, Pew Charitable Trusts, 901 E Street, NW, Washington, DC 20004, United States Tel: +1 202 540 6953; +1 202 494 7741, Fax: +1 202 552 2299, E-Mail: ggalland@pewtrusts.org

Wilson, Ashley

Pew Charitable Trusts, The Grove, 248A Marylebone Road, London NW1 6JZ, United Kingdom Tel: +44 794 016 1154, E-Mail: awilson@pewtrusts.org

THE OCEAN FOUNDATION

Aalto, Emilius

The Ocean Foundation, 120 Ocean View Blvd, CA Pacific Grove 93950, United States Tel: +1 203 809 6376, E-Mail: aalto@cs.stanford.edu

Pipernos, Sara

The Ocean Foundation, 1320 19th St. NW, Washington DC 20036, United States Tel: +1 860 992 6194, E-Mail: spipernos@oceanfdn.org; sarapipernos@gmail.com

WORLDWIDE FUND FOR NATURE - WWF

Buzzi, Alessandro WWF Mediterranean, Via Po, 25/c, 00198 Rome, Italy Tel: +39 346 235 7481, Fax: +39 068 413 866, E-Mail: abuzzi@wwfmedpo.org

SCRS CHAIRMAN

Melvin, Gary

SCRS Chairman, St. Andrews Biological Station - Fisheries and Oceans Canada, Department of Fisheries and Oceans, 285 Water Street, St. Andrews, New Brunswick E5B 1B8, Canada Tel: +1 506 652 95783; +1 506 651 6020, E-Mail: gary.d.melvin@gmail.com; gary.melvin@dfo-mpo.gc.ca

SCRS VICE-CHAIRMAN

Arrizabalaga, Haritz

Principal Investigator, SCRS Vice-Chairman, AZTI Marine Research Basque Research and Technology Alliance (BRTA), Herrera Kaia Portualde z/g, 20110 Pasaia, Gipuzkoa, Spain Tel: +34 94 657 40 00; +34 667 174 477, Fax: +34 94 300 48 01, E-Mail: harri@azti.es

EXTERNAL EXPERT

Butterworth, Douglas S. Emeritus Professor, Department of Mathematics and Applied Mathematics, University of Cape Town, Rondebosch, 7701 Cape Town, South Africa Tel: +27 21 650 2343, E-Mail: doug.butterworth@uct.ac.za

ICCAT GUEST

Franklin, Thomas MRAG, Manuel Broseta 44-4-A, 46780 Oliva, Valencia, Spain Tel: +34 665 049 865, E-Mail: t.franklin@mrag.co.uk

Huillier, Jean-Tristan France E-Mail: jt.huillier@cofrepeche.fr

ICCAT Secretariat C/ Corazón de María 8 – 6th floor, 28002 Madrid – Spain Tel: +34 91 416 56 00; Fax: +34 91 415 26 12; E-mail: info@iccat.int

Manel, Camille Jean Pierre Neves dos Santos, Miguel Ortiz, Mauricio Palma, Carlos Kimoto, Ai Taylor, Nathan Mayor, Carlos Cheatle, Jenny Idrissi, M'Hamed Parrilla Moruno, Alberto Thais Alemany, Francisco **Campoy**, Rebecca De Andrés, Marisa Donovan. Karen García-Orad. María losé Peyre, Christine Pinet, Dorothée Martínez Herranz, Javier Pagá, Alfonso Peña, Esther Samedy, Valérie Tensek, Stasa Vieito, Aldana

ICCAT INTERPRETERS

Faillace, Linda Hof, Michelle Renée Liberas, Christine Linaae, Cristina Meunier, Isabelle Sánchez del Villar, Lucía

Appendix 3

To CPC	From	Question/Comment	Answer
All CPCs (General Comment)	Japan	Quota set aside for by-catch (% and/or quantity in ton) should be specified in the capacity management table and taken into account in the calculation of under/overcapacity.	 TURKEY: Quota set aside for by-catch (i.e., 35 t and 1.5% of national quota) has been specified in the capacity management table and taken into account in the calculation of under/overcapacity. MAROCCO: Morocco has indicated the reserved quota for bycatch in %.
			TUNISIA: See revised capacity table.
General for farming CPCs	Japan	Please provide definitions or interpretation of "wild input" and "capacity". Please also explain why farming CPCs consider their farming capacity is commensurate with the estimated amount of input. Are there any criteria? (para 22 of Rec. 21-08)	ALBANIA: "Wild input" is the amount of fish to be caged or stocked in farm and "capacity" is the approximate average of the amount of fish to be harvested at that farm. Too many factors influence the farming
			capacity. It happens that for the same "wild input", the different farms result to have different "capacity" during harvest, but always in the range foreseen by SCRS.
			TURKEY: For the purposes of the annual farming management plan presented by Turkey as PA2-15/i2022 (revised version), figures given under the "Capacity" column show the individual established farming capacities of bluefin tuna farms in Turkey. The sum of these individual capacity
			figures, i.e., 6,840 t, has been interpreted as the "total farming capacity" referred to in paragraph 22 of Rec. 21-08. On the other hand, figures under "input

Questions and comments on Fishing, Farming, Inspection and Capacity Management Plans

То СРС	From	Question/Comment	Answer
			capacity" (or "wild input") column of the table are the estimated annual maximum inputs of wild caught bluefin tuna into each individual farms for 2022. The sum of these figures, i.e. 2,792 metric tons, is considered as the "total input capacity" referred to in paragraph 22 of Rec. 21-08. Figures under "input capacity" column have been updated in the revised farming management plan based on new estimations for potential increases in live bluefin imports in 2022 compared to the previous year. The estimated total input capacity plus total amount of bluefin tuna available for farming provided in the plan has not exceeded the total farming capacity in Turkey.
			 MOROCCO: Wild input: is the estimated quantity that will be farmed. Capacity: is the maximum quantity of wild bluefin tuna (t) that a farm is authorised to cage during the fishing season. TUNISIA: The total wild input corresponds to the quantity that will be caged in the fattening facilities. The fattening capacity corresponds to the total harvested amount (live weight).

То СРС	From	Question/Comment	Answer
			In the absence of scientific criteria, Tunisia has used as the basis the statistical data recorded on our farms.
General for farming CPCs	Japan	If CPCs plan to apply derogation of ROP at harvest in accordance with para 102 of Rec. 21-08, please specify this in the plan.	ALBANIA: Albania does not plan to apply derogation of ROP at harvest due to the total farming capacity, more than 50 tons per farm per year.
			TURKEY: Turkey plans to apply derogation of ROP at harvest in accordance with para 102 of Rec. 21-08 and the following paragraph has been incorporated in the revised plan;
			"As a derogation to the provisions of para 101, harvesting from farms up to 1000 kg per day and up to a maximum of 50 tons per farm per year to supply the fresh bluefin tuna market may be authorized by the Ministry without an ICCAT regional observer coverage. In such cases, ministerial inspector(s) shall be present in the related farming facility for 100% of such harvests, control the entire operation and validate the harvested quantities in
			the eBCD system." MOROCCO: Morocco does not foresee applying a derogation of ROP at harvest. TUNISIA: See revised fishing plan.

Question/Comment To CPC From Answer General for farming In accordance with para 206 of Rec. 21-08, when carry-over is completed, ALBANIA: Albania does not expect carry-Japan annual carry-over declaration should be completed and circulated as an over from 2021 season to 2022 season. CPCs annex to the revised farming management plan. It would be helpful if farming CPCs would indicate whether carry-over from 2021 season to TURKEY: Carry-over transfers of non-2022 season is expected. harvested bluefin tuna from 2021 season to 2022 season is still ongoing at some of the farming facilities, despite that some farms have already completed and submitted their carry-over reports to the Ministry. As soon as all carry-over assessment transfers are completed. Turkey will submit an annual carry-over declaration report for all farms, as an annex to the revised farming management plan. **MOROCCO:** Morocco does not authorise the carry-over of live bluefin tuna. **TUNISIA:** Based on monitoring of bluefin tuna fattening activity in Tunisia (2021 season), there will be no carryover for 2022 since all the fattened amount has been used. Albania only has one farm with 4 cages. Albania Please add the minimum number of random controls in farms. (paras 207-Japan 208, Rec. 21-08) Considering the size of the farm and the number of cages, the competent authority of the farm will cover 100% of the number of cages in its random controls Please explain why the wild input (700 t) increased from last year (170 t) Albania The maximum input of wild caught tuna Japan while Albanian catch quota remains the same from 2021. Also please has increased based on the fishing explain why the farming capacity (1,200 t) increased from last year (500 t). opportunities allocated to Albania (177.5 Has the number of cages increased? t) and live bluefin tuna imports should be taken into consideration. Based on this. Albania will inform ICCAT in due time and

То СРС	From	Question/Comment	Answer
			will make exact changes regarding wild input, farming capacity and number of cages in its Fishing, Capacity, Inspection and Farming plan.
Algeria	Japan	In several cases, Rec. 19-04 is referred, but Rec. 21-08 should be referred to.	Rec. 21-08 is not mentioned because it will not be in force until June 2022. Moreover, the fishing plan was presented in February and the live bluefin tuna fishing season starts in May 2022.
Algeria	Japan	Information on fishing area (e.g. Mediterranean) is missing in section 2 of the table. (p. 2)	Algeria's fishing plan correctly mentions the fishing area in section 2 of the table (p.3): « Fishing will be conducted in international areas ».
Algeria	Japan	With regard to risk analysis, we believe the presence of an on-board national inspector to be very important. We would like Algeria to confirm it can dispatch national observers in 2022 even under the pandemic situation. In this context, it would be helpful to know whether national observers were dispatched in the 2021 fishing operation.	Algeria will deploy an inspector for each fishing vessel for 2022. It should be noted that the deployment of an observer onboard tuna vessels is required.
Algeria	Japan	In the capacity management plan, there is no column for 2022. A row for the quota set aside for bycatch should be added, rather than just indicating such quota in the footnote of the table. (p.10)	The 2021 fishing plan adopted by PA2 stated that national observers will be deployed for each vessel. There were 21 observers onboard 21 catching vessels during the 2021 bluefin tuna fishing season and this was carried out in accordance with the health protocols implemented by the Algerian Ministry of Health.
China	Japan	Please specify foreign ports where transhipment/landing is authorized.	
Egypt	Japan	Information on the number of fishing vessels for 2022 fishing season is missing in both main text and the capacity management table.	

INTERSESSIONAL MEETING OF PANEL 2 - ONLINE, MARCH 2022

То СРС	From	Question/Comment	Answer
EU	Japan	It is not clear whether, in the case of a maximum catch per vessel and the implemented date for recreational and sports fisheries, the commercialization of fish caught is prohibited or not (section 5, p.5-6).	
EU	Japan	Please provide the detail and update on the investigation by the European Commission concerning the "serious shortcomings in monitoring the transfer and caging operations of bluefin tuna" in Croatia, as published in the EU website.	
Iceland	Japan	Minor mistake in the capacity management table: "Fishing Capacity" for "Longliner over 40m" for 2022 should be 50 (not 2).	
Korea	Japan	Does the 20% coverage of landing inspection apply to all longline vessels (i.e. both BFT catching vessels and non-BFT catching vessels)? If so, to what extent would BFT catching vessels be subject to landing inspection (more than 20% or less?)? [p.3]	
Libya	Japan	"para 30 of Rec. 19-04/21-08" should be "para 29/30 of Rec. 19-04/21-08". [Section 2, p. 2]	Answered in latest version of their plan.
Morocco	Japan	Quota distributed to trap sector is 2,424 t while the sum of wild input of farms is 2,884 ton. Please explain how these two figures are intertwined.	As stated in 1(b) of the fishing plan, the maximum fishing capacity authorised to directly target bluefin tuna is distributed as follows : - 18 traps; - 4 tuna purse seine vessels with LOA > 40 m The quota allocated to these segments is: - Traps: 2,424 t; - Purse seine vessels: 440 t Total (2424+440) = 2884. This quantity will be caught by traps and vessels and farmed by authorised Moroccan farm.
Morocco	Japan	Adjusted quota should be calculated by deducting by-catch quota from the initial quota. [p. 8]	The adjusted quota is understood by Morocco as defined in the CP13-COC form below: Yearly adjusted quota (n) = Initial quota +/- yearly under/overcapacity (n-1) ¹

То СРС	From	Question/Comment	Answer
Norway	Japan	Information on the number of small coastal vessels is missing in the capacity management table. What kind of small-scale coastal vessels will catch BFT in 2022? Unlike 2021, will there be no longline vessels in 2022?	Answered in latest version of their plan.
Tunisia	Japan	Old format is used for Table 2 and should be updated with the latest one.	
Turkey	Japan	What does "the estimated total amount of bluefin tuna available for farming is around 1.202,580 t" mean? Is this figure a carry-over from the 2021 season to the 2022 season?	As of 25 February 2022; 3 out of 5 BFT farming facilities have completed their carry-over transfers from 2021 season to the 2022 season and reported the results to the Ministry. As for the remaining 2 farms, the current amount of fish in farm cages has been obtained from the most up- to-date information in Fisheries and Aquaculture Information System (SUBIS) run by the Ministry. In light of the data received so far from the above-mentioned database, the estimated
			total amount of bluefin tuna available for farming is around 1.225,142 t. As soon as all carry-over assessment transfers are
			completed, Turkey will submit an annual carry-over declaration report for all farms, as an annex to the revised farming
1 M / CD12 COC C			management plan.

¹ Morocco's CP13-COC_Sec form.

EBFT		Initial quota Current catches		Balance			Adjusted quota							
YEAR	2019	2020	2021	2022	2019	2020	2021	2019	2020	2021	2019	2020	2021	2022
	2948,00	3284,00	3284,00	3284,00	2920,00	3453,71	3259,35	28,00	34,91	24,65	2948,00	3488,62	3318,91	3308,65

Appendix 4

Statement by the European Union on the implementation of the EU's eastern Atlantic and Mediterranean bluefin tuna fishing, farming, inspection and capacity management plan for 2022

During the Panel 2 meeting on 1-4 March 2022, the European Union (EU) has been asked several questions related to processes and rules applicable in the infringement cases, which under the EU Treaties the European Commission launches against the EU Member States. While the EU considers that any discussions on control and compliance issues in ICCAT have its proper place in the Compliance Committee process, it offers this explanation of the EU legal framework and the unique role of the European Commission in the implementation of the EU's international commitments.

Article 17 of the Treaty on European Union (TEU) provides that the European Commission shall oversee the application of Union law under the control of the Court of Justice of the European Union. The Treaties further state that the European Commission, as the guardian of the EU treaties, has the task of enforcing Union law, by monitoring the application of EU primary and secondary law, an obligation assumed under international law, and ensuring its uniform application throughout the EU. To this end, it gathers information to monitor EU Member States' compliance. Consistent with this role, the European Commission monitors and ensures compliance with ICCAT Recommendations, including ICCAT Recommendation 21-08, and that the EU's eastern Atlantic and Mediterranean bluefin tuna fishing, farming, inspection and capacity management plan by its Member States is compliant with the relevant ICCAT rules and correctly implemented.

The EU would like to highlight that, given its unique structure and legal framework, it is currently the ICCAT Contracting Party (CPC) with the most far-reaching, comprehensive and transparent procedures for addressing possible infringements. Under EU rules, in cases where the European Commission has grounds to suspect any shortcomings in terms of the compliance of one of its Member States, the European Commission may launch an infringement procedure against the Member State concerned seeking clarification on the alleged lack of compliance. This in turn may ultimately lead to a remedy in cases where the allegations are found to be confirmed. This unique prerogative of the European Commission under EU rules presents 'an additional layer' to ensure compliance compared to the situation of any other CPC. Moreover, while the finer details of the EU procedures are confidential to ensure fair process and Member State's right to be heard, the European Commission regularly publishes information about newly launched infringement procedures taken against its Member States.

In accordance with its legal framework described above, the European Commission will of course discharge its obligations under the Union Treaties and take the appropriate steps to ensure compliance with the relevant ICCAT Recommendations.

Appendix 5

Eastern Atlantic and Mediterranean bluefin tuna fishing, farming, inspection and capacity management plan

ALBANIA

Fishing Plan Year: 2022

1. Details of annual fishing plan for catching vessels and traps (paras 14-15)

CPC Albania hereby presents its fishing, inspection and capacity management plan for Mediterranean bluefin tuna.

In accordance with the fishing allocations adopted by ICCAT, Albania's quota for 2022 is established at 170 t.

The catch of BFT in 2021 was 148.4 t, which includes 0.72 t of dead discards, against 170 t (2021 catch quota). This gives an unused quota of 21.6 t and Albania requests to transfer 8.5 t to the 2022 quota in accordance with paragraph 7 of Recommendation 21-08. In addition, the incidental bycatch quota for small pelagic fishery (1 t) is set aside. To conclude, the adjusted quota for 2022 in Capacity Table is 177.5 t accordingly (170 + 8.5 – 1 = 177.5).

The Albania's quota of bluefin tuna fishing is allocated to purse seiner vessels (177.5 t) and incidental bycatch (1mt).

Two purse seiner vessels (41 meters and 28 meters) are authorized to fish the Albanian bluefin tuna quota and these vessels are provided with Bluefin Tuna Fishing Authorization. These will be reported to ICCAT in a timely manner.

The method used to allocate and manage the quotas is based on Minister Order No. 334 dated 25/08/2020, implemented the *Recommendation by ICCAT Amending the Recommendation 18-02 establishing a multi-annual management plan for bluefin tuna in the Eastern Atlantic and the Mediterranean* (ICCAT Rec. 19-04), national legislation as well as in the Albanian fishing fleet register and fleet segments.

CPC Albania has prepared the Ministerial Ordinance to adopt Rec. 21-08, *Recommendation by ICCAT amending the Recommendation 19-04 establishing a multi-annual management plan for bluefin tuna in the eastern Atlantic and the Mediterranean*, which will enter in force in June 2022.

Management of fishing activity will be regulated in accordance with the provisions of the Recommendation by ICCAT establishing a multi-annual management plan for bluefin tuna in the Eastern Atlantic and the Mediterranean Sea (Recs. 19-04/21-08), and the national regulation, especially, Law No. 64/2012 "On fisheries", amended, article 69, Paragraph 1/point b and c, Paragraph 3 and 5.

In the Albanian fishing fleet register, there are no baitboats, longliners, handliners or traps. The fishing activity with baitboats, longliners, handliners is not developed and no permissions are issued. Albania reports annually the fishing gear groups and fleet segments (DCRF - GFCM and DG MARE).

The permissions issued to small scale vessels clearly indicate the distance from the coast (1-2 NM) and fishing gears to be used, gill nets and trammel nets with respective length and mesh size (1000 m and 48mm).

During the year 2021 there were no bycatch of BFT caught in other fisheries by the Albanian fishing fleet.

Table below summarizes the actions taken to implement the requirements of the ICCAT Recommendation.

			Relevant domestic	
	ICCAT requirement (per	Explanation of CPC actions	laws or regulations	Note:
	Rec. 21-08)	taken to implement	(as applicable)	
1	Catch recording and	The Electronic logbook is	Annex 4 of DCM Nr.	
	reporting (paras 74-88)	still under development.	407 dt.	
	i bu j	During this year, the Masters	08/05/2013	
		of authorized vessels are	"Establishing a	
		obliged to use a bound	control system for	
		fishing logbook for their	ensuring	
		operations in accordance	compliance with	
		with the requirements set	the rules of	
		out in Section A of Annex 2 of	fisheries policy",	
		Rec. 19- 04/21-08.	implementation of	
		The masters of towing	the EU Regulation	
		vessels shall record their	1224/2009 and	
		activities in accordance with	Commission	
		the requirements set out in	Implementing	
		Sections B, C and D of Annex	Regulation (EU)	
		2.	No. 404/2011	
		The Master of catching vessel	laying down	
		shall transmit every day to	detailed rules for	
		the Albanian authorities,	the	
		during the whole period in	implementation of	
		which he is authorized to fish	Council Regulation	
		bluefin tuna, the daily	(EC) No	
		information from logbooks,	1224/2009	
		including the date, time,	"Establishing a	
		location (latitude and	community control	
		longitude), the weight and	system for	
		number of bluefin tuna	ensuring	
		caught including releases and	compliance with	
		discards of dead fish under	the rules of the	
		the minimum size, referred to	Common Fisheries	
		in paragraph 33.	Policy".	
		Fish that are discarded dead		
		shall be counted against the	Minister Order Nr.	
		Albania quota.	334 dt.	
		Masters of purse seine	25/08/2020.	
		vessels shall produce reports		
		including operations where the catch was zero.		
		The reports shall be		
		transmitted by the operator		
		to the Albanian authorities by		
		9.00 GMT for the preceding		
		day.		
		On the basis of the		
		information, the Ministry		
		will transmit a bi-weekly		
		catch report to the ICCAT		
		Secretariat.		
		Albania has designated ports		
		where		
		landing/transshipment		
		operations of bluefin tuna		CP24
		are authorized. The list of		attached
		ports was transmitted to		
		ICCAT and its part of this		
		annual fishing plan.		

	T ick out on a single	Albania shall report to the ICCAT Secretariat the dates when its entire quota of bluefin tuna has been utilized.	Minister Order Nr. 334 dt. 25/08/2020. The designated ports (Article 40 of Regulation No. 1 of 7 March 2014 on the implementation of Law No. 64 of 31 May 2012 "On Fishery" amended.	
2	Fisheries openings (paras 28-32)	Purse seine fishing for bluefin tuna shall be permitted in the Mediterranean Sea during the period from 26 May to 1 July 2022. If the fishing operations are prevented due to weather conditions, the Albanian authorities may decide that the fishing seasons be expanded by an equivalent number of lost days up to 10 days. The fishing period will be extended in the case of wind speeds reaching 4 or more on the Beaufort scale. Assessment of the length of the bad weather conditions for the purpose of the extension is based on VMS reports evidencing that all vessels are halted, including all vessels involved in joint fishing operations.	Fishing authorization Minister Order Nr. 334 dt. 25/08/2020.	
3	Minimum size (paras 33-35)	It is prohibited to catch, retain on board, transhipping, transferring, landing, transporting, storing, selling, displaying or offering for sale bluefin tuna weighing less than 30 kg or with fork length less than 115 cm. Albania does not catch bluefin tuna in the Adriatic Sea for farming purposes (para 34, point c). If any bluefin tuna below the minimum size are caught and retained or discarded dead, they will be confiscated and will be counted against Albania's quota.	Minister Order Nr. 334 dt. 25/08/2020	

4	By-catch (para 37, including %)	Catching of bluefin tuna as by-catch is not permitted although Albania allocates 1 (one) t as a specific quota for by-catch of bluefin tuna, considering that its purse seiner fleet of small pelagic exercise activity in the Adriatic Sea If the specific quota for by- catch is exhausted all by- catches of dead bluefin tuna, whether retained or discarded, shall be deducted from the quota of Albania and reported to ICCAT. All by-catches which are alive shall immediately be released back to the sea. Albania shall report information on such quantities (landed dead or released live) on an annual basis to the ICCAT Secretariat.	Minister Order Nr. 334 dt. 25/08/2020 Minister Order Nr. 334 dt. 25/08/2020	Albania notified the ICCAT Secretariat on January 8, 2020 (para 57, Rec. 19- 04) regarding the 252 kg of BFT caught in September 2019, out of the authorization period by one of small pelagic purse seiner vessel and deducted this amount from the Albanian quota in Fishing Plan 2020. Instead of 170000 kg, in the Fishing Plan 2020 Albania had a reduced quota 169748 kg, due to 252 kg caught as bycatch out of the authorization period. During the year 2020 and 2021 there were no bycatches of BFT caught in other fisheries by the Albanian fishing
5	Recreational and sports	No quota is allocated for the	Minister Order Nr.	Albanian fishing fleet.
	fisheries (paras 38-46)	purpose of sport and recreational fisheries and this fishing activity is not permitted.	334 dt. 25/08/2020	
6	Transhipment (paras 89-94)	The landing and transhipment operations of bluefin tuna shall be allowed only at the designated port of Shengjin and Saranda. Prior to entry into port, the receiving fishing vessel, or its representative, shall provide the Albanian authorities at least 72 h before the estimated time of arrival, with the information listed in Annex 3, according to the port State's domestic law. Any transhipment requires	Minister Order Nr. 334 dt.25/08/2020 The designated ports (Article 40 of Regulation No. 1 of 7 March 2014 on the implementation of Law No. 64 of 31 May 2012 "On Fishery" amended.	CP24 attached

		the prior authorization from the flag CPC of the		
		transhipping fishing vessel concerned.		
7	VMS (paras 218-224)	VMS implemented in catching & towing vessels and the polling rate is at least once every hour. Transmission of positions of catching, & towing vessels starts 5 days before the authorisation period of each vessel and continues until 5 days after the end of the authorisation. The transmission of VMS data to the ICCAT Secretariat by each authorized vessel must not be interrupted when the vessel is in port, for control purposes or bad weather.	Law Nr. 64/2012, Article 72: The vessel monitoring system 1. Fishing vessels with a length equal to or greater than 12 meters shall install on their board the relevant equipment enabling their automatic identification and localization, at an appropriate interval, at specified intervals, through the transmission of data on the relevant location on the satellite system. Minister Order Nr. 334 date 25/08/2020.	
8	CPC observers programme (paras 95-100)	Albanian authorities will provide national observer coverage, carrying official identification documents, on board of all towing vessels i.e. 100%, in accordance with the provisions of Recommendation 19-04/21- 08. The Albanian observers were trained by EU experts in the frame of EU-IPA project "Support to fishery sector in Albania" in May 2021	Minister Order Nr. 334 dt. 25/08/2020.	
9	Regional observers programme (paras 101- 107)	Albania" in May 2021 The Albanian administration will ensure implementation of the ICCAT regional observers programme to guarantee observer coverage of all the purse seiners authorised to fish for bluefin tuna, during all bluefin tuna transfers from purse seiners, during all bluefin tuna caging in farming facilities, throughout harvesting of	Minister Order Nr. 334 dt. 25/08/2020.	

	facilities and during release of bluefin tuna from farming cages in accordance with the provisions of Rec. 19-04/21- 08.	
Other requirements, such as: tagging programme (para 44) etc.		

Attached the list of designated ports for landing and transhipment in CP24 form.

2. Annual fishing capacity management plan (paras 16-21)

Albania's adjusted quota for 2022 will be 178.5 mt. As Albania allocates 1 t for by-catches, the total quota available for the purse seiners will be 177.5 t (Table 2 attached).

3. Annual farming management plan (paras 12; 22-26), as applicable

Country	FFB	Active/ Inactive	Capacity (t)	Input Capacity(t)	FFB Coordinates
ALBANIA	ROZAFA	Active	1200	700	39°53'27.84"N19°53'35.61"E39°53'31.09"N19°55'50.45"E39°52'31.09"N19°55'51.47"E39°52'29.91"N19°54'51.65"E39°52'46.46"N19°54'50.64"E39°52'45.67"N19°53'34.89"E

The farming management plan 2022 for Albania is detailed below.

Any potential modification to the farming plan will be notified to ICCAT within the required timeframe.

4. Monitoring, control and inspection plan

a) CPC's monitoring, control and inspection (para 12 c)

In accordance with the domestic legislation in force, (Order, No. 5, dated 28.01.2019) issued by the Directorate of Fisheries and Aquaculture Services, a Task Force will be installed at the Shengjini and Saranda fishing port, during the fishing and harvesting season, to carry out duties based on ICCAT Recommendation 19-04/21-08, Albanian legislation and Minister Order Nr. 334 date 25/08/2020.

Requests for entry and use of Albanian ports by foreign-flagged vessels will be granted, if appropriate, by the relevant port and maritime authorities. In case of authorisation for port entry and use, in-port inspections will be carried out by fishery Inspectors of the relevant authority. The Task Force should prioritize implementation as follow:

- 5. The Authorized Fishing Vessel should land the fished bluefin tuna only in the designated place and in due time;
- 6. The Master of the Authorized Fishing Vessel should notify the port authority (including fisheries inspector) four hours before entering the port, about the estimated time of arrival into the port, estimate of quantity of bluefin tuna retained on board, the information on the geographic area where the catch was taken.

Fishery Inspectors takes measures to be present at the fishing port on arrival and landing time and obtain from the master the landing declaration which reflects the above data already specified (through weighing) and not in a random way.

The Master of the authorized catching vessel shall be responsible and certify the completeness and accuracy of the declaration, which shall indicate, as a minimum requirement, the quantities of bluefin tuna landed and the area where they were caught. All landed catches shall be weighed and not only estimated. The Albanian authority shall send a record of the landing to the flag CPC authority of the fishing vessel, within 48 hours after the landing has ended.

- 7. The Fishery Inspector also keeps a record of all notifications made by the authorized fishing vessel, the data communicated, the landing declarations in the fishing port, as well as other details that are seen as reasonable. The Fishery Inspector shall communicate these data to the Fishery Directorate within 48 hours of the landing of the fish products by the authorized fishing vessel.
- 8. Ensure that the Master of fishing vessel fills correctly the logbooks and after each arrival (landing) to take delivery of them.
- 9. Not allow the bluefin tuna fisheries under 30 kg or under 115 cm (measurement made from the snout to the bifurcation of the tail). The Inspector makes measurements of each tuna caught, just landed and verifies implementation of the foregoing obligation to weigh/minimum size of fish caught.
- 10. Check the functionality of the VMS system of the vessel, with a non-stop signal, which is not interrupted even when in port.
- 11. Send to the Fishery Authorities at the Ministry any document dealing with catches and transfers of tuna fish products.
- 12. Observe, identify and monitor any quantity of bluefin tuna caught by the fishing vessel (outside of authorized fishing season).

In addition, control measures are provided for in Rec. 19-04 (paras 83 and 84)/Rec. 21-08 (paras 95 and 96) for regional and national observers programmes which ensure coverage of:

- 13. 100% of purse seiners authorised to actively fish for bluefin tuna,
- 14. 100% of authorised towing vessels,
- 15. 100% of bluefin tuna transfer operations from purse seiners to towing cages and from caging on farms
- 16. 100% of harvesting operations.

All monitoring, control and surveillance operations will be ensured in accordance with Rec. 19-04/ Rec. 21-08.

Monitoring, control and inspection of E-BFT caging operations

Fishery inspectors nominated in this case as Farm competent authority shall:

- Coordinate the collection and verification of information on national caging activities, for the control of farm activities and for reporting to Albanian competent authorities.
- Shall ensure that farm operators maintain at all times an accurate schematic plan of their farms, indicating the unique number of all cages and their individual position on the farm.
- Shall assign a unique and identifiable number to each cage associated to farms, including those cages used to transport the fish to the farm.
- Issue a caging authorization for each caging operation
- Shall ensure that towing vessel concerned is maintained at a distance of minimum 1 nautical mile from farm until they are physically present
- Shall ensure that farm cages containing bluefin tuna are sealed at all times
- Shall ensure that each bluefin tuna caging operation in the farm is recorded by the farm operator using both conventional and stereoscopic cameras
- Shall ensure that the ICCAT regional observer has immediate access to all stereoscopic and conventional camera video footage
- Shall determine the number and weight of bluefin tuna being caged, by analyzing the video footage of each caging operation provided by the farm operator, following the procedures set out in point 1 of Annex 9
- Shall submit the procedures and results related to the stereoscopic camera programme to the SCRS by 31 October annually
- Shall issue a caging report for each single caging operation

- Shall issue the harvesting operation authorization
- Shall inspect all harvesting operations of bluefin tuna destined for processing vessels

Random control operations using conventional cameras will be carried out in the farm by Fishery Inspectorate between the end of caging and the first caging of the following year.

Considering the size of the farm and the number of cages, farm competent authority will cover 100% of the number of cages in its random control.

Modern technologies will be utilized to implement the aforementioned controls in an effective way.

In accordance with Para 119-123 of Rec. 21-08, the transfers from cages to farm shall be monitored by video cameras and the records of each transfer shall be provided to Albanian competent authorities.

Covering 100% of all caging operations with stereoscopic cameras shall be used to estimate the number and weight of bluefin tuna to be caged. Farm operator shall communicate the results of this program to competent authorities and to the Regional Observer.

b) Joint Scheme of International Inspection (paras 228-231)

N/A

5. Others

N/A

INTERSESSIONAL MEETING OF PANEL 2 – ONLINE, MARCH 2022

Tuna vessel fleet		Fish	hing fleet						Fishing Ca	pacity	
Туре	Best catch rates defined by the SCRS in 2009 (t)	2008	2019	2020	2021	2022	2008	2019	2020	2021	2022
Purse seiner over 40m	70.7		1	1	1	1		70.7	70.7	70.7	70.7
Purse seiner between 24 and 40m	49.78			1	1	1			49.78	49.78	49.78
Purse seiner less than 24m	33.68										
Purse seine total fleet											
Longliner over 40m	25										
Longliner between 24 and 40m	5.68										
Longliner less than 24m	5										
Total longline fleet											
Baitboat	19.8										
Handline	5										
Trawler	10										
Trap	130										
Small coastal vessels and baitboats from the Azores, Canary Islands and Madeira	N/A										
Other (please specify)	5										
Total fleet/fishing capacity									120.48	120.48	120.48
Quota								156	169.748	170	170
Percentage allocated to by-catch						Ī	1	0.6%	0.58%	0.58%	0.56%
Adjusted quota (if applicable) ⁽¹⁾								155	168.748	169	177.5
Allowance for sports/recreational (if applicable)											
Under/ overcapacity								- 84.3	-46.268	-48.52	-57.02

(1) "Adjusted quota" = Quota + Carry-over – Allowance for discards and/or bycatch (170 + 8.5 – 1 = 177.5).

ALGERIA

Fishing Plan Year: 2022

• Details of annual fishing plan for catching vessels and traps (para 14-15)

Algeria presents its eastern Atlantic and Mediterranean fishing, farming, inspection and capacity management plan below.

Algeria's 2022 fishing plan is based on the relevant provisions of the ICCAT recommendations, in particular Recommendation 19-04, 20-07 and the national regulation and legislation, including in particular the Law 01-11 regarding fisheries and aquaculture, amended and supplemented by the Executive Decree No. 03-481 establishing the methods and conditions for exercising fishing and the Ministerial Order of 19 April 2010, amended and supplemented, which establishes bluefin fishing quotas for Algerian-flagged vessels and sets the methods for their distribution and implementation.

The new regulatory mechanism, implemented in 2021, strengthens monitoring and control methods as well as sanctions for any potential non-compliances observed.

In effect, the regulatory mechanism referred to above strengthens the control and surveillance arrangements of the bluefin tuna fishing campaign - upstream and downstream - especially through extension of the prerogatives and scope of action of national controllers onboard tuna purse seine vessels as well as on land, in particular:

- carrying out inspection on departure of tuna vessels to verify fishing methods;

- carrying out controls at landing ports as well as national service controls by coast guards;
- controlling the tuna vessels on landing;
- daily control of the logbook;
- controlling operation of the positioning beacon (VMS);
- monitoring bluefin fishing and transfer operations;
- controlling compliance of information recorded in the logbook;
- controlling bluefin tuna transfer documents following each transfer;
- analysing transfer videos and preparing reports and related documents;
- controlling the content of storage spaces and cold-storage rooms;
- preparing reports on non-compliances and infringements observed.

The objective of these new tasks assigned to fisheries administration controllers is to strengthen monitoring and control of fishing and transfer operations and to ensure compliance with the national regulation and the relevant ICCAT requirements.

Bluefin tuna fishing activities in 2022 will be carried out in accordance with the conditions and methods for fishing live bluefin tuna in accordance with the regulatory mechanism and ICCAT monitoring and control conditions and requirements.

In accordance with paragraph 5 of *ICCAT Recommendation amending Recommendation 19-04 on eastern Atlantic and Mediterranean bluefin tuna*, the bluefin tuna quota allocated to Algeria in 2022 is 1,655 t.

For 2022, Algeria will implement its fishing plan to catch 1,650 t, which will be distributed among the tuna purse seine vessel owners that have been selected in accordance with the fishing and maritime security regulatory conditions to participate in the 2022 campaign.

Individual quotas for each of the vessels authorised to participate in the campaign are established in accordance with a national quota distribution criterion, which is established in the national regulation for the 2022 bluefin tuna fishing campaign, Algeria will allocate fishing quotas only to the tuna purse seine vessels with a length overall between 22 and 40 m. The list of live bluefin tuna catching vessels authorised to actively fish for bluefin tuna will be communicated to the ICCAT Secretariat by the deadlines established in paragraph 50 of Recommendation 19-04, i.e. 12 May 2022.

With regard to bycatch, vessels that do not hold a permit specifically for bluefin tuna, issued in accordance with the current Algerian regulation and that do not target bluefin tuna, will not be authorised to catch, retain on board or land bluefin tuna. Specimens taken as bycatch, alive or dead, will be discarded and recorded in logbooks.

Bluefin tuna catches caught as bycatch and released dead, shall be deducted from the reserved bycatch quota. If there is there is an excess of catches of this reserved quota, these quantities will be deducted from the national quota.

In this context, it should be noted that the entire Algerian fishery is traditional and during the period of passage of bluefin tuna in Algeria. Generally, the weather is consistently bad during this period, which reduces the trips and fishing activity.

Regarding the bluefin tuna fishery opening period, and in accordance with paragraph 29 of Recommendation 19-04, Algeria authorises fishing for bluefin tuna by purse seine vessels for the 2022, from 26 May to 1 July 2022.

In addition, Algeria will implement the necessary measures for compliance with the provisions of Recommandation 21-08 as from its entry into force.

The table below summarises the actions taken to implement the requirements of ICCAT Rec. 19-04 as well as the relevant domestic laws or regulations when applicable.

	ICCAT Requirement	Explanation of CPC	Relevant domestic	Note:
	(per 21-08)	actions taken to	laws or regulations	Noce.
	(per 21-00)	implement	(as applicable)	
		implement	(us upplicuble)	
1	Catch recording and	Purse seiners	Article 13 and its	
	reporting (paras 74-88)	participating in the	Annex 6 of the	
		fishing season must	Order of 10 March	
		record catches	2019, which	
		(including null	amends and	
		catches) in the	supplements the	
		logbook. The logbook	Order of 19 April	
		is bound and	2010, which	
1		maintained onboard	establishes bluefin	
		the vessel in	tuna fishing quotas	
1		accordance with	for vessels flying	
1		domestic regulations	the national flag	
1		the requirements of	operating in	
		the ICCAT	waters under	
		Recommendation.	national	
		Weekly catches of	jurisdiction and	
		bluefin tuna are	sets the methods	
		communicated to the	for their	
		fishing administration	distribution and	
		in accordance with	implementation.	
		paragraphs 65-66 of		
1		Rec. 19-04/21-08.		
		Likewise, the dead fish		
		retained or discarded		
1		will be deducted from		
1		the quota and		
1		recorded in the fishing		
		license.		
2	Fisheries openings	Bluefin tuna fishing is	Article 5 of the	
1	(para 28-32)	open for purse seine	Order of 10 March	
1		tuna vessels: 26 May 1	2019, which	
		July.	amends and	

JFishing will be sconducted international areas of the MediterraneanSupplements Article 23 of the Order of 19 April 2010, which establishes bluefin tuna quotas for vessels fiying the national jurisdiction and sets the methods for their distribution and implementation.However, in accordance with paragraph 30 of Rec. 19-04, Algeria may possibly extend the fishing period of its affected vessels, by an extend the fishing period of its affected vessels, by an equivalent number of lost days up to 10 days in the even of bad weather conditions during the authorised fishing period will be extended in the case of wind speeds reaching 4 or more on the Beaufort scale.3Minimum size (para 33-35)115 cm - 30 kg. However, an and 30 kg or with a speeds in a maximum of Sw of bluefin tura weighing between 8 supplements.3Minimum size (para 33-35)115 cm - 30 kg. However, blue so of Sw of bluefin tura weighing between 8 supplements.3Minimum size (para 33-35)115 cm - 30 kg. Executive Decree4September 2020 symptoments.5So of bluefin tura supplements.4September 2020 symptoments.5September 2020 symptoments.5September 2020 symptoments.6September 2020 symptoments.7September 2020 symptoments.			-		1
International areas of the Mediterranean.Order of 19 April 2010, which establishes bluefin tuna quotas for vessels flying the national flag operating in waters under national jurisdiction and sets the methods for their distribution and implementation.However, in accordance with paragraph 30 of Rec.19-04 Algeria may possibly extend the fishing period of its affected vessels, by an equivalent number of lost days up to 10 days in the event of bad weather conditions during the authorised fishing period. The fishing period. The fishing period will be extended in the case of wind speeds reaching 4 or more on the Beaufort scale.3Minimum size (para 33-35)115 cm - 30 kg. However, by of bluefin tuna weither to a maximum of 5% of bluefin tuna weither to a maximum of Speeds roll and weither conditions for the purpose of the extended in the case of a lost on VMS reports evidencing that all vessels involved in joint fishing operations.3Minimum size (para 33-35)115 cm - 30 kg. However, by catch of up to a maximum of Speids roll at all vessels are halted, including all vessels involved in joint fishing operations.			8		
Image: state of the state of					
 a Minimum size (para 33-35) Minimum size (para 33-35) 				-	
3 Minimum size (para 33-35) 115 cm - 30 kg. 3 Minimum size (para 33-35) 115 cm - 30 kg. 3 Minimum size (para 33-35) 115 cm - 30 kg. 3 Minimum size (para 33-35) 115 cm - 30 kg.			the Mediterranean.		
3Minimum size (para 33-35)115 cm - 30 kg However, big accorabue for a maximum of S% of bluefn turn weighing between 8 weighing be					
3Minimum size (para 33-35)115 cm - 30 kg. However, by Catch of up to a maximum of 5% of bluefin tura weighing between 8 weighing between 8 weigh between 8 we					
3 Minimum size (para 33-35) 115 cm - 30 kg History 2002 Executive Decree 3 Minimum size (para 33-35) 115 cm - 30 kg Executive Decree Executive Decree 3 Minimum size (para 33-35) 115 cm - 30 kg Executive Decree Executive Decree 3 Minimum size (para 33-35) 115 cm - 30 kg Executive Decree Executive Decree 3 Minimum size (para 33-35) 115 cm - 30 kg Executive Decree Executive Decree					
3 Minimum size (para 33-35) 115 cm - 30 kg. 3 Minimum size (para 33-35) 115 cm - 30 kg. 4 Minimum size (para 33-35) 115 cm - 30 kg. 7 Minimum size (para 33-35) 115 cm - 30 kg. 8 Minimum size (para 33-35) 115 cm - 30 kg. 8 Minimum size (para 33-35) 115 cm - 30 kg. 9 Co-266 of 20 September 2020 witch ameds and weighing between 8 supprements.				0	
3Minimum size (para 33-35)115 cm - 30 kg. However, by catch of however, by catch of hy comparison is based on VMS reports extended in the case of the conditions for the perations.3Minimum size (para 33-35)115 cm - 30 kg. However BExecutive Decree however by catch of hy campany hy case by comparison of the perations of the extended in the case of the extension is based on VMS reports evidencing that all vessels involved in joint fishing ord the amaximum of s% of bluefin turna weighing between 8 wurden mends and wurden mends and <br< th=""><th></th><th></th><th></th><th></th><th></th></br<>					
 Minimum size (para 33-35) 					
3Minimum size (para 33-35)115 cm - 30 kg. However, by catch of up to law maximum of System catalana weighing between 8 wurden turnssets the methods for their distribution and implementation.3Minimum size (para 33-35)115 cm - 30 kg. However, by catch of up to a maximum of System turnsExecutive Decree System turns3Minimum size (para 33-35)115 cm - 30 kg. However, by catch of up to a maximum of System turnsExecutive Decree System turns					
 in the second sec					
3Minimum size (para 33-35)115 cm - 30 kg However, by catch of however, by catch of however, by catch of how catch amount how catch amount amount how catch amount how catch amount amount and how catch amount amount amount amount amount a					
3Minimum size (para 33-35)115 cm - 30 kg. Howeven, by catch of by					
 A Minimum size (para 33-35) Minimum size (para 33-35) Minimum size (para 33-35) Minimum size (para 33-35) Minimum size (para 33-35) 					
3Minimum size (para 33-35)115 cm - 30 kg.3Minimum size (para 33-35)115 cm - 30 kg.2Minimum size (para 33-35)115 cm - 30 kg.3Minimum size (para 33-35)115 cm - 30 kg.4Kinimin personNo. 20-266 of 20 S% of bluefin tura weighing between 85Symbol Simple Sim				mpiementation.	
3Minimum size (para 33-35)115 cm - 30 kg.3Minimum size (para 33-35)115 cm - 30 kg.2Minimum size (para 33-35)115 cm - 30 kg.3Minimum size (para 33-35)115 cm - 30 kg.4Kinimin personNo. 20-266 of 20 S% of bluefin tura weighing between 85Symbol Simple Sim				However in	
 Minimum size (para 33-35) 					
 Rec. 19-04, Algeria may possible extend the fishing period of its affected vessels, by an equivalent number of lost days up to 10 days in the event of bad weather conditions during the authorised fishing period. The fishing period. The fishing period will be extended in the case of wind speeds reaching 4 or more on the Beaufort scale. Assessment of the length of the bad weather conditions for the purpose of the extension is based on VMS reports evidencing that all vessels are halted, including all vessels are halted, including all vessels are halted, including all vessels involved in joint fishing operations. Minimum size (para 33-35) 115 cm - 30 kg. However, bycatch of up to a maximum of 5% of bluefin tuna weighing between 8 					
3Minimum size (para 33-35)115 cm - 30 kg. However, bycatch of by of bluefin turn115 cm - 30 kg. However, bycatch of by of bluefin turn3Minimum size (para 33-35)115 cm - 30 kg. However, bycatch of by of bluefin turnExecutive Decree bore of bluefin turn weighling between 8 supplements.					
3Minimum size (para 33-35)115 cm - 30 kg. However, bycatch of by 				-	
3Minimum size (para 33-35)115 cm - 30 kg. However, bycatch of up to a maximum of 5% of bluefin tura115 cm - 30 kg. Executive Decree No. 20-266 of 20 September 2020 which amends and weighting between 8					
affected vessels, by an equivalent number of lost days up to 10 days in the event of bad weather conditions during the authorised fishing period will be extended in the case of wind speeds reaching 4 or more on the Beaufort scale.assessment of the length of the bad weather conditions for the purpose of the extension is based on VMS reports evidencing that all vessels involved in joint fishing operations.a Minimum size (para 33-35)115 cm - 30 kg. However, bycatch of up to a maximum of 5% of bluefin tura weighing between 8 supplements.				-	
 an equivalent number of lost days up to 10 days in the event of bad weather conditions during the authorised fishing period. The fishing period will be extended in the case of wind speeds reaching 4 or more on the Beaufort scale. Assessment of the length of the bad weather conditions for the purpose of the extension is based on VMS reports evidencing that all vessels are halted, including all vessels involved in joint fishing operations. Minimum size (para 33-35) 115 cm - 30 kg. However, bycatch of up to a maximum of 5% of bluefin tuna weighing between 8 supplements. 				*	
3Minimum size (para 33-35)115 cm - 30 kg. However, bycatch of up to a maximum of S% of bluefin tum weighing between 8 supplements.number of lost days up to 10 days in the event of bad weather conditions during the authorised fishing period will be extended in the case of wind speeds reaching 4 or more on the Beaufort scale.3Minimum size (para 33-35)115 cm - 30 kg. However, bycatch of up to a maximum of S% of bluefin tum weighing between 8 supplements.					
 days up to 10 days in the event of bad weather conditions during the authorised fishing period. The fishing period will be extended in the case of wind speeds reaching 4 or more on the Beaufort scale. Assessment of the length of the bad weather conditions for the purpose of the extension is based on VMS reports evidencing that all vessels are halted, including all vessels involved in joint fishing operations. Minimum size (para 33-35) 115 cm - 30 kg. However, bycatch of S% of bluefin tuna weighing between 8 supplements. 					
 Minimum size (para 33-35) 					
 Minimum size (para 33-35) Minimum size (para 33-35) Minimum size (para 33-35) Minimum size (para 33-35) 					
 Minimum size (para 33-35) Minim					
 Minimum size (para 33-35) Minim					
 Minimum size (para 33-35) Minim					
 Minimum size (para 33-35) Minim					
3Minimum size (para 33-35)115 cm - 30 kg. However, bycatch of up to a maximum of S% of bluefin tuna weighing between 8be extended in the case of wind speeds reaching 4 or more on the Beaufort scale.Assessment of the length of the bad weather conditions for the purpose of the extension is based on VMS reports evidencing that all vessels are halted, including all vessels involved in joint fishing operations.3Minimum size (para 33-35)115 cm - 30 kg. However, bycatch of up to a maximum of Seytember 2020 which amends and supplements.					
3Minimum size (para 33-35)115 cm - 30 kg. However, bycatch of up to a maximum of S% of bluefin tuna weighing between 8Executive Decree sopenants.					
 Minimum size (para 33-35) Minim				case of wind	
 Minimum size (para 33-35) Minim				speeds reaching 4	
 Minimum size (para 33-35) Minim					
 Minimum size (para 33-35) Minim					
3Minimum size (para 33-35)115 cm - 30 kg. However, bycatch of up to a maximum of S% of bluefin tuna weighing between 8length of the bad weather conditions for the purpose of the extension is based on VMS reports evidencing that all vessels are halted, including all 					
 Minimum size (para 33-35) Minim					
 Minimum size (para 33-35) Minimum size (para 33-35) Minimum size (para 33-35) S% of bluefin tuna weighing between 8 supplements. conditions for the purpose of the extension is based on VMS reports evidencing that all vessels are halted, including all vessels involved in joint fishing operations. 					
 Minimum size (para 33-35) Minimum size (para 33-35) Minimum size (para 33-35) Solution of the extension is based on VMS reports evidencing that all vessels are halted, including all vessels involved in joint fishing operations. Executive Decree However, bycatch of Up to a maximum of September 2020 veighing between 8 supplements. 					
 Minimum size (para 33-35) Minimum size (para 33-35) Minimum size (para 33-35) Minimum size (para 33-35) Schember 2020 Schember 2020<					
 Minimum size (para 33-35) Minimum size (para 33-35) Minimum size (para 33-35) Solution of the state of the st					
 Minimum size (para 33-35) Minimum size (para 33-35) Minimum size (para 33-35) Score a maximum of up to a maximum of September 2020 S% of bluefin tuna weighing between 8 supplements. 					
 Minimum size (para 33-35) Minimum size (para 33-35) Minimum size (para 33-35) Source However, bycatch of up to a maximum of September 2020 5% of bluefin tuna weighing between 8 supplements. 				•	
3Minimum size (para 33-35)115 cm - 30 kg. However, bycatch of up to a maximum of 5% of bluefin tuna weighing between 8Executive Decree No. 20-266 of 20 September 2020					
3 Minimum size (para 33-35) 115 cm - 30 kg. Executive Decree However, bycatch of No. 20-266 of 20 No. 20-266 of 20 Up to a maximum of September 2020 5% of bluefin tuna weighing between 8 supplements.				,	
Minimum size (para 33-35)115 cm - 30 kg.Executive DecreeHowever, bycatch of up to a maximum of 5% of bluefin tuna weighing between 8No. 20-266 of 20 september 2020					
3Minimum size (para 33-35)115 cm - 30 kg. However, bycatch of up to a maximum of 5% of bluefin tuna weighing between 8Executive Decree No. 20-266 of 20 September 2020 which amends and supplements.					
3Minimum size (para 33-35)115 cm - 30 kg. However, bycatch of up to a maximum of 5% of bluefin tuna weighing between 8Executive Decree No. 20-266 of 20 September 2020 which amends and supplements.					
However, bycatch of No. 20-266 of 20 up to a maximum of September 2020 5% of bluefin tuna which amends and weighing between 8 supplements.					
up to a maximum of September 2020 5% of bluefin tuna which amends and weighing between 8 supplements.	3	Minimum size (para 33-35)			
5% of bluefin tuna which amends and weighing between 8 supplements.					
weighing between 8 supplements.					
and 30 kg or with a Executive Decree	1		weighing between 8		
51			1 0 0 1 1.1		

		C 1 1 ·1 C ==	N 0404 1 15	
		fork length of 75 to	No. 04-86 of 18	
		115 cm in relation to	March 2004 which	
		total catch may be	fixes the minimum	
		authorised. Dead fish	trade sizes of	
		will be declared and	biological	
		deducted from	resources.	
		Algeria's quota and	Article 23 quarter	
		live fish will be	of the Order of 18	
		released.	March 2015, which	
			amends and	
			supplements the	
			Order of 19 April	
			2010, which	
			establishes bluefin	
			tuna quotas for	
1			vessels flying the	
1			national flag	
1			operating in	
			waters under	
			national	
			jurisdiction and	
			sets the methods	
			for their	
			distribution and	
	Breatsh	147:+L 1 ·	implementation.	
4	Bycatch	With regard to	Executive Decree	
	(para 37, including %)	bycatch, all vessels	No. 20 September	
		that do not hold a	2020 which	
		specific permit for	amends and	
		bluefin tuna, issued in	supplements	
		accordance with the	Executive Decree	
		Algerian regulation in	No. 04-86 of 18	
		place, are not	March 2004, which	
		authorised to catch,	fixes the minimum	
		retain on board or	trade sizes of	
		land bluefin tuna. Any	biological	
		discard of dead	resources.	
1		bluefin tuna will be		
		deducted from the 5 t		
1		allocated to bycatch or		
1		from Algeria's quota. Discards will be		
		recorded in logbooks		
		and counted against		
		Algeria's quota.		
1		In addition, catches		
1		are controlled at port		
1		accesses by members		
1		of the National Coast		
		Guard Service and at		
		landing sites by		
		fishing inspectors.		
		2,3 t were consigned		
		in 2020.		
5	Recreational and sport		Article 16 of	
5	fisheries (para 38-46)	There are no recreational and sport	Executive Decree	
1		fisheries targeting	No. 03-481, dated	
1		bluefin tuna in Algeria.	13 December	
1	1	biueini tuna ni Aigeria.	TO DECEIIIDEI	

		No quota is allocated	2003 establishing	
		to recreational and	the fishing	
		sport fisheries.	conditions which	
		spore institutes.	stipulate that only	
			bluefin tuna	
			vessels carrying a	
			fishing license are	
			authorised to	
			catch bluefin tuna.	
6	Tronchinmont	Transhipment is	Article 58 of Law	
6	Transhipment	<u> </u>		
	(paras 89-94)	prohibited.	01-11 on fisheries	
			and aquaculture,	
			as amended and	
			supplemented.	
7.	VMS (paras 218-224)	Legislative and	Article 20 bis of	For purse seine
· ·	(his (pulus 210 22 l)	regulatory obligation	Law No. 15-08,	tuna vessels, VMS
		regulatory obligation		
			which amends and	messages are
1			supplements the	transmitted every
			Law 01-11 on the	hour, in
			fisheries and	accordance with
			aquaculture, and	the provisions of
			Article 7 of the	ICCAT Recs 19-04
				and 18-10.
			Order of 15 May	allu 18-10.
			2012, which	
			amends and	
			supplements the	
			Order of 19 April	
			2010, which	
			establishes bluefin	
			tuna quotas for	
			vessels flying the	
			national flag	
			operating in	
			waters under	
			national	
			jurisdiction and	
			sets the methods	
			for their	
			distribution and	
			implementation.	
8	CPC observer programmes	Boarding of one	Article 8 of the	
ľ	(paras 95-100)	controller / national	Order of 19 April	
	(paras 25 100)	observers onboard	2010, which	
1		each of the bluefin	establishes bluefin	
		tuna purse seine	tuna quotas for	
		vessels actively	vessels flying the	
1		targeting bluefin tuna	national flag	
1		throughout the fishing	operating in	
		season. There is a	waters under	
		100% coverage for	national	
		purse seine vessels.	jurisdiction and	
			sets the methods	
			for their	
			distribution and	
			implementation.	
9	Regional observers	Regulatory	Article 8 of the	
,	programme (para 101-107)	requirement: Purse	Order of 15 May	
	programme (para 101-10/)	-	-	
1		seine tuna vessel	2012, which	

	owners are required to take onboard ICCAT regional observers.	amends and supplements the Order of 19 April 2010, which establishes bluefin tuna quotas for vessels flying the national flag operating in waters under national jurisdiction and sets the methods for their distribution and implementation.	
Other requirements, such as the tagging programme	Use of video camera for transfer	Article 17 of the Order of 19 April	
(para 44c).	surveillance: Transfer operations from the	2010, which establishes bluefin	
	fishing net to the	tuna quotas for	
	transport cage will be	vessels flying the	
	recorded by video camera, as required	national flag operating in	
	by paragraph 91 and	waters under	
	Annex 8 of ICCAT Rec.	national	
	19-04.	jurisdiction and	
		sets the methods	
		for their distribution and	
		implementation.	

2. Annual fishing capacity management plan (para 16-21)

The fishing capacity, represented by a fleet of 31 tuna purse seine vessels, is adapted to the quota allocated to Algeria, i.e. 1,650 t. Therefore, Algeria will not exceed its bluefin tuna fishing capacity.

The number of bluefin catching vessels will be enacted in accordance with the criteria established by the national regulations enforced.

Individual quotas are attributed in accordance with the national quota distribution criterion, which is established in the national regulation Ministerial Order of the 18 March 2015 which establishes bluefin fishing quotas for vessels flying the national flag and sets the methods for their distribution and implementation.

The list of vessels that should participate in the 2022 fishing campaign will be notified to the ICCAT Secretariat by the deadlines established in paragraph 50 of Recommendation 19-04.

3. Annual farming management plan (paras 12; 22-26), if appropriate

Algeria is not operating any bluefin tuna farming facilities in 2022.

4. Monitoring, control and inspection plan

a) Monitoring, control and inspection by CPC (para 12c)

A national inspection programme for all bluefin tuna fishing operations will be implemented for the 2022 campaign, in accordance with national legislation and the domestic regulation and the relevant provisions of ICCAT recommendations. This programme consists in carrying out in-port inspections on tuna vessels authorised to participate in the 2022 fishing campaign, before and after the campaign.

One controller / observer of the Fisheries Administration is embarked onboard each of the tuna purse seine vessels throughout the fishing season. The controllers / observers are responsible for monitoring fishing, transfer operations and verifying information and data on the fishing campaign. They will ensure compliance with ICCAT recommendations on bluefin tuna fishing. Each controller / observer are required to produce campaign reports at the end of the campaign.

The controllers / observers will remain in constant contact with the fisheries administration and communicate all information on fishing and transfer operations.

In addition, for the purposes of monitoring, the tuna vessels that are authorised to participate in the fishing campaign will be equipped with a VMS beacon which will be operational throughout the campaign. Transmission of VMS data is mandatory for all tuna vessels and must start 5 days before the authorisation period and will continue 5 days after the fishing campaign. The polling rate will be every hour in accordance with the latest relevant ICCAT Recommendation.

With regard to landing ports, tuna vessels flying the national flag are authorised to land bluefin tuna caught during the fishing campaign in the authorised ports only, i.e.: Port of Algiers, port of Annaba, port of Bejaïa, port of Cherchell, port of Oran, port of Ténès, port of Bouzedjar and the port of Beni Saf. An inspection of products to be landed by tuna purse seine vessels that have participated in the bluefin tuna fishing season, and all the onboard documents will be carried out by the relevant State institutions (Fisheries and Coast Guard). It is prohibited for foreign vessels to land bluefin tuna.

In accordance with the decision taken by the Commission at the annual meeting held in Dubrovnik, regarding the IMO number of fishing vessels on the ICCAT record, IMO number is a regulatory requirement of tuna vessels that will participate in the bluefin tuna fishing campaign.

b) Scheme of Joint International Inspection (paras 228-231)

Algeria has more than 15 tuna vessels that will participate in the 2022 live bluefin tuna fishing campaign.

It should be recalled that in the preparation of financial regulations for 2021, Algeria has initiated internal procedures with the Ministry of Finance to grant the necessary funds to hire an inspection vessel for the implementation of the joint international inspection programme.

The release of funds has been enabled for 2022. However, and in accordance with domestic legislation and regulations, the necessary public market procedures for the implementation to hire an inspection vessel entails important waiting times. In this regard, Algeria cannot hire an inspection vessel for the 2022 campaign.

In addition, 2020 and 2021 have been marked by the world health context due to the pandemic that has impacted and hindered considerably the steps taken to release the funding. Procedures need to be established, in particular regulatory procedures, to make the financial envelop available.

Therefore, Algeria will not operate an inspection vessel in 2022 for implementation of the joint international inspection programme.

It is important to note that within the context of international joint inspection, Algerian vessels undergo inspections by inspection vessels of the European Union and Tunisia. The results of each of these visits are taken into account to improve the national regulatory arrangements.

In addition, efforts have been made to participate with other CPCs in the ICCAT Joint Scheme of International Inspection.

In this context and in accordance with the provisions of paragraph 111 of Recommendation 19-04, Algeria has carried out a risk analysis of alternative measures, which can be summarised as follows:

As regards authorisation to fish, it should be noted that pursuant to regulations, bluefin tuna fishing is only authorised to those vessels carrying a fishing licenses, with individual quotas, issued by the Ministry of Fisheries and Fishery Resources.

As to monitoring of fishing campaigns, Algerian tuna purse seine vessels are monitored by VMS by the National Coast Guards Service and the Fisheries Administration.

Also, tuna purse seine fishing vessels that only participate in international waters carry out bluefin tuna fishing, inspected by European Union or Tunisian inspection vessels during each inspection campaign.

In addition, fishing administration inspectors onboard tuna vessels submit to the fisheries administration reports on monitoring of the fishing campaign and enquiries based on crosschecks of information are carried out in the case of potential non-compliance with the national regulation and ICCAT rules.

In addition, it should be noted that Algeria has strengthened compliance with regard to the fisheries through implementation of the legislative provisions transcribed in the new law 15-08 that regulates the fisheries and aquaculture and carries heavier sanctions and penalties including custodial sentences, depending on the type of infringement incurred.

Despite the efforts undertaken to commission an international inspection vessel, Algeria will not deploy for 2022, an international inspection vessel due to financial and regulatory constraints.

It should be noted that according to the provisions of ICCAT Recommendations, Algeria has commenced a process together with Tunisia to participate in the joint inspection programme, but it has not been possible to carry out the steps.

On account of the above, alternative measures have been implemented to ensure monitoring and control, i.e.

• Control and inspection prior to the bluefin tuna fishing season:

All tuna purse seiners are subject to inspections for the purpose of controlling fishing equipment, the relevant documents, in accordance with the Ministerial Decision of 19 April 2010, as amended and supplemented.

• *Control and monitoring during the fishing season:*

Permanent inspectors of the fisheries administration, are embarked onboard each tuna purse seiner, throughout the authorised bluefin tuna fishing period. Therefore, 100% coverage of tuna purse seiners is ensured, in accordance with the Ministerial Decision of 19 April 2010, as amended and supplemented.

These national inspectors, duly qualified to ensure application and compliance with ICCAT conservation and management measures, have been strengthened by broadening of their prerogatives and missions, in terms of monitoring and control, in accordance with the Ministerial Decision of 19 April 2010, as amended and supplemented. (Refer to page 1 of this fishing plan).

• Coordination of monitoring and control:

A unit responsible for monitoring and control, has been established by a Ministerial Decision. This unit carries out coordination with controller observers embarked onboard all the tuna purse seiners and constantly receives relevant information from the controller observers onboard all the purse seiners, in accordance with the Ministerial Decision of 19 April 2010, as amended and supplemented.

• Use of VMS:

Two bodies monitor the use of VMS data: the National Coast Guard Service and the ministerial unit referred to in point (iii). If failures are registered by the VMS onboard the vessels, the controller observers will transmit the positions regularly, in addition to the masters.

• Control and inspection on return of tuna purse seiners to ports of landing:

On return, all tuna purse seiners undergo an inspection in the designated ports by two control bodies i.e. the National Coast Guard Service and the fisheries inspectors. In addition, landing of bluefin tuna is only authorised in the ports designated for this purpose, in accordance with the Ministerial Decision of 19 April 2010, as amended and supplemented.

• Cross-checking of monitoring and control data and enquiries:

The information transmitted by the national controller observers, the monitoring unit, VMS are used to monitor and control fishing operations during the fishing season.

In addition to this, and on the return of the tuna vessels, all the reports submitted by the masters and the controller observers, as well as the documents are used, for the purpose of cross-checking the data and potentially improving the control for future fishing seasons.

• Strengthening of legislation and regulations promoting compliance with ICCAT requirements:

The provisions transcribed in Law 15-08, regulating fishing in Algeria, through strengthening of sanctions and penalties aim to ensure abidance by tuna purse seiners, and strict compliance of the relevant ICCAT provisions.

5. Others

Tuna vessel fleet		Flee	et (vessel	's)				Fisl	hing capac	ity	
Туре	Best catch rates defined by the SCRS in 2009 (t)	2008	2019	2020	2021	2022	2008	2019	2020	2021	2022
Purse seiner over 40m	70,7	0	0	0	0	0	0	0	0	0	0
Purse seiner between 24 and 40m	49,78	8	20	24	27	30	398,24	995,60	1194,72	1344,06	1493,4
Purse seiner less than 24m	33,68	0	2	2	1	1	33,68	67,36	67,36	33,68	33.68
Purse seine total fleet		8	22	26	28	31	398,24	1062,96	1262,08	1377,74	1527,08
Longliner over 40m	25	0	0	0	0	0	0	0,00	0,00	0,00	0,00
Longliner between 24 and 40m	5,68	1	0	0	0	0	5,68	0,00	0,00	0,00	0,00
Longliner less than 24m	5	1	0	0	0	0	5	0,00	0,00	0,00	
Total longline fleet		2	0	0	0	0	10,68	0,00	0,00	0,00	
Baitboat	19,8	0	0	0	0	0	0	0,00		0,00	
Handline	5	0	0	0	0	0	0	0		0,00	
Trawler	10	0	0	0	0	0	0	0		0,00	
Traps	130	0	0	0	0	0	0	0		0,00	
Small coastal vessels and baitboats from the Azores. Canary Islands and Madeira	NA	0	0	0	0	0	0	0		0,00	
Other (please specify)	5	0	0	0	0	0	0	0		0,00	
Total fleet/fishing capacity		10	22	26	28	31	408,92	1062,96	1262,08	1377,74	1527,08
Quota							1460,04	1446,00	1655,00	1655,00	1655,00
Percentage allocated for bycatch		0%	0.54%	0.30%	0.30%	0.30%	0	9	5	5	5
Adjusted quota (if applicable)							1460,04	1437,00	1650,00	1650,00	1650,0
Allowance for sports/recreational (if applicable)		0	0	0	0	0	0	0	0	0	0
Under/overcapacity							-1051,12	-365,04	-382,92	-267,26	-117,92

Note: The calculation of undercapacity is carried out using the following formula: (total fishing capacity + quota allocated to bycatch) – Adjusted quota (if applicable).

CHINA

Fishing Plan Year: 2022

1. Details of annual fishing plan for catching vessels and traps (paras 14-15)

1.1 Introduction

According to Recommendation 19-04/21-08, China was allocated 102 metric tons of BFT in the 2022 fishing season. China will dispatch two longline fishing vessels to conduct BFT fishing activities seasonally in the eastern Atlantic, as in the past several years.

The Fisheries Law (renewed by the Standing Committee of the National People's Congress in December 2013) and the Regulation on Management of Distant Water Fisheries (Document No. 2020-2, issued by the Ministry of Agriculture and Rural Affairs in April 2020) are the main national legislation to manage Chinese distant water fishing vessels conducting fishing activities on the high seas. In addition, the fisheries authority of China also issued the Regulation on VMS Management (Document No. 2019-22, issued by the General Office of the Ministry of Agriculture and Rural Affairs in January 2019) and the Regulation on the Implementation Guidance on the Management of National Observer Program in Distant Water Fisheries (Document No. 2016-72, issued by the General Office of the Ministry of Agriculture and Rural Affairs in January 2019 which respectively specify the stipulation of VMS and observer on China's distant water fishing vessels. In addition, the Ministry of Agriculture and Rural Affairs updated the ministerial-level document, namely Notification on Further Strictly Complying with Conservation and Management Measures Adopted by Tuna-RFMOs (Document No. 2019-01, issued by the General Office of Ministry of Agriculture and Rural Affairs in January 2019) which entered into force from 1 January 2019, which includes the main requirements contained in the ICCAT Recommendation 19-04, such as minimum size, observer coverage, VMS requirement, logbook requirement, fishing season and designated transhipment/landing port requirement and so on.

1.2 Details of fishing plan

China will dispatch two fishing vessels to catch BFT which are longliners. Both vessels will be allocated 50.5 metric tons; each vessel will hold one half of the 101 t, the other 1 t will be allocated for possible bycatch and discarded catch.

It is relatively simple to monitor and respect the quotas since only two fishing vessels share the limited quotas and they belong to one company. We could manage the quotas through the following ways:

Observer program: We implement 50% or above observer coverage for BFT fishing vessels which is higher than the requirement in Rec. 19-04/21-08. The observer must be familiar with the BFT recommendation and will record every day the accurate weight and number of BFT, including the weight for round fish and GG weight.

Catch report: We have daily\weekly\monthly BFT catch reports and we could cross-check the catch. The fishing vessel owner will be notified when 80% and 90% of the catch is reached, and the BFT fishing vessel must cease to fish and immediately leave the fishing ground when the quota is exhausted.

Logbook: The fishing vessel master must strictly and accurately fill in the logbook (both paper version and electronic version), including any other bycatch and incidental catch.

Landing/transshipment: Only in the designated port authorized by ICCAT can these vessels conduct landing or transshipment activities. China intends to use the port of Dakar in Senegal, Mindelo in Cabo Verde or Las Palmas in Spain. Chinese vessels will only be authorized to land E-BFT in these ports and that transshipments in port (in addition to at sea transshipments), are not allowed.

VMS requirement: We could monitor these vessels through our VMS platform and their positions could be polled whenever we need.

Catch documentation: Use the catch documentation system to check the quotas.

BFT bycatch is not allowed for any other fishing vessels which are not authorized to catch BFT. Our BFT fishing area is delimited by west of 10°W and north of 42°N, and no fishing vessels operate in the Mediterranean Sea which means no bycatch and small-scale BFT. However, we reserved 1 t for discarded catch just in case.

Training program: Each year we hold a training program for the fishing vessel owners and vessel masters, interpret the relevant recommendations and the main requirements, meanwhile, Rec.19-04/21-08 was translated into Chinese and distributed to them for better understanding and learning.

	ICCAT requirement (per Rec. 21- 08)	Explanation of CPC actions taken to implement	Relevant domestic laws or regulations (as applicable)	Note:
1	Catch recording and reporting (paras 74-88)	We distribute to every Chinese fishing vessel operating on the high seas the standardized logbook (both paper and electronic) and ask the master to fill it in timely and accurately. The BFT must be landed and transhipped at the designated port. The fishing vessel owner must report daily/weekly/monthly catch. We will issue the warning notice when the quota approaches 80% and 90% respectively of the total. When the quota is exhausted we will ask the fishing vessels to stop operations and leave the fishing ground immediately, then we will report the closure to the Secretariat at once.	 Regulation on Management of Distant Water Fisheries. Notification issued by the General Office of the Ministry of Agriculture and Rural Affairs on Further Strictly Complying with Conservation and Management Adopted by Tuna RFMOs. For example, Section 2, Logbook: Each tuna fishing vessel must file in the logbook and record truly all the catches including marine mammals. The bluefin tuna company must report its catches to the China Overseas Fisheries Association daily/weekly/monthly. 	
2	Fisheries openings (paras 28-32)	Usually, our vessels will start to fish at the end of September until the quotas are exhausted but usually stop before the end of the year given the very few limited quotas.	 Regulation on Management of Distant Water Fisheries. Notification issued by the General Office of the Ministry of Agriculture and Rural Affairs on Further Strictly Complying with Conservation and management Measures adopted by Tuna RFMOs. 	

	1	1	· · · · ·	
3	Minimum size (paras 33-35)	Through the observer program and logbook as well as the daily/weekly/monthly catch reports we could monitor the minimum size. Any catch under the minimum size must be released and recorded. We set the minimum size limit which corresponds to Rec. 19-04/21-08, and prohibit catching, retaining, transhipping, landing and selling BFT less than 30 kg or 115 cm; a maximum tolerance of 5% is authorized. Discarded catch is also counted against our quotas.	For example, Section 4:Fishing area and gearlimitationprohibition: the fishingseasons and fishing areain the Atlantic Oceanshall be from 1 Augustto 31 January next year,in the area delimited byWest of 10°W and Northof 42°N.1. RegulationonManagementofDistantWaterFisheries.2. RegulationonManagement.3. Notification issued bythe General Office ofthe MinistryofAgriculture and RuralAffairsAffairsonManagementManagementBeaueresAdopted byTuna RFMOs.Forexample,Section 5:Vesselstargeting BFTantic Ocean	
			follow the minimum size requirement.	
4	By-catch (para 37, including %)	Bycatch is not allowed for any other fishing vessels. Any vessels other than BFT fishing vessels are prohibited to catch, retain and tranship BFT. Any BFT caught by other vessels are not issued eBCD. All the bycatch must be discarded. These discarded BFT will be counted against China's BFT quota and these data will be reported to ICCAT. And we allocate 1 t for this kind of discarded bycatch.	size requirement. 1. Regulation on Management of Distant Water Fisheries. 2. Regulation on the Implementation of National Observer Management, which stipulated that tuna fishing vessels are obliged to receive national Observers according to tuna- RFMOs requirements. 3. Notification issued by the General Office of the Ministry of Agriculture and Rural	

	[
			Affairs on Further Strictly Complying with Conservation and Management Measures Adopted by Tuna-RFMOs.
			For example, Section 3: Fishing quota: tuna fishing vessel is not allowed to catch if no quota is allocated.
5	Recreational and sports fisheries (paras 38-46)	Not applicable as we do not have such fishery.	Not applicable as we do not have such fishery.
6	Transhipment (paras 89-94)	Bluefin tuna fishing vessel shall only tranship and/or land bluefin tuna catches in the designated ports. Transhipment at sea is not allowed for BFT fishing vessel.	 Regulation on Management of Distant Water Fisheries. Notification issued by the General Office of Ministry of Agriculture and Rural Affairs on Further Strictly Complying with Conservation and Management Measures Adopted by Tuna-RFMOs. For example: Section 7: transhipment: Tuna longline fishing vessels targeting Atlantic BFT is only allowed to conduct transhipment at the designated port in accordance with relevant ICCAT requirement.
7	VMS (paras 218-224)	The VMS could be reported to the Secretariat directly and we will also poll the vessel position from our VMS platform. From our platform we could monitor and poll 24 positions per day, once every one hour which is higher than the ICCAT requirement.	1. Regulation on Management of Distant Water Fisheries. 2. 2. Regulation on Management of VMS, which stipulates vessels must report their position once every hour. 3. Notification issued by the General Office of the Ministry Agriculture and Rural Affairs on

8	CPC observers programme (paras 95-100)	Usually, we will implement 50% or above observer coverage which is	StrictlyComplyingwith Conservation andManagementMeasuresAdoptedbyTuna-RFMOs.1)RegulationOnManagementOfDistantFisheries.	
		higher than 20% for longliners stipulated in Rec. 19-04/21-08.	2) Regulation on the Implementation Guidance on the Management of National Observer, which stipulates that tuna fishing vessels are obliged to receive national observers according to tuna- RFMOs requirements.	
			 Notification issued by the General Office of the Ministry of Agriculture and Rural Affairs on Further Strictly Complying with Conservation and Management Measures Adopted by Tuna-RFMOs. 	
9	Regional observers programme (paras 101-107)	Not applicable as we do not have any purse seiners. Neither do we have caging or farming activities.	Not applicable as we do not have any purse seiners. Neither do we have caging or farming activities.	
	Other requirements, such as: tagging programme (para 44) etc.	Each BFT will have a tag with a unique number.	Based on China's Fisheries Law, the competent Chinese fishery authority has notified the relevant company of such ICCAT requirement on BFT.	

2. Annual fishing capacity management plan (paras 16-21)

Please see the attachment.

3. Annual farming management plan (paras 12; 22-26), as applicable

Not applicable as China has no BFT farming.

4. Monitoring, control and inspection plan

a) CPC's monitoring, control and inspection (para 12 c)

*Observer progr*am: We implement 50% or above observer coverage for BFT fishing vessels. The observer must be familiar with the BFT recommendation and will record every day the accurate weight and number of BFT, including the weight for round fish and GG weight.

Catch report: We have daily\weekly\monthly BFT catch reports and we could cross-check the catch. The fishing vessel owner will be notified when 80% and 90% of the catch is reached, and the BFT fishing vessel must cease to fish and immediately leave the fishing ground when the quota is exhausted.

Logbook: The fishing vessel master must strictly and accurately fill in the logbook (both paper version and electronic version), including any other bycatch and incidental catch.

Landing/transshipment: Only in the designated port authorized by ICCAT can these vessels conduct landing or transshipment activities. China intends to use the port of Dakar in Senegal, Mindelo in Cabo Verde or Las Palmas in Spain. Chinese vessels will only be authorized to land E-BFT in these ports and that transshipments in port (in addition to at sea transshipments), are not allowed.

VMS requirement: The VMS could be reported to the Secretariat directly at least every two hours and we will also poll the vessel position from our VMS platform. From our platform we could monitor and poll 24 positions per day, once every one hour.

Catch documentation: Use the catch documentation system to check the quotas.

These vessels can only conduct landing or transhipment activities in the designated port authorised by ICCAT. China will use the port on the ICCAT BFT authorised port list. The vessels are required to follow the regulation set by the port CPC.

b) Joint Scheme of International Inspection (paras 228-231)

Not applicable as China has only two BFT fishing vessels.

5. Others

Not applicable as China has no such research projects.

Tuna vessel fleet		Fishi	ng fleet					i	Fishing Ca	pacity	
Туре	Best catch rates defined by the SCRS in 2009 (t)	2008	2019	2020	2021	2022	2008	2019	2020	2021	2022
Purse seiner over 40m	70.7										
Purse seiner between 24 and 40m	49.78										
Purse seiner less than 24m	33.68										
Purse seine total fleet											
Longliner over 40m	25	4	2	2	2	2	100	50	50	50	50
Longliner between 24 and 40m	5.68										
Longliner less than 24m	5										
Total longline fleet		4	2	2	2	2	100	50	50	50	50
Baitboat	19.8										
Handline	5										
Trawler	10										
Тгар	130										
Small coastal vessels and baitboats from the Azores, Canary Islands and Madeira	N/A										
Other (please specify)	5										
Total fleet/fishing capacity		4	2	2	2	2	100	50	50	50	50
Quota							63.55	90	102*	102*	102*
Percentage allocated to by-catch									0.98% (1t)	0.98% (1t)	0.98% (1t)
Adjusted quota (if applicable)									101	101	101
Allowance for sports/recreational (if applicable)											
Under/ overcapacity							36.4	-40	-51	-51	-51

* A 1 ton quota is set aside for incidental by-catch.

EGYPT

Fishing Plan Year: 2022

a) Details of annual fishing plan for catching vessels and traps (para 16-17)

In accordance with the fishing allocations adopted by ICCAT during the 27th Regular Meeting of the Commission which was held online due to the COVID-19 pandemic, the allocated quota for Egypt for the 2022 fishing season is 330 t. In accordance with para 37 (Rec. 21-08), the adjusted quota will be 326.7 t on the basis of 1% bycatch allocation. The Egyptian fishing vessels catching bluefin tuna in the Mediterranean Sea are purse seiner (P.S.). All Egyptian vessels targeting BFT are equipped with a VMS system and are required to transmit on an hourly basis.

The General Authority for Fish Resources Development (GAFRD) is the Egyptian authority in Egypt which enforces the ministerial resolutions related to Egyptian fishermen. Three P.S. vessels are authorised to fish for MED BFT. GAFRD will licence P.S. to catch BFT for the 2022 fishing season which starts on 26 May 2022 and ends on 1 July 2022, in accordance with ICCAT Rec. 21-08.

In the case of non-compliance with the Egyptian resolutions or any of ICCAT Recommendations by the fishing vessel, the penal code will be applied, and the vessel will not be allowed to work in the bluefin tuna fishery for the next season, and in case of repetition of non-compliance, this vessel will be banned from the bluefin tuna fisheries.

	ICCAT requirement (per Rec. 21-08)	Explanation of CPC actions taken to implement	Relevant domestic laws or regulations (as applicable)	Note:
1	Catch recording and reporting (paras 74- 88)	The master of the catching vessels records all information in the logbooks according to the requirements set in Rec 21-08, to be submitted to GAFRD for verification using available inspection reports, regional and national observers' reports, in addition to recording and reporting obligations laid down by relevant ICCAT Recommendations.	Resolution Number (121) for the year 2022, Article (8)	
2	Fisheries openings (paras 28-32)	The authorized period for fishing bluefin is from 26 May 2022 – 1 July 2022. In accordance with paragraph 28 of Recommendation 21-08, Egypt may possibly extend its fishing period in the event of bad weather conditions during the authorized fishing period. The fishing season may be extended up to 10 days based on operators' request, due to bad weather conditions. Moreover, the closed season for bluefin tuna fisheries will be announced by the Fisheries Agency once the allowed quota is caught even during the authorized fishing period. No coastal recreational, sport fisheries will be allowed.	Resolution Number (121) for the year 2022, Article (3)	

0	Minimum	Descriptions on the state of	Desclution
3	Minimum size (paras 33-35)	Provisions regulating minimum size laid down by the relevant ICCAT Recommendation 21-08 shall be strictly implemented.	Resolution Number (121) for the year 2022, Article (4)
		National observer / inspector on board shall ensure the full commitment of the minimum size in accordance with the relevant ICCAT Rec. 21-08 during the season.	
		Regulations prohibit catching, retaining onboard, transhipping, transferring, landing, storing, selling, displaying or offering for sale bluefin tuna weighing less than 30 kg or with a fork length of less than 115 cm.	
		Incidental catch of max. 5% of BFT weighting (8 to 30 kg) or fork length 75 to 115 cm may be authorized.	
		All live undersized BFT must be released into the sea and dead BFT should be reported and deducted from the quota.	
4	By-catch (para 37, including %)	Egypt allocated a specific quota for BFT bycatch, 1% of the total allowable quota yearly, on the basis that there was not any bycatch recorded in 2021. 1% of total allowable quota (3.3 ton) will be set aside for by catch.	Resolution Number (121) for the year 2022, Article (5)
		All bycatch shall not exceed 20% of the total catch on board at the end of each fishing trip. Those quantities as bycatches shall be calculated in relation with the total catches on board (in weight or number of specimens).	
		Vessels not fishing actively for bluefin tuna are monitored by our national inspectors in landing ports to count any bycatches of BFT (if any) in order to ensure implementation of ICCAT Rec. 21-08.	
		All our inspectors in landing ports have been instructed to monitor and report any bycatch of BFT throughout the year.	
		Egypt does not have any discards for bluefin tuna, as most of the purse seiners in Egypt are less than 24 m vessels working in our near shore so there is no chance to catch bluefin tuna (BFT), only the authorized	

9	Regional observers programme (paras 101-107)	All BFT vessels, fishing actively in 2022 fishing season have to be covered (100%) by two observers (one national observer and one ICCAT ROP Observer).	
8	CPC observers programme (Paras 95-100)	One of national observers of fisheries specialists will inspect the fishing operations on board during the fishing operations for monitoring the catch, recording the required data and ensuring the compliance of the fishing vessel with the ICCAT Recommendations and GAFRD resolutions. The permanent observer in port is assigned to follow up the landed catches (if any) and reviewing the onboard observers reports.	Resolution Number (121) for the year 2022, Article (14)
7	VMS (paras 218-224)	All authorized BFT vessels fishing actively in the 2022 fishing season, shall be equipped with a fulltime operational satellite tracking device (vessel monitoring system, VMS) onboard, as required by GAFRD, to be transmitted every 1 hour as minimum requirement.	Resolution Number (121) for the year 2022, Article (16)
6	(paras 38-46) Transhipment (paras 89-94)	Transhipment at sea is completely prohibited.	for the year 2022, Article (6) Resolution Number (121) for the year 2022, Article (12)
5	Recreational and sports fisheries	The amount of bycatch discarded whether alive or dead in status should be reported to GAFRD immediately, and these data will be reported to ICCAT. All quantities of BFT bycatch shall be landed only at the designated ports No coastal recreational, sport fisheries are allowed.	Resolution Number (121)
		seiners is less than 2% and there was no record for BFT in the report. Egypt shall submit its bycatch report by the end of the year declaring all BFT bycatches (if any) which must be deducted from the specified bycatch quota of the year.	
		vessels targeting the BFT are allowed to work in deep water to catch BFT. Moreover, Egypt in collaboration with FAO (EastMed-project) conducted a study to assess the discards in the Mediterranean, the study shows that the percentage of discards for purse	

10	Other	requirements,	Egypt is not involved in the tagging	
	such as:		programme.	
	tagging p	orogramme		
	(para 44)) etc.		

The designated ports for BFT landing through form CP24 are Alexandria commercial port platform and El-Meadia fishing port platform.

2. Annual fishing capacity management plan (paras 16-21)

The GAFRD will allocate to each P.S. an individual quota and it will ensure that its fishing capacity is commensurate with its allocated quota according to Recommendation 21-08.

3. Annual farming management plan (paras 12; 22-26), as applicable

No farming activities will take place in 2022.

4. Monitoring, control and inspection plan

a) CPC's monitoring, control and inspection (para 12 c)

For the national vessels, full inspection coverage shall be ensured during the 2022 bluefin tuna fishing season by GAFRD's inspectors. The inspection will include all the activities that will be conducted during the fishing season, i.e., fishing, transfer, caging, and landing if any. The national observer covers all fishing activities through the complete fishing period.

All catching vessels are crosschecked as they maintain and submit daily information from logbooks by electronic or any other effective means to GAFRD and in case of landing, all landed catches are weighed and are inspected based on a risk assessment system involving quota, fleet size and fishing effort by national inspectors.

All vessels shall be equipped and monitored with an operational Vessel Monitoring System (VMS) to be transmitted every 1 hour as minimum requirement. GAFRD submit weekly reports including information such as date, time, location (latitude, longitude), weight and number of BFT caught in the area covered by the plan, including releases and discards of dead fish.

b) Joint Scheme of International Inspection (para 228-231)

Egypt has not been involved in an international inspection plan up till now.

INTERSESSIONAL MEETING OF PANEL 2 – ONLINE, MARCH 2022

Tuna vessel fleet	Fleet (vessels)													Fishing capacity																	
Туре	Best catch rates defined by the SCRS in 2009 (t)	2008	2009	2010	2011	2012	2013	2014	2015	2016	2017	2018	2019	2020	2021	2022	2008	2009	2010	2011	2012	2013	2014	2015	2016	2017	2018	2019	2020	2021	2022
Purse seiner over 40m	70.7																														
Purse seiner between 24 and 40m	49.78	0	0	0	0	0	1	1	1	1	1	1	1	1	1	3	0	0	0	0	0	50	50	50	50	49.78	49.78	49.78	49.78	49.78	149.34
Purse seiner less than 24m	33.68	0	0	0	1	1	1	1	1	1	1	0	1	1	0	0	0	0	0	34	34	34	34	34	34	33.7	0	33.68	33.68	0	0
Purse seine total fleet		0	0	0	1	1	2	2	2	2	2	1	2	2	1	3	0	0	0	34	34	84	84	84	84	83.46	49.78	83.46	83.46	49.78	149.34
Longliner over 40m	25																														
Longliner between 24 and 40m	5.68																														
Longliner less than 24m	5																														
Total longline fleet																															
Baitboat	19.8																														
Handline	5																														
Trawler	10																														
Trap	130																														
Small coastal vessels and baitboats from the Azores, Canary Islands and Madeira	N/A																														
Other (please specify)	5																														
Total fleet/fishing capacity		0	0	0	1	1	2	2	2	2	2	1	2		1	3	0	0	0	34	34	84	84	84	84	83.46	49.78	83.46	83.46	49.78	149.34
Quota																	0	50	33	65	65	77	77	79	100	113.67	181	266	330	330	330
Percentage allocated to by- catch																														1%	1%
Adjusted quota (if applicable)																										123.67			326.7	326.7.1	326.71
Allowance for sports/recreation al (if applicable)																															
Under/ overcapacity																				-31	-31	+7	+7	+5	-16	-40.21	-131.22	-182.54	-243. 24	-276.92	-177.36

¹ 3.3 ton is set aside for bycatch.

EUROPEAN UNION (EU)

Fishing Plan Year: 2022

Introduction

The European Union hereby provides its Fishing, Inspection and Capacity Management plans and its Farming Management plan for Eastern Bluefin tuna (E-BFT) for 2022.

The eight EU Member States actively fishing Bluefin tuna are Croatia, Cyprus, France, Greece, Italy, Malta, Portugal and Spain. These EU Member States fish with a range of fishing gears, with the majority of the quotas being attributed to the purse seine and trap sectors. However, significant catches are also made by longline vessels and more artisanal sectors, such as the bait-boats, hand-lines and pelagic trawlers, in both the Atlantic and Mediterranean Sea. The eight EU Member States also cooperate to implement a Joint Deployment Plan of inspections means, in coordination with the European Commission and the European Fisheries Control Agency (EFCA).

The European Union adopted Council Regulation (EC) No 302/2009 on 6 April 2009 transposing into EU Law ICCAT Recommendation [08-05] to establish a Multiannual Recovery Plan for Bluefin tuna in the Eastern Atlantic and the Mediterranean. Following ICCAT Recommendation [10-04] amending ICCAT Recommendation [08-05], adopted at the 2010 ICCAT Annual Meeting in Paris, the EU has amended Council Regulation (EC) 302/2009 transposing ICCAT Recommendation [10-04] into EU law. In 2014, the EU transposed the amendments of the recovery plan, which took place under ICCAT Recommendation [13-07]. Regulation (EU) 544/2014 transposed these additional measures into EU law. Finally, the EU adopted Regulation (EU) 2016/1627 of the European Parliament and of the Council on 14 September 2016 transposing ICCAT Recommendation [18-02] replaced by Recommendation [19-04]. The EU is currently working in the full transposition of the Recommendation [21-08]. In the meantime, and pursuant to Article 216(2) of the Treaty on the Functioning of the European Union, international agreements concluded by the Union are binding upon the institutions of the Union and on its Member States. In these circumstances, Member States are bound to take necessary direct measures designed to ensure compliance with ICCAT Recommendations, and in particular Recommendation [21-08].

Details of annual fishing plan for catching vessels and traps (para 16-17)

In 2022, the EU will implement the provisions of Recommendation [21-08].

In accordance with the current Total Allowable Catch (TAC) provided for under Recommendation 21-08, and following the transfer to the United Kingdom, the quota for the EU in 2022 will be 19,411.60 t. In accordance with paragraph 7 of Recommendation 21-08, the EU has the intention to request to transfer a maximum of 5% of its 2021 quota to 2022. In 2020, the underharvest for the EU was of 325.97 t, which is less than the maximum allowed 5% provided in Rec 19-04. Therefore, the EU could carry over 325.97 t to 2022. The decision to make effective this transfer as well as the exact quantities will be communicated at a later stage.

The EU has drawn up the annual Fishing plan identifying catching vessels over 24 meters and their associated individual quotas. All purse seine vessels over 24 meters are allocated an individual vessel quota superior to the SCRS catch rates as adopted by the ICCAT Commission for estimating fleet capacity.

The EU will authorise 'catching vessels' and 'other' vessels', and will continue to submit the lists of authorised vessels that will participate in the fishery in 2022 in accordance with the reporting deadlines laid down under paragraph 52 of the Rec. [21-08].

¹ Regulation (EU) 2019/833 of the European Parliament and of the Council of 20 May 2019 laying down conservation and enforcement measures applicable in the Regulatory Area of the Northwest Atlantic Fisheries Organisation, amending Regulation (EU) 2016/1627 and repealing Council Regulations (EC) No. 2115/2005 and (EC) No 1386/2007 (hereinafter: Regulation (EU) No. 2019/833).

Tuna Vessel Fleet	2022							
Туре	Fleet (No. vessels)	Quota allocated (t)						
Purse seiner over 40m	31	6104,84						
Purse seiner between 24 and 40m	33	4327,93						
Purse seiners less than 24m	5	220,53						
Total Purse Seine fleet	69	10653,30						
Longliner over 40m	0	0,00						
Longliner between 24 and 40m	4	46,10						
Longliner less than 24m	192	1672,71						
Total longline fleet	196	1718,81						
Baitboat	74	1322,40						
Handline	60	256,00						
Trawler	57	401,00						
Trap	13	2260,21						
Small scale ³	1041	1759,60						
Other	74	271,00						
Total fleet/fishing allocation	1584	18642,33						
Quota		19411,60						
Recreational		135,95						
By-catch reserve		633,32						
Adjusted quota (if applicable)		18642,33						
Under-capacity (t)		0,00						

Following the provision in para 80 of Recommendation [21-08], the list of designated ports is provided in annex to this plan. The EU hereby submits a complementary Inspection plan covering all Bluefin tuna fisheries and capable of addressing effectively the control requirements of the fishery.

The EU undertakes real-time monitoring of the Bluefin tuna fishery and is committed to take the necessary measures to ensure full respect of ICCAT Recommendation concerning the management of E-BFT fisheries, including Recommendations [21-08], [06-07], [18-13], [18-12] and [18-10].

The table below summarises the actions taken to implement the requirements of ICCAT Rec. [21-08] as well as the relevant domestic laws or regulations when applicable.

 $^{^{\}rm 2}$ The EU fishing plan shows the number and length category of vessels that will be authorized by EU in 2022 and the quota allocated to them.

³ A sectorial quota has been allocated to the small-scale coastal vessels in accordance with para 17 of Recommendation [21-08].

	ICCAT requirement	Explanation of CPC actions taken	Relevant domestic laws or	Note:
1	(per Rec. 21-08) Catch recording and reporting (paras 74-88)	to implement Purse seine vessels, vessels over 24 meters and traps shall send daily reports to their flag Member State administration. Weekly reports for all vessels are sent by Member States to the European Commission, which transmits them to the ICCAT Secretariat. In 2022, all vessels authorized to fish for BFT independently of the length shall record their catches in a logbook.	regulations (as applicable) Regulation (EU) 2016/1627 ⁴ Section 2 Article 25 "Recording Requirements" "Catches", Article 26 "Catch reports sent by masters and trap operators", Article 27 "Weekly and monthly catch reports sent by the Member States", Article 28 "Information on quota exhaustion" Article 29 "Yearly reporting of catches by the Member States".	All catch reports are recorded at EU level, and cross-checked with authorizations, individual quotas, national quotas and JFO quotas (when relevant). In accordance with Art. 14 of Council Regulation (EC) No 1224/2009 ⁵ all EU fishing vessels above 10 m have to be equipped with a bound logbook with chronologically numbered pages. For fishing vessels over 12m, an electronic logbook is required. Additional requirements set up by ICCAT are covered by Art. 25 and Annex II of Regulation (EU) No 2016/1627.
2	Fisheries openings (paras 28-32)	The fishing seasons applicable to the EU fleets in all Member States concerned are in line with the seasons established by ICCAT Rec. [21-08]. Art 11 and Art 12 of Regulation (EU) No 2016/1627 transpose them into EU law. According to Article 35 of Regulation (EC) No 1224/2009 of 20 November 2009, Member States shall inform the Commission as soon as the BFT quota is exhausted. In addition, under Regulation (EU) 2016/1627, Member States shall inform the Commission when the BFT quota allocated to a gear group referred to in Article 11 or Article 12 of this Regulation or to a JFO or to a purse seiner is deemed to be exhausted. A special reporting and alert system is in place to verify at EU level the quota used in each Member State for each fleet.	Regulation (EU) 2016/1627 Chapter III "Technical measures", Section 1 "Fishing seasons", Article 11 "Longliners, purse seiners, pelagic trawlers, traps and sport and recreational fisheries" Article 12 "Baitboats and trolling boats"	According to provisions in Recommendation [21-08], fishing seasons will be as follows: Fishing season for purse seine vessels will be from 26 May to 1 July. By derogation, the fishing season for purse seiner will be extended until 15 July in the Adriatic Sea. Within the EUs Specific Control and Inspection Programme, inspection missions focus on the verification of the respect of the fishing seasons. In accordance with paragraph 29 of Recommendation [21-08], EU may extend its fishing period for the affected vessels for the equivalent number of lost days up to a maximum of 10 days in case of wind speeds

 ⁴ Regulation (EU) 2016/1627 of the European Parliament and of the Council of 14 September 2016 on a multiannual recovery plan for Bluefin tuna in the eastern Atlantic and the Mediterranean amended by Regulation (EU) 2019/833.
 ⁵ Council Regulation (EC) No 1224/2009 of 20 November 2009 establishing a Union control system for ensuring compliance with the rules of the common fisheries policy.

				reaching 5 or more on the Beaufort scale. Assessment of the length of the bad
				weather conditions for the purpose of the extension will be based on VMS reports evidencing the day/s that the vessel/s have been inactive; in the case of JFOs, evidence of
				concurrent inactivity of all the vessel members of the
3	Minimum size (paras 33-35)	According to Art. 15 of Regulation (EU) 2016/1627, incidental catches of a maximum 5 % of Bluefin tuna weighing between 8 and 30 kg or with a fork length between 75 and 115 cm are allowed for all catching vessels and traps fishing actively for Bluefin tuna. These catches are subject to logbook entry, designated port and prior arrival notification requirements, and shall be deducted from the quota. Art. 15 of Regulation EU No 1380/2013 ⁶ establishes a general landing obligation across the EU. Where a derogation to this Regulation is granted in accordance with Article 15.2 and in line with international obligations, this is provided for by Commission Delegated Regulation (EU) 2015/987.	Regulation (EU) 2016/1627 Chapter III "Technical measures", Section 2 "Minimum conservation reference size, incidental catch, by-catch", Article 14 "Minimum conservation reference size" Article 15 " Incidental catches" and Annex I of the same Regulation "specific conditions applicable to the fisheries referred to in Article 14(2).	JFO is to be proven. For the implementation of the derogation to the Minimum size set up by Article 14(2) of Regulation (EU) 2016/1627, Article 17 of Council Regulation (EU) 2022/109 ⁸ of 27 January 2022 and Annex VI, sets fishing, farming and fattening capacity limitations for BFT by fixing yearly the number of vessels per Member State concerned, including the maximum number of vessels allowed to fish actively for bluefin tuna between 8 kg/75 cm and 30 kg/115 in the eastern Atlantic and the Mediterranean Sea, as well as in the Adriatic for farming purposes. Compliance with capacity limitation provisions is monitored in the context of the JDP (Joint Deployment plan) (see 3.2.2.). A tolerance of a maximum of 7% weight for specimens with a minimum size of 6.4 or 66 cm caught for farming purposes by PS operating in the Adriatic Sea.

⁶ Regulation (EU) No 1380/2013 of the European Parliament and of the Council of 11 December 2013 on the Common Fisheries Policy. ⁷ Commission Delegated Regulation (EU) 2015/98 of 18 November 2014 on the implementation of the Union's international obligations, as referred to in Article 15(2) of Regulation (EU) No. 1380/2013 of the European Parliament and of the Council, under the International Convention for the Conservation of Atlantic Tunas and the Convention on Future Multilateral Cooperation in the Northwest Atlantic Fisheries, amended by Commission delegated Regulations (EU) 2016/171, (EU) 2017/1352, (EU) 2018/191 and (EU) 2019/2020.

⁸ Council Regulation (EU) 2022/109 of 27 January 2022 fixing for 2022 the fishing opportunities for certain fish stocks and groups of fish stocks, applicable in Union waters and, for Union fishing vessels, in certain non-Union waters.

	1		[· · · · · · · · · · · · · · · · · · ·
4	By-catch (para 37, including %)	In accordance with ICCAT measures, the EU deducts all dead fish caught as by-catch from its quota. As every year, for Member States without a quota, the EU reserves part of its quota in Annex ID of Council Regulation (EU) 2022/109 of 27 January 2022. A quota of 633.32 t allocated to by-catch has been included in the EU fishing plan provided to ICCAT. In 2020 and 2021, the level of by-catches from the EU vessels amounted 444 t and 454 t respectively, far below the quota allocated in 2022. Additionally, the EU Member States also do transfer of quotas to cover the by-catches, should there be a need to.	Regulation (EU) 2016/1627 Chapter III "Technical measures", Section 2 "Minimum conservation reference size, incidental catch, by-catch", Article 16 "By-catch"	A by-catch quota for accidental catches by EU Member States without a BFT quota is provided in Annex ID of Council Regulation (EU) 2022/109 of 27 January 2022. Catching vessels not fishing actively bluefin tuna shall not retain on board bluefin tuna exceeding 20 % of the total catch by weight or number of specimens, compared to tuna and tuna-like species. For small-scale coastal vessels, the amount of by-catch may be calculated on an annual basis. Any by-catch in excess of the 20% of the total catches on board at the end of each fishing trip shall be released alive whenever possible. Commission Delegated Regulation (EU) 2015/98 regulates under which circumstances BFT may be released or discarded within the EU Regulation (EU) 404/2011 ⁹ provides that discards shall be recorded in the logbook. All by-catches discarded or retained on-board are counted against the quota.
5	Recreational and sports fisheries (paras 38-46)	Recreational and sport fisheries are managed in different ways across the EU from a total ban of these activities to a catch and release or a maximum catch per vessel and day. In any case, dead catches from sport and recreational fisheries are counted against the quota. In this regard, a quota has been allocated for sport and recreational fisheries in the 2022 fishing plan. Furthermore, in the context of its Joint Deployment Plan, the EU conducts a series of inspections	Regulation (EU) 2016/1627 Chapter IV "Sport and Recreational Fisheries", Article 19 "Sport and Recreational Fisheries"	Under Art. 19 of Regulation (EU) 2016/1627 each EU Member State is obliged to record catch data, including weight and length of each BFT caught during sport and recreational fishing and communicate the data for the preceding year to the European Commission by 30 June of each year. The EU Commission forwards that information to the SCRS.

⁹ Commission Implementing Regulation (EU) No 404/2011 of 8 April 2011 laying down detailed rules for the implementation of Council Regulation (EC) No. 1224/2009 establishing a community control system for ensuring compliance with the rules of the Common Fisheries Policy.

		targeting sport and recreational activities, based on minimum benchmarks established based on a risk assessment procedure. Finally, in addition to these common activities, each Member States also conducts programs of inspections, targeting sport and recreational fisheries. The European Commission through verification missions assesses these programs.		According to Article 4(8) of Commission Delegated Regulation (EU) 2015/98, the limit of one fish per vessel per day shall apply for all recreational vessels. Art. 19(4) of Regulation (EU) 2016/1627 stipulates that the marketing of bluefin tuna caught during sport and recreational fishing shall be prohibited.
6	Transhipment (paras 89-94)	Transhipments at sea are prohibited. Land inspections in the context of the Joint Deployment Plan also cover transhipments.	Regulation (EU) 2016/1627 SECTION 3" Landings and transhipments", Article 32 "Transhipment"	Art. 32 of Regulation (EU) 2016/1627 prohibits all transhipments at sea in the Convention area. Fishing vessels can only tranship BFT catches in designated ports. Full inspection coverage is ensured during all transhipment times and at all transhipment places.
7	VMS (paras 218-224)	The team responsible within the European Commission for catch reporting and satellite Vessel Monitoring System (VMS) monitors in real time the VMS submissions. To this end, a special IT system is in place. All vessels are continually monitored by VMS and any interruption in the transmission of VMS data will immediately be followed up with the Member State concerned.	According to EU Regulation (EC) No 1224/2009 of 20 November 2009, Article 9 "Vessel Monitoring system", all EU vessels over 12 meters are equipped with a VMS. By Article 49 Regulation (EU) 2016/1627 this obligation was extended to all BFT tug and towing vessels irrespective of their length. Pursuant to Article 216(2) of the Treaty on the Functioning of the European Union, Member States are bound to take necessary direct measures designed to ensure compliance with ICCAT Recommendations by their vessels and, as appropriate, their nationals.	EU also follows the additional provisions set up ICCAT Recommendation [18-10]. VMS messages from the fishing vessels flying their flag are forwarded to the European Commission at least once every one hour for purse seine vessels and once every two hours for other vessels. Notwithstanding the above, all towing vessels used to transport live bluefin tuna shall, irrespective of their length, install and operate a VMS, in accordance with Rec. 18- 10, and transmit messages at least once every hour. A specific IT system is in place to ensure the implementation of this obligation at EU level.
8	CPC observers programme (paras 95-100)	Masters of any fishing vessel holding a European licence for E-BFT pelagic trawler, long liner, bait-boat and traps as well as masters of towing vessels receive national observers according to measures set up by Regulation (EU) 2016/1627.	Regulation (EU) 2016/1627 Section 6 "Monitoring and surveillance", Article 50 "National observer programme"	Article 50 of Regulation (EU) 2016/1627 "National observer programme" establishes the minimum levels of national observer coverage and describes the tasks to be performed by national observers. The

				minimum national observer coverages in vessels other than purse
				seiners are established in accordance with para 95 of Rec. 21-08. EU Member States also ensure a representative
				temporal and spatial presence of national observers on their vessels and traps to ensure that the European Commission
				receives adequate and appropriate data and information on catch, effort and other scientific and management aspects,
				taking into account characteristics of the fleets and fisheries. The implementation of these provisions is ensured
				through the Data Collection Framework.
9	Regional observers	The EU ensures 100% coverage	Regulation (EU) 2016/1627	
	programme	of all purse seine vessels and for all caging and harvesting	Section 6 "Monitoring and surveillance",	
	(paras 101-107)	activities. As in previous years, replies to all the cases	Article 51 "ICCAT Regional Observer Programme".	
		highlighted by ROs will be duly	Observer Programme .	
		provided to the ICCAT Secretariat.		
10	Tagging	In accordance with ICCAT	Art. 5 of (EU) Reg.	EU also follows the
	programme (para 44)	provisions, the use of tags is authorised only upon request	640/2010.	additional provisions set up at ICCAT level by para
	(para 44)	and when the accumulated		5d of ICCAT
		catch amounts are within Member States' quotes or catch		Recommendation [20-08].
		Member States' quotas or catch limits for each management		
		year, including, where appropriate, individual quotas		
		allocated to catching vessels or		
		traps. A summary of any tagging		
		programs implemented by MS is sent to ICCAT.		
		Up to 175 ¹⁰ sport/recreational vessels will conduct catch-and-		Sport or recreational vessels intending to
		release activities in the context		conduct catch-and-release
		of scientific projects of Marine Institutes integrated in		activities from 1 July to mid-November, in the
		scientific programmes. The		context of scientific
		activity is expected to run from 1 July to mid-November10 in the		projects of Marine Institutes integrated in
		areas around Ireland,		scientific programmes shell
1 1		Skagerrak, Kattegat and the		be authorised. Fitting and

 $^{^{\}rm 10}$ The number and period is subject to revision according to the level of funding and weather conditions.

		system will be a
	The objective of the project will	requirement of the
	be to study the horizontal and	authorisation.
	vertical distribution and stock	
	composition of the Bluefin tuna,	National Control
	to define periods of residency	Authorities would monitor
	and philopatry, and to	the activities of these
	understand overlap between	vessels both at sea and at
	fishing activity and tuna spatial	landing to ensure
	distribution as well as	compliance with National
		-
	behaviour of tuna over periods	and EU Regulations.
	of months, its migration	
	patterns, population ecology,	Tagging will be operated by
	genetic specificities and its role	staff of Marine Institutes or
	in the ecosystem as a predator.	by recreational fishing
	Researchers will report about	vessel operators. The
	their activities in accordance	method to collect data is to
	the provisions applicable for	tag a number of bluefin
	this in ICCAT. The data	tunas with different types
	collection will be consistent	of tags: pop-up satellite
	with the ICCAT GBYP research	tags, acoustic tags,
	programme, and will be	accelerometer tags, camera
	communicated to and discussed	tags and ICCAT's ordinary
	with ICCAT as necessary.	tags (Floy tags). The tags
		are designed to collect a
		series of complementary
		data. Operators concerned
		will be trained in tagging.
		win be trained in tagging.
		Any person authorised to
		target bluefin tuna in a
		catch-tag-release fishery
		shall not retain on board,
		tranship, transfer, tow,
		land, transport, store or sell bluefin tuna.
		sell bluefin tuna.
		Any bluefin tuna caught
		alive shall not be removed
		from the sea but, if so, shall
		be carefully handled and
		returned alive to the
		waters from which it was
		taken.
		Any bluefin tuna that dies
		during capture must be
		recorded and discarded by
		returning immediately to
		the sea. The master of the
		vessel concerned shall
		immediately report to the
		flag authorities any
		discards of bluefin tuna in
		that trip.
		that thip.

		I	ſ
11	Intra-farm	Traceability in farms shall be	These elements are
	transfers, inter-	ensured, including by way of the	addressed in Joint
	farm transfers	control of all transfers of tuna	Deployment Plan, in
	and random	between cages ('intra-farm	particular in Annex V of
	controls in farms	transfers"). Transfers	those Plans, which include
	(paras 195-217)	undertaken by the farm	harmonised procedures for
	u ,	operators between farm cages	all the EU.
		of the same farm shall follow all	
		the requirements of transfers as	
		laid down in paragraph 195 of	
		ICCAT Recommendation [21-	
		08] and hence require the	
		necessary completion in the	
		eBCD system. The presence of	
		control authorities is	
		mandatory for such transfers.	
		In accordance with paragraph	
		207 of ICCAT Rec. [21-08],	
		random controls shall take	
		place in farms between the time	
		of completion of the caging	
		operations and the first caging	
		of the following year Such	
		controls shall involve the	
		compulsory transfers of all fish	
		from farm cage(s) to other	
		empty farm cage(s) in order	
		that the number of bluefin tuna	
		can be counted by way of	
		control video record(s).	
		The number of controls shall be	
		decided by the farm Member State authorities on the basis of	
		their risk assessment.	
		Notwithstanding, the number of	
		controls per year shall cover not	
		less than 10% of the total	
		number of cages in each farm	
		under each farm MS	
		jurisdiction, always involving at	
		least one control/cage and,	
		rounded up where needed.	
		If required, following the	
		outcome of the risk analysis, the	
		percentages referred to above	
		can be increased as necessary.	
		Transfers require the necessary	
		completion in the eBCD system.	
		The MS farm control authorities	
		responsible for the controls	
		shall require that the video	
		footage is of sufficient quality to	
		accurately count the number of	
		specimens of BFT. If this is not	
		the case, the operation shall be	
		repeated.	

		Easthaga controls where	
		For those controls where transfer(s) need to be repeated,	
		the farming cages concerned	
		shall be blocked by way of seals	
		and the control authorities shall	
		take the necessary measures to	
		avoid manipulation of the	
		contents of the concerned	
		cage(s) prior to the transfer.	
		Such measures must be	
		documented.	
		Differences in number of BFT as	
		a result of the random controls	
		shall be duly investigated	
		following the procedures in the	
		EU joint deployment plan (JDP) and recorded in the eBCD	
		system. In the event that	
		differences in number of BFT	
		are found to be in excess, the	
		farm MS farm control	
1		authorities shall order a release	
		order for the corresponding	
		amount(s).	
12	Carry-over	In accordance with the	The EU will carryover in
	estimations in	measures laid down in para 199	2022, live bluefin tuna in its
	farms (para 199)	of ICCAT Rec. [21-08], the	farms that was not
		following procedures shall be	harvested in 2021.
		followed for the	
		implementation of carry-over	
		assessments:	
		Prior to the beginning of the	
		next purse seiner and trap	
		fishing seasons, all fish	
		remaining in cages reported in	
		the Carry-over Declaration shall	
		be transferred to other empty	
		farm cages in order that they	
		can be counted and estimates of	
		weight be taken by way of	
		stereoscopic cameras.	
		Until the SCRS develops an	
		algorithm to convert length into	
		weight for fattened and/or	
		farmed fish, the determination	
		of the weight of the carried-over	
		fish shall be estimated using the	
		updated growth rates tables	
		produced by the SCRS as	
		referred to in para 203 of ICCAT	
		Rec. [21-08]. Average weights	
		shall be estimated according to	
		the growth tables taking into	
		account the fish that has already been harvested from the cages	
		concerned.	
1	1	CONCELLIEU.	

13	Sectorial quota	A total sectorial quota is allocated to a group of small- scale vessels with special fishing authorisations, valid for a defined season going from one to four months.	
		The fleets and gear types under the small-scale category are very heterogeneous in the EU. Each EU Member State is responsible for the monitoring of its fleet, including quota uptake, according to the EU legislation control regulation ¹¹ in place and the national legislation.	
		The quota uptake is monitored following the national legislation.	

2. Annual fishing capacity management plan (paras 16-21)

The EU Capacity management plan is included below.

3. Annual farming management plan (paras 12; 22-26), as applicable

The farming management plan for EU is detailed below.

Hereby, the EU reserves its right to submit, if appropriate, revised farming management plans to the Secretariat by 1 June 2022, in accordance to paragraph 24 of Recommendation [19-04] by ICCAT establishing a multi-annual management plan for bluefin tuna in the Eastern Atlantic and Mediterranean.

	Wild input (t) 2022	Capacity (t) 2022
Spain	6,850	11,852
Italy	945.23	8,370
Greece	785	2,100
Cyprus	2,195	3,000
Croatia	2,947	7,880
Malta	11,054	15,703
Portugal	350	500
Total EU	25,126	49,405

¹¹ Regulation (EC) No 1224/2009 of 20 November 2009 establishing a Community control system for ensuring compliance with the rules of the common fisheries policy.

Farm Name	ICCAT FFB	Geographical coordinates	Wild Input (t)	Capacity (t)
Tuna Graso	ATEU1ESP00001	N 37°45,95' W 00°39,49'	2,400	3,560
Atunes de Mazarron ¹²	ATEU1ESP00002.	A:37°47'36.47''N 00°40'55.56''W B:37°47'36.55''N 01°22'45.30''W C:37°30'15.90''N 01°23'03.02''W D:37°30'24.94''N 01°23'19.63''W	0	277
Caladeros del Mediterraneo	ATEU1ESP00003	A:37°34'30.40''N 00°49'95.30''W B:37°34'06.60''N 00°50'11.40''W C:67°34'25.80''N 00°50'56.20''W D:37°34'49.60''N 00°50'40.10''W	2,000	3,100
Ensenada de Barbate ¹²	ATEU1ESP00004	36º09'13'' N 5º55'45'' W	0	400
Balfegó Tuna, S.L.	ATEU1ESP00005	A:40º 51,5´N 00º 51,0 ´E B:40º 51,95´N 00º 51,17´E C:40º 51,57´N 00º 51,5´E D: 40º 51,9´N 00º 51,61´E	2,450	3,550
Piscifactorias de Levante ¹²	ATEU1ESP00006	A:37º47'36.47''N 00º40'55.06''W B:37º47'35.98''N 00º40'30.55''W C:37º47'19.77''N 00º40'31.06''W D:37º47'20.26''N 00º40'55.57''W	0	100
Proyecto de Engorde de Atún Rojo en Estructuras Flotantes Desmontables ¹²	ATEU1ESP00008	A:37°34'25''N 00°52'32''W B:37°34'25''N 00°52'12''W C:37°34'13''N 00°52'32''W D:37°34'13''N 00°52'12''W	0	235
Tuna Graso ¹²	ATEU1ESP00011	37°34′06,341′′N; 0°52′39,300′′W 37°33′59,998′′N ; 0°53′12,358′′W 37°33′44,272′′N ; 0°53′12,802′′W 37°33′43,683″N; 0°52′39,943″W	0	230
Nature Pesca S.L. ¹²	ATEU1ESP00013	A: 37º 13,79ºN 0001º 44,803 W B:37º 13,1ºN 001W C:37º 13,6N 001º 44,5W D:37º 13,2ºN 001 45,2 W	0	200

 $^{^{\}rm 12}$ Farms currently inactive but subject to be active in the future.

Mediterraneo ¹²	ATEU1ESP00014	A: 37º 49`,6N 000º 40',7 W C: 37º 49',6N 000º 40',4W B: 37º 49',0 N 000º 40',5 W D: 37º 49',0 N 000º 41',0 W"		0	200
Jadran Tuna D.O.O.	ATEU1HRV00008	y 5540056,00 5540410,00 5539883,45 5540237,52	x 4854937,0 0 4854333,00 4854835,87 4854231,75	664	1,776
Pelagos Net Farma D.O.O.	ATEU1HRV00011	y 5521777,07 5522396,80 5522324,84 5521705,39	x 4865868,1 0 4865705,51 4865434,70 4865597,28	541	1,447
Sardina D.O.O.	ATEU1HRV00006	y 5620531 5620851,14 5620663,29 5620343,141	x 4795026,7 5 4794700 4794518,74 4794846,83	649.5	1,737
		y 5514248,71 5514346,2201 5514401,68 5514499,2376 5515214,66 5514694,4002 5515061,69	x 4877864,5 4 4877750,5522 4877993,40 4877879,4528 4877043,84 4877651,5991 4876914,98		
	ATEL111000012	5514541,3353 5517392,279 5517553,927 5517303,667 5517142,018	4877522,6578 4868049,255 4867931,485 4867587,981 4867705,751	707 5	2 1 2 2
Kali Tuna D.O.O.	ATEU1HRV00012	5517801,279 5517962,927 5517712,667 5517551,018	4867662,255 4867544,485 4867200,981 4867318,751	797.5	2,132
		5493440,00 5493498,70 5494068,42 5494006,73	4892040,00 4892120,96 4891710,08 4891629,12		
		5494273,27 5494331,97 5494898,70 5494840,00 5509116 5509264 5508712 5508860	4891535,88 4891516,84 4891105,96 4891025,00 4875654 4875520 48755211 4875076		
MFF	ATEU1MLT00004	35.8785 (N) 14.6 35.8784 (N) 14.6 35.8640 (N) 14.6 35.8640 (N) 14.6	600 (E) 600 (E)	2,096.19	2,977

Ta Mattew	ATEU1MLT00007	35.8784 (N) 14.6600 (E) 35.8785 (N) 14.6770 (E) 35.8640 (N) 14.6770 (E) 35.8640 (N) 14.6600 (E)	600	853
Fish & Fish	ATEUMLT00003	35.8640 (N) 14.6430 (E) 35.8640 (N) 14.6600 (E) 35.8496 (N) 14.6600 (E) 35.8495 (N) 14.6430 (E) 35.8496 (N) 14.6430 (E) 35.8496 (N) 14.6600 (E) 35.8352 (N) 14.6600 (E) 35.8352 (N) 14.6430 (E)	2,696.11	3,830
Mare Blu	ATEUMLT00008	35.8930 (N) 14.6430 (E) 35.8930 (N) 14.6600 (E) 35.8784 (N) 14.6600 (E) 35.8785 (N) 14.6430 (E) 35.8930 (N) 14.6600 (E) 35.8930 (N) 14.6770 (E) 35.8785 (N) 14.6770 (E) 35.8784 (N) 14.6600 (E)	2,696.11	3,830
MML	ATEUMLT00002	35.58.33 (N) 14.24.48 (E) 35.58.45 (N) 14.24.54 (E) 35.58.34 (N) 14.25.43 (E) 35.58.19 (N) 14.25.38 (E)	1,545.6	2,196
AJD	ATEUMLT00001	35.58.33 (N) 14.24.48 (E) 35.58.45 (N) 14.24.54 (E) 35.58.34 (N) 14.25.43 (E) 35.58.19 (N) 14.25.38 (E)	1,420	2,017
Tuniraise	ATEU1PRT00002	N 37 [°] 01.006' W 07 [°] 42.615' N 37 [°] 00.975' W 07 [°] 42.607' N 37 [°] 01.048' W 07 [°] 42.500' N 37 [°] 01.024' W 07 [°] 42.485'	250	357
Barril	ATEU1PRT00003	Latitude N 37°02'21.4"; Longitude W 07°39'51.4"	100	143
Kitiana Fisheries Ltd. ¹²	ATEU1CYP00002	South coast of Cyprus (Vasiliko). Coordinates: 33° 14' 95" E; 34° 41' 09" N.	731.66	1,000
Oceanis Aquaculture Ltd ¹²	ATEU1CYP00003	South coast of Cyprus (Vasiliko). Coordinates: 33° 16' 03" E; 34° 40' 79" N.	731.66	1,000
Kimagro Fishfarming Ltd ¹²	ATEU1CYP00001	South coast of Cyprus (Limassol). Coordinates: 33° 02′ 40″ E 34° 38′ 49″ N	731.66	1,000
Bluefin Tuna Hellas S.A. ¹²	ATEU1GRC00001	Echinades Islands, Prefecture of Kefallonia - Ithaki Islands	635	1,000
Poseidon Tuna Hellas S.A. ¹²	ATEU1GRC00002	Messaras Gulf Prefecture of Herakleion	150	1,100
Pescazzurra S.R.L. ¹²	ATEU1ITA00005	MILAZZO (ME)	0	1,442
Consorzio Operatori Del Tonno Del Mediterraneo ¹²	ATEU1ITA00006	MARINA DI CAMEROTA (SA)	0	1,442

Soc. Ittica Trappeto A.R.L. ¹²	ATEU1ITA00007	TRAPPETO (PA)	0	568
La Favorita Snc. ¹²	ATEU1ITA00015	ERCOLANO (NA)	358	500
Ittica Offshore Del Tirreno S.P.A. ¹²	ATEU1ITA00016	POZZUOILI (NA)	0	288
De.Mo. Pesca di Pasquale della Monica & C. s.a.s. ¹²	ATEU1ITA00017	CETARA (SA)	0	568
Soc. Coop. Pescatori San Francesco di Paola ¹²	ATEU1ITA00019	VIBO VALENTIA (VV)	0	1,442
Orizon Maritimas Italia ¹² SARL12	ATEU1ITA00020	SALINE DI MONTEBELLO JONICO (RC)	0	1,250
Tonnare Sulcitane s.r.l. ¹²	ATEU1ITA00021	PORTOSCUSO (CI)	110	155
DG PESCA 1 ¹²	ATEU1ITA00022	ROMA (RM)	0	0
DG PESCA 2 ¹²	ATEU1ITA00023	ROMA (RM)	0	0
DG PESCA 3 ¹²	ATEU1ITA00024	ROMA (RM)	0	0
DG PESCA 4 ¹²	ATEU1ITA00025	ROMA (RM)	477.23	715

4. Monitoring, control and inspection plan

a) CPC's monitoring, control and inspection (para 12 c)

Under the EU Common Fisheries Policy (CFP), the primary responsibility for control and enforcement lays with the Member State Authorities.

The European Commission and the EFCA coordinate with the Member States to ensure that the provisions laid down by ICCAT are reflected in EU and Member States law and fully enforced. The tools in place are explained under 5.2 below. In addition, the following verification activities are carried out by the European Commission:

a) 1. Evaluation of the implementation by the Member States of the fisheries rules in force

Whilst different in its powers and mandate, the European Commission also has its dedicated unit, whose main role is to monitor and evaluate Member States fulfilment of their duties and obligations, including those under the Bluefin tuna management plan and associated ICCAT Recommendations concerning BFT. The main tools used by the Commission for that are verifications, autonomous inspections and audits.

Although the inspection plan is still subject to change in response to the specificities of the 2022 fishing campaign, European Commission inspectors will once again be very active in 2022.

a) 2. Vessel monitoring system and Operations team

The team responsible within the European Commission for catch reporting and satellite Vessel Monitoring System (VMS) will monitor in real time the VMS submissions and undertake extensive cross-checks to avoid any potential quota overshoot.

All vessels will be continually monitored by VMS and any interruption in the transmission of VMS data will be immediately followed up with the Member State concerned.

b) Joint Scheme of International Inspection (paras 228-231)

The ICCAT Scheme of joint international inspection as laid down by paras 228-231 and Annex 7 of Rec. [21-08] will be fully implemented by the EU and coordinated by EFCA. EFCA will also coordinate any agreed voluntary exchange of inspection personnel with other CPCs in accordance with the provisions of Resolution [19-17].

b) 1. Specific Control and Inspection Programme

Working under the framework of the ICCAT Scheme of Joint International Inspection and building on experiences from recent years, the EU has currently in place a Specific Control and Inspection Programme (SCIP)¹³ to monitor and enforce the implementation of the bluefin tuna management and swordfish recovery plans. This programme is a joint initiative bringing together the resources of the European Commission, EFCA and the Member States involved in the fishery.

b) 2. Joint Deployment Plan (JDP) for the Eastern Atlantic and Mediterranean

In cooperation with the European Commission and Member States, EFCA adopts annually a Joint Deployment Plan (JDP), which includes Bluefin tuna in the Eastern Atlantic and Mediterranean, Mediterranean Swordfish from 2017 and Mediterranean Albacore from 2018. This Joint Deployment plan (JDP) brings the Specific Control and Inspection Programme into effect and covers all stages of the market chain as well as controls at sea, on land, traps and farms.

Under the JDP, EFCA will in 2022 coordinate joint inspections and control activities in the Eastern Atlantic and the Mediterranean involving a number of fishery patrol vessels and aircrafts. EFCA also has its own chartered offshore fisheries patrol vessels and aerial surveillance capacity. Whilst the operational strategies and precise areas of operation remain confidential, the general areas covered by the 2022 JDP will be the Eastern Atlantic (ICES Areas VII, VIII, IX X and COPACE 34.1.1, 34.1.2 and 34.2.0) and the Mediterranean (Western, Central and Eastern). The control operations will particularly focus on, but are not restricted to purse seiners, towing vessels, longliners and farming activities. In 2022, the EU will conduct a minimum of 299 days of control and inspection activities at sea and 57 flights of air surveillance, which reflects the number of days committed for specific campaigns under the JDP.

A JDP Steering Group, composed by representatives of EFCA, the European Commission and the European Member States, guides the overall strategy of inspection activities and supervises the JDP implementation. The strategy and control priorities are based on an annual risk assessment carried out by Member States under the coordination of EFCA.

All cases of potential non-compliance will be forwarded to the flag state of the vessel/operator concerned and to the ICCAT Secretariat where required in accordance with the procedures laid down in the respective dedicated ICCAT recommendations.

¹³ Commission Implementing Decision (EU) 2018/1986 of 13 December 2018 establishing specific control and inspection programmes for certain fisheries.

The EFCA is also cooperating with EMSA (European Maritime Safety Agency) and FRONTEX (European Border and Coast Guard Agency), each within its mandate, to support the national authorities carrying coast guard functions, by providing services, information, equipment and training as well as by coordinating multipurpose operations. Among the tools used to support these multipurpose operations is the IMS (Integrated Maritime System) service, an application that provides an integrated maritime picture based on the real-time fusion of VMS, Automatic Identification System (AIS) and other maritime related data.

b) 3. Member States annual Inspection plans

Under Article 53 of Regulation (EU) 2016/1627, each EU Member State concerned has developed and submitted a 2022 ICCAT Inspection plan as part of its National Control Action programme for Bluefin tuna. These are extensive programmes containing the resources and inspection strategies that Member States commit to implement within their jurisdiction. These programmes, as required under the Specific Control and Inspection Programme (see above), include a series of inspection 'benchmarks' consistent with:

- a) the full monitoring of caging operations taking place in EU waters;
- b) the full monitoring of transfer operations;
- c) the full monitoring of joint fishing operations;
- d) a minimum percentage of sea inspections on vessels depending on the risk identified for the sector.

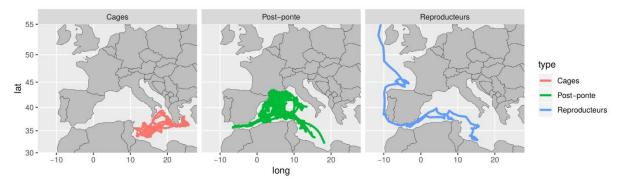
These National Programmes are in full accordance with the conservation and management measures adopted in Recommendation [21-08]. In line with Recommendation 21-08, the EU authorities will control 100% of caging operations, harvesting to processing vessels, intra-farm transfers and carry-over as well as to establish a level of random controls (with a minimum of 10% of the number of cages in each farm) based on risk assessment to ensure proper reporting and traceability of bluefin tuna in farms.

5. Others

Two main research activities are carried out by Ifremer on Bluefin Tuna in the Eastern Atlantic and the Mediterranean Sea.

The first activity is the aerial survey in the Gulf of Lions. This activity has been initiated in 2000 and provides a key fisheries-independent abundance index for young Bluefin tuna in the Mediterranean. This is the only index of this kind and it is therefore very valuable to ICCAT for management purpose. The index has been used for the 2017 assessment of the eastern stock. Current work focus on improving the observation through the development of a system for image acquisition and analysis and integrating the impacts of environmental effects on the vertical and horizontal movements of tuna and on the abundance index. The survey could also be used for marine mammals. Papers are presented every year at the SCRS.

The second activity, not independent from the first one, focuses on observing migrations of bluefin tuna in relation to its physiology. This is done through the development of a new electronic tag, embarking a sensor aiming at capturing fish growth and indirectly reproduction (POPSTAR project funded by Ifremer). The project aims also at tagging bluefin tuna caught by purse seiners. The Purse seiner fishery has been representing more than 50% of the Eastern BFT catch in the past 10 years, yet hardly any tagging has been done on this segment. A successful tagging operation was carried out from a purse-seiner in June 2018 and 2019, showing contrasting migration patterns to those obtained from fish tagged in the Northwest Mediterranean. These operations through different projects (POPSTAR, FISHNCHIP and PROMPT) are meant to be a key contribution to applied research and ICCAT, as it will help to document and understand migrations and how they are affected by the environment (e.g. for the MSE). Deployment campaigns for 2020 and 2021 were cancelled because of the pandemics, if the situation allows it, it is planned to be resumed in 2022.



Another project (PROMPT) is pursuing work on BFT migrations through tagging and experimental work. The tagging planned in the project aims at pursuing the work initiated by the POPSTAR and FishNchip projects described above and understand the effects of the physical environment on migrations. The experimental work will serve to estimate energetic requirement of BFT along its migrations.

A close working relationship has been set up between Ifremer, French purse seiners, scientists from a Maltese company (AquaBioTech Ltd, which has also been heavily involved in bluefin tuna research) and a Maltese fattening farm. This has created a unique and fruitful set-up to develop research and experiments on bluefin tuna.

Tuna vessel fleet		Fishii	ng fleet						Fishing Cap	pacity	
Туре	Best catch rates defined by the SCRS in 2009 (t)	2008	2019	2020	2021	2022	2008	2019	2020	2021	2022
Purse seiner over 40m	70.7	38	43	28	30	31	2685	3040	1980	2121	2192
Purse seiner between 24 and 40m	49.78	91	18	34	34	33	4530	896	1693	1693	1643
Purse seiner less than 24m	33.68	112	4	5	5	5	3772	135	168	168	168
Purse seine total fleet		241	65	67	69	69	10987	4071	3841	3982	4003
Longliner over 40m	25		0	0	0	0		0	0	0	0
Longliner between 24 and 40m	5.68	7	12	1	1	4	40	68	6	6	23
Longliner less than 24m	5	329	164	85	108	192	1645	820	425	540	960
Total longline fleet		336	176	86	109	196	1685	888	431	546	983
Baitboat	19.8	68	106	56	59	74	1343	2099	1109	1168	1465
Handline	5	101	46	52	60	60	505	230	260	300	300
Trawler	10	160	57	49	57	57	1600	570	490	570	570
Тгар	130	15	14	13	13	13	1950	1820	1690	1690	1690
Small coastal vessels and baitboats from the Azores, Canary Islands and Madeira	N/A		870	936	1025	1041		4350	4680	5125	5205
Other (please specify)	5	253	52	61	74	74	1265	260	305	370	370
Total fleet/fishing capacity		1174	1386	1320	1466	1584	19335	14288	12805	13751	14586
Quota							17044	17536	19460	19411,60	19411,60
Percentage allocated to by-catch ¹⁴											3,26%
Adjusted quota (if applicable)							16211	17536	18657	18651	18642
Allowance for sports/recreational (if applicable)											136
Under/ overcapacity							3124	-3248	-5852	-4900	-4057

 $^{^{14}}$ The quota allocated to by-catch by the EU will be 633.32 t in 2022.

ICELAND

Fishing Plan Year: 2022

1. Details of annual fishing plan for catching vessels and traps

The eastern Atlantic bluefin tuna quota of Iceland for the year 2022 is 180 tonnes. According to Recs. 20-07/21-08 Iceland may catch beyond 180 t in 2022 by 25% while its total catch for 2020, 2021 and 2022 combined shall not exceed 540 t (180 t + 180 t + 180 t).

The revised quota of Iceland therefore is 225 tonnes, with 10 tonnes reserved for incidental bycatches. Two Icelandic longline vessels will be authorized to conduct directed fisheries for BFT in 2022. The longline season starts on August 1 and ends when the quota has been exhausted or at latest December 31. Eventual bycatches of BFT by other Icelandic fishing vessels will be reported to ICCAT.

The longliners will each be allocated an individual quota for 107.5 tonnes each, and 10 tonnes reserved for incidental bycatches by other Icelandic fishing vessels, if needed the quota reserved for incidental bycatches will be adjusted to cover all catches. Bycatches of BFT by Icelandic fishing vessels in 2021 were 541 kilos.

All Icelandic vessels are equipped with a VMS system and are required to transmit on an hourly basis. All fishing vessels are required to have electronic logbooks and landings are monitored and recorded in the database of the Directorate of Fisheries.

All Icelandic fishing vessels are required to register all catches and bycatches in electronic logbooks.

The Icelandic fisheries management system is based on ITQs and all fishing vessels need a general fishing permit and sufficient quota for the expected catch before leaving port for any fishing.

Iceland manages over a million tonnes of commercial fisheries every year with ITQs, electronic logbooks and mandatory weighing of all catches at landing. The Directorate keeps records of all allocated quota and all landings, quota uptake by each vessel is updated after landing in an online landing registration of the Directorate which is publicly available at (Find ship | Induvidual vessels | Vefur Fiskistofu (fiskistofa.is). Discards of commercial species are not allowed. Undersized BFT is to be released alive or landed and registered if dead when taken on-board. No catches of individual fishes below 30 kg have been recorded by Icelandic vessels, neither directed catches or bycatches. The BFT quota of Iceland will be adjusted if needed between bycatches and longline catch. This will be managed by the Directorate like all other commercial catches in Iceland. All adjustments will be reported to ICCAT.

Inspectors from the Directorate of Fisheries in Iceland shall be present on board the BFT longliners for at least 20% of the fishing operations. The vessels need written permission from the Directorate before leaving port without an inspector.

The Marine and Freshwater Research Institute in Iceland will advise the Directorate on the relevant training and sampling methods for the inspectors to collect biological data. Biological data will also be collected at landing by the Directorate and MFRI.

The longline fishing season will start on 1 August and end on 31 December. The fishing area is south of Iceland in the NE-Atlantic West of 10°W and North of 42°N. The vessels are required to have a general fishing licence and sufficient quota for other species within the Icelandic EEZ to allow for incidental bycatches of other species. When the vessel intends to utilize the bluefin tuna quota it shall notify the Directorate of Fisheries in Iceland and thereby undergo the management regime of ICCAT. As soon as the individual quotas are fished the bluefin tuna fishing licence expires. The Icelandic authorities will close the fisheries when the quota is exhausted, or the vessels notify an end to fishing operations in 2022.

The list of authorized ports for 2022 is attached.

In 2015 the Directorate of Fisheries in Iceland implemented the eBCD system and intends to issue all certificates in 2022 electronically.

	[
	ICCAT requirement	Explanation of CPC	Relevant domestic	N
	(per Rec. 21-08)	actions taken to	laws or regulations	Note:
		implement	(as applicable)	
1	Catch recording and	All Icelandic fishing	Icelandic Fishery	
	reporting (paras 74-88)	vessel have	Act, Regulation on	
		Electronic Logbooks,	BTF Fisheries 2022.	
		all landing recorded		
		in online database of		
		the Directorate. All		
		catches are to be		
		recorded in logbook.		
		Dead discards of		
		commercial species		
		not allowed. All		
		catches counted		
		against quota.		
2	Fisheries openings	Longline fishing	Icelandic Fisheries	
	(paras 28-32)	season 1 August and	Act, Regulation on	
		closing when the	BFT Fisheries 2022.	
		quota is fished or 31		
		December.		
3	Minimum size	Undersized fish to be	Icelandic Fisheries	
	(paras 33-35)	released alive,	Act, Regulation on	
	(paras 55-55)	discards banned if	BFT Fisheries 2022.	
		dead to be landed and	DI I FISHELles 2022.	
4	Dr. aatab	recorded.	Inder Calendar	
4	By-catch	Discard of	Icelandic Fisheries	
	(para 37, including %)	commercial species	Act, Act concerning	
		are banned by the	the Treatment of	
		Icelandic fleet and all	Commercial Marine	
		commercial and non-	stocks 57/1996.	
		commercial species		
		must be landed. All		
		catches of		
		commercial and non-		
		commercial species		
		must be registered in		
		logbooks, this also		
		applies to all		
		bycatches of BFT by		
		Icelandic vessels (see		
		table with		
L		bycatches).	D 1.0 D	
5	Recreational and sports	No recreational or	Regulation on BTF	
	fisheries (paras 38-46)	sport fisheries for	Fisheries 2022.	
		eastern Atlantic BFT		
		will be allowed in		
		2022.		
6	Transhipment	No transhipment is	Icelandic; Fishery	
	(paras 89-94)	allowed.	act, Regulation on	
	· · · · · · · · · · · · · · · · · · ·		BTF fisheries 2022.	
7	VMS (paras 218-224)	All Icelandic fishing	Icelandic Fisheries	
'	1.15 (paras 210-22+)	vessels are equipped	Act.	
			nut.	
		with a VMS system		
		and required to		
		transmit on hourly		
		basis.		
1				

8	CPC observers	There are no	Icelandic Fisheries	
0				
	programme	observers in Iceland,	Act, Regulation on	
	(paras 95-100)	only inspectors that	BFT Fisheries 2022.	
		are full time		
		employees of the		
		Directorate of		
		Fisheries Inspectors		
		shall be present on		
		board for at least		
		20% of the fishing		
		operation. The vessel		
		needs written		
		permission from the		
		Directorate before		
		leaving port without		
		an inspector.		
9	Regional observers	N.A. Only longline		
,	programme	fishing by 2 vessels.		
	(paras 101-107)	fishing by 2 vessels.		
10	List of designated ports	Reykjavik ISREY		
10	(paras 80-84)	Hafnarfjordur ISHAF		
	(paras 60-64)	Hofn I Hornafirdi		
		ISHFN		
		-		
		Vestmannaeyjar		
		ISVES		
		Grindavik ISGRI		
		Thorlakshofn ISTHH		
		Sandgerdi ISSAN		
		Keflavik ISKEF		
		Akranes ISAKR		
		Olafsvik ISOLV		
		Grundarfjordur		
		ISGRF		
		Stykkisholmur ISSTY		

The plan should be accompanied by a list of designated ports for landing and transhipment through form CP24, unless third party ports are to be used in which case these should be listed here:

2. Annual fishing capacity management plan (paras 16-21)

See attached.

3. Annual farming management plan (paras 12; 22-26), as applicable

No farming – not applicable.

4. Monitoring, control and inspection plan

a) CPC's monitoring, control and inspection (para 12 c)

BFT longline vessels need written permission from the Directorate of Fisheries to leave port for bluefin tuna fishing without an inspector onboard from the Directorate. Required coverage is at least 20% of the fishing operations in days. Inspectors from the Directorate are present at all landings of BFT.

All Icelandic vessels are equipped with a VMS system and are required to transmit on an hourly basis.

All catches of commercial and non-commercial species must be registered in electronic logbooks, this also applies to all bycatches of BFT by Icelandic vessels.

The vessels are required to have a general fishing licence and sufficient quota for other species within the Icelandic EEZ to allow for incidental bycatches of other species. When the vessel intends to utilize the bluefin tuna quota it shall notify the Directorate of Fisheries in Iceland and thereby undergo the management regime of ICCAT.

b) Joint Scheme of International Inspection (paras 228-231)

Iceland only authorizes 2 longline vessels in the NE-Atlantic and is therefore not required to be part of an ICCAT International inspection plan. Not applicable.

	2013	2014	2015	2016	2017	2018	2019	2020	2021	2022
Reserved quota for bycatches	2,97	3,36	2,57	5,71	7,48	4	7	10	10	10
Actual bycatches	3,8	7,366	10,46	2,747	0,42	0	0	0,839	0,541	

5. Others reserved quota for bycatches and actual bycatches from 2013 (tonnes)

INTERSESSIONAL MEETING OF PANEL 2 – ONLINE, MARCH 2022

Tuna vessel fleet		Fishi	ng fleet					F	ishing Capa	city	
Туре	Best catch rates defined by the SCRS in 2009 (t)	2008	2019	2020	2021	2022	2008	2019	2020	2021	2022
Purse seiner over 40m	70.7										
Purse seiner between 24 and 40m	49.78										
Purse seiner less than 24m	33.68										
Total purse seine fleet											
Longliner over 40m	25		2	0	0	2		50.00	0	0	50
Longliner between 24 and 40m	5.68										
Longliner less than 24m	5										
Total longline fleet			2	0	0	2					
Baitboat	19.8										
Handline	5										
Trawler	10						10				
Тгар	130										
Small coastal vessels and baitboats from the Azores, Canary Islands and Madeira	N/A										
Other (please specify)	5										
Total fleet/fishing capacity		1	2	0	0	2	10.00	50.00	0	0	50
Quota							51.53	147.00	180.00	225	225
Percentage allocated to by-catch									5.6%	4.4%	4.4%*
Adjusted quota (if applicable)									170	215.00	215.00
Allowance for sports/recreational (if applicable)									0	0	0
Under/ overcapacity							-41.53	-97.00	-170.00	-215	-165

*10 mt set aside as by-catch provisions for 2022.

JAPAN

Fishing Plan Year: 2022

1. Details of annual fishing plan for catching vessels and traps (paras 14-15)

Japan's initial quota for the 2022 fishing season (from 1 August 2022 to 31 July 2023) is 2,819 t. The catch of E-BFT in 2021 was 2,779.99 t, which includes 0.68 t of dead discards, against 2,876.64 t (2021 catch quota). This gives an unused quota of 96.65 t, which Japan requests to transfer to the 2022 quota in accordance with paragraph 7 of Recommendation 21-08 (less than 5% of the initial quota). In addition, the reserved quota for dead discard (14 t) as well as bycatch quota for another fishery (1 t) are set aside. To conclude, the adjusted quota for 2022 in Capacity Table is 2,900.65 t accordingly (2,819 +96.65 – 15 =2,900.65).

All Japanese fishing vessels catching bluefin tuna (BFT) in the eastern Atlantic are large-scale tuna longline fishing vessels (LSTLVs). The Minister of Agriculture, Forestry and Fisheries, having been entrusted competence by the Fisheries Law, has introduced the Ministerial Ordinance to establish a legally binding management system including individual quotas. The Fisheries Agency of Japan (FAJ) is an extra-ministerial bureau of the Ministry of Agriculture, Forestry and Fisheries of Japan, which enforces the Fisheries Law and the Ministerial Ordinance on Japanese fishermen.

The Minister requires fishing operators to report a daily BFT catch (including zero catch report) by the end of next day in accordance with the Ordinance. Such report has to contain relevant information including the date, time, location (latitude and longitude), number of catches, type of product, individual BFT weights, tag numbers, and number of live releases and dead discards including those under the minimum size. The FAJ monitors the catch of individual vessels and sees if the total catch is within each vessel's quota.

Regarding by-catch, all Japanese catching vessels targeting fish other than BFT operate around the equator or further south: the possibility of by-catch of BFT is negligible. In fact, there was no by-catch reported or observed in 2021. Given the circumstances, the Minister sets aside 1 t for bycatch by other fisheries for the 2022 fishing season as a minimum figure.

Landings at overseas ports are prohibited by the Ministerial Ordinance. The Ministerial Ordinance only allows BFT fishermen to land at ten domestic ports designated by the Ordinance. At the ten ports, 100% of landings of BFT by both fishing vessels and carrier vessels will be inspected by FAJ official inspectors who will check the total weight and tags, count the number of BFT and compare the information collected with the data previously reported, including daily reports.

All fishing vessels operate in almost the same period from the end of September to early December every year without entering ports during this period. Therefore, the observers are on board the designated BFT vessels during their entire fishing trips for BFT. This means that temporal representation is secured. In addition, as the fishing ground of bluefin tuna is located in a very limited area off the coast of Iceland, there should be little concern about the spatial representation. For the 2022 fishing year, subject to the COVID-19 pandemic, FAJ will make every effort to achieve 20 % observer coverage. Several fishing vessels will install electronic monitoring system on a trial basis although to what extent this can be effective is not clear.

		Evaluation of CDC	Relevant domestic	
	ICCAT requirement (per Rec. 21-08)	Explanation of CPC actions taken to	laws or regulations	Note:
	ICCAT requirement (per Rec. 21-00)	implement	(as applicable)	Note.
1	Catch recording and reporting	The Minister requires	Fisheries Law,	
1	(paras 74-88)	fishing operators to communicate to the FAJ daily information from logbooks, including the date, time, location, the weight and number of BFT caught in eastern Atlantic Ocean	Article 26. Ministerial Ordinance of the Minister of Agriculture, Forestry and Fisheries, Article	
		(including releases and discards of dead fish under the minimum size) by the end of the next day. In addition, the Minister also requires the operators to maintain a bound or electronic fishing logbook of their operation.	14 and 26.	
2	Fisheries openings (paras 28-32)	The Minister prohibits	Ministerial	
		fishing operators from fishing for BFT in the area delimited by West of 10°W and North of 42°N during the period from 1 February to 31 July and in other areas during the period from 1 June to 31 December.	Ordinance of the Minister of Agriculture, Forestry and Fisheries, Article 23.	
3	Minimum size (paras 33-35)	The Minister prohibits fishing operators from catching for BFT weighing less than 30kg. The fishing vessel shall stop operating and move from the fishing area when the number of BFTs which weigh 10 – 30 kg gets larger than 5% of the total number of BFTs caught on the day. The weight of dead discards of BFTs below minimum weight is counted against Japan's quota.	Ministerial Ordinance of the Minister of Agriculture, Forestry and Fisheries, Article 23.	
4	By-catch (para 37, including %)	The Minister prohibits the vessels without BFT quota from catching, transshipping or landing BFT. All Japanese catching vessels targeting other	Fisheries Law, Article 19 and 25.	

		than BFT operate	
		around the equator or	
		further south, thus the	
		possibility of by-catch of	
		BFT is negligible. Given	
		the circumstances, the	
		Minister sets aside 1 t	
		(0.03%=1.00t/2,915.65t	
		(Adjusted quota)) for	
		bycatch by other	
		fisheries as a minimum	
		figure.	
5	Recreational and sports fisheries	No recreational or sport	N/A
_	(paras 38-46)	fishing vessels in the	,
	(r	ICCAT area.	
6	Transhipment	The Minister prohibits	Ministerial
5	(paras 89-94)	transshipment of BFT at	Ordinance of the
	(F	sea and only allows	Minister of
		transshipment at ports	Agriculture,
		registered on the ICCAT	Forestry and
		website with prior	Fisheries, Article
		authorization.	59.
7	VMS	The Minister will	Ministerial
	(paras 218-224)	require fishing vessels	Ordinance of the
	(parao 110 11)	to be equipped with a	Minister of
		VMS able to	Agriculture,
		automatically transmit a	Forestry and
		message and to transmit	Fisheries, Article
		the data every two	25.
		hours to the FAJ.	-0.
		The FAJ transmits the	
		VMS data from the	
		vessels fishing for BFT	
		to the ICCAT Secretariat.	
8	CPC observers programme	Subject to the COVID-19	N/A
5	(paras 95-100)	pandemic, the FAJ will	
	(parao ro 100)	make every effort to	
		achieve 20 % observer	
		coverage of fishing	
		effort of its LSTLVs,	
		which are allowed to	
		fish BFT. Several vessels	
		will install electronic	
		monitoring system	
		(EMS) on a trial basis.	
9	Regional observers programme	Japanese fishing vessels	N/A
-	(paras 101-107)	catching BFT are not	'
	(r)	purse seiner and Japan	
		has no registered	
		farming facilities for	
		BFT.	
	Other requirements, such as:	N/A	N/A
	tagging programme (para 44), etc.	11/11	
	tagging programme (pura ±1, etc.	l	1

The list of domestic ports for landing:

1	Tokyo
2	Kawasaki
3	Yokohama
4	Yokosuka
5	Misaki
6	Shimizu
7	Oigawa
8	Yaizu
9	Kesennuma
10	Kushikino

The list of third party ports for transhipment:

	Country	Port					
1	Cabo Verde	Mindelo					
2	Iceland	Reykjavík					
3	Danama	Cristóbal					
4	Panama	Balboa					
5	South Africa	Cape Town					
6	Spain	Las Palmas					

2. Annual fishing capacity management plan (paras 16-21)

The Minister will allocate to each LSTLV an individual quota, which is more than the recommended catch amount (i.e., 25 t per one LSTLV over 40 m) estimated by SCRS (see Capacity Table). Thus, Japan, having accomplished the obligation on capacity adjustment provided in Rec. 21-08, ensures that its fishing capacity be commensurate with its allocated quota.

3. Annual farming management plan (paras 12; 22-26), as applicable

N/A.

4. Monitoring, control and inspection plan

a) CPC's monitoring, control and inspection (para 12 c)

1. Characteristic of Japanese E-BFT Fishery

The Northeast Atlantic Ocean off the west coast of Iceland is the only E-BFT fishing ground for the Japanese fleet. In recent years, the fishing season has usually started at the end of September and lasted until early December. The E-BFT fishing area is remote from fishing areas of bigeye tuna, which is another primary target fish for the Japanese fleet and caught around the equator. This means that LSTLVs targeting E-BFT are distinguishable from LSTLVs targeting other fish such as bigeye, by their position.

2. Monitoring the E-BFT fishery in accordance with Rec. 21-08 and other ICCAT measures

The FAJ constantly monitors LSTLVs' positions in the entire Atlantic Ocean through the VMS. The agency issues special licences to LSTLVs fishing actively for E-BFT and allocates quotas to those vessels. The FAJ ensures through the VMS that the LSTLVs without a license and quota do not operate in the E-BFT fishing ground. Also, the FAJ requires licensed vessels to transmit daily catch reports to the FAJ during the BFT fishing season. The FAJ closely monitors the accumulated catches to make sure that licensed vessels comply with their quotas.

The FAJ distributes official tags only to LSTLVs having E-BFT quotas. The Ministerial Ordinance requires Japanese fishermen to attach the tag to every BFT caught by them. Landings of any E-BFT without the tag are forbidden.

Reporting requirements regarding transhipment are also established by the Ministerial Ordinance. LSTLVs shall acquire authorization from the FAJ before transhipment at ports. The FAJ also receives transhipment declaration in accordance with the ICCAT Recommendation. The FAJ examines such information and checks the consistency with the accumulated catch amount. Such information will be verified through landing inspections by the FAJ inspectors when the BFT is landed in Japan.

3. Additional measure adopted by the FAJ(1) - Very low capacity of Japanese LSTLVs

Moreover, the FAJ limits the number of catching vessels fishing for BFT well below the limit articulated by the Recommendation 21-08. This diminishes the economic incentive of the fishermen to violate regulations since the allocated quota will be enough for each catching vessel to make a profit through BFT fishing. The Capacity Table shows that Japan's E-BFT fleet has very low capacity (40 vessels in 2022), compared to the limit calculated in accordance with the Rec. 21-08 (2900.65 t (quota)/25 t (per one LSTLVs over 40 m)= 116.03 vessels).

4. Additional measure adopted by the FAJ(2) – 100% landing inspection by FAJ officials

The Ministerial Ordinance prohibits landing of BFT at any foreign port. All of the BFT caught by Japanese fishermen including those brought by carrier vessels must be landed in 10 designated ports in Japan. Those ports are the final destination of BFT caught by Japanese fishermen; this scheme enables the FAJ to conduct direct landing inspections against the landed E-BFT. In fact, the FAJ has been implementing 100% landing inspections against the E-BFT caught by Japanese LSTLVs since 2009. A range of information collected through the MCS measures mentioned above (e.g., weight and number of E-BFT, attachment of plastic tags) are utilized at the landing inspections.

5. Cooperation with port State and importing State

Many of the E-BFT caught by Japanese LSTLVs are also subject to port inspection by coastal CPCs. When the LSTLVs exhaust their catch quotas, they usually make transhipments of E-BFT at other CPCs' ports, which may be subjected to inspections by the port State, in accordance with Recommendation 18-09. It is rare that a catching vessel carrying the E-BFT goes back to Japan after the end of the BFT fishing season because, in most cases, Japanese LSTLVs change their target fish to bigeye tuna (moving South) and continue their operation in the ICCAT area.

6. Risk analysis for illegal BFT fishing

In a hypothetical case that a Japanese LSTLV successfully poaches E-BFT despite the MCS measures described above, the vessel has to sell the fish somewhere in the world. However, since landing of BFT at foreign port is prohibited, all E-BFT, legally caught or illegally caught, have to go through 100% landing inspection at the designated domestic ports before being exported. Since official tags are attached to legally caught E-BFT, poached E-BFT, to which an official tag is not attached, are easily identified. The importing State, especially if an ICCAT member, shall require an eBCD to import the E-BFT. However, the FAJ will never validate an electronic Bluefin tuna Catch Document (eBCD) for the export of fish to market States.

In another hypothetical case, if a Japanese LSVTL successfully poaches E-BFT and attempts to bring the fish to Japan, as it is prohibited to land illegally caught E-BFT, it can easily be identified by the landing inspections of the FAJ or business operators in Japan because an official tag is not attached to the fish and the fish is not accompanied by an eBCD. Furthermore, business operators are prohibited from buying such illegal fish by the Ministerial Ordinance.

7. Conclusion

To conclude, Japan fully implements MCS measures and capacity control as required by the relevant Recommendation of ICCAT. In addition, Japan adopts some additional and very effective MCS measures, including 100% landing inspection. Moreover, compliance of Japanese LSTLVs is further ensured through the assistance of and cooperation with port States and possible market States. Those combined measures are expected to eliminate any possibility of IUU fishing of E-BFT by Japanese vessels. Given the effectiveness of the combined measures, the FAJ is not going to dispatch its inspection vessel for BFT fishing.

b) Joint Scheme of International Inspection (paras 228-231)

Japan will not be part of an ICCAT International Inspection plan, due to its alternative measures described in the previous sub-paragraph.

5. Others

N/A.

INTERSESSIONAL MEETING OF PANEL 2 - ONLINE, MARCH 2022

Tuna vessel fleet		F	ishing fleet						Fishing Capacity	1	
Туре	Best catch rates defined by the SCRS in 2009 (t)	2008	2019	2020	2021	2022	2008	2019	2020	2021	2022
Purse seiner over 40m	70.7										
Purse seiner between 24 and 40m	49.78										
Purse seiner less than 24m	33.68										
Purse seine total fleet											
Longliner over 40m	25	49	38	40*	40	40	1225	950	1000*	1000	1000
Longliner between 24 and 40m	5.68										
Longliner less than 24m	5										
Total longline fleet		49	38	40*	40	40	1225	950	1000*	1000	1000
Baitboat	19.8										
Handline	5										
Trawler	10										
Тгар	130										
Small coastal vessels and baitboats from the Azores, Canary Islands and Madeira	N/A										
Other (please specify)	5										
Total fleet/fishing capacity		49	38	40*	40*2	40*3	1225	950	1000*	1000	1000
Quota							2430.5	2544	2819	2819	2819
Percentage allocated to by-catch							-	0.04% (1 t)	0.04% (1 t)	0.03% (1 t)	0.03% (1 t)
Adjusted quota (if applicable)							2430.5	2529	2,824.27	2,861.64	2,900.65*4
Allowance for sports/recreational (if applicable)											
Under/ overcapacity							-1205.5	-1579	-1,824.27	-1,861.64	-1,900.65

* One of the 40 vessels cancelled its operation for EBFT in the 2020 fishing season.
*2 One of the 40 vessels cancelled its operation for EBFT in the 2021 fishing season.
*3 the figures are provisional. Once the number of vessels is confirmed, these figures will be revised and be communicated to the Secretariat.
*4 2,819.00 t (2022 initial quota) +96.65 t (2021 carry over (Para 7 of Rec. 21-08))-15t (*3) =2,900.65. t
*5 Japan sets aside 14 t for dead discards by the BFT fishery and allocates 1 t for bycatch by the other fishery.

REPUBLIC OF KOREA

Fishing Plan Year: 2022

1. Details of annual fishing plan for catching vessels and traps (para 14-15)

Korea's bluefin tuna quota for 2022 will be 260.0 t (200 t of initial quota + 50 t of quota transfer from Chinese Taipei+10 t of unused quota carried forward from 2021) subject to the endorsement by Panel 2. Korea hereby requests the carry-over of its unused quota 10 t to 2022 in accordance with para 7 of Rec. 21-08.

* 2021 adjusted quota (253.800 t) – 2021 final catch (242.243 t) = unused quota (11.557 t).

- Quotas allocated to each gear group

Longline is the only gear type that Korea uses for bluefin tuna fishery. Therefore, 259.5 t out of 260.0 t will be allocated to longline gear group. Korea will set aside 0.5 t of its quota for possible by-catch.

Method used to allocate and manage quotas, and measures to ensure the respect of the individual quotas

Korea's bluefin tuna quota will be allocated to two to four longline vessels of certain fishing companies which have historical records of bluefin tuna fishing. The Ministry of Oceans and Fisheries (MOF) of Korea will decide the individual quota for each vessel in consultation with those companies. The details of quota allocation will be submitted to the Secretariat at the latest 15 days before the beginning of the fishing activities in accordance with paragraph 52 of the Recommendation 21-08. Authorized fishing vessels are required to report their daily catch (including zero catch report) to MOF by the end of the next day following their catch. Such report has to contain relevant information/data including the date, time, location (latitude and longitude), number of catch, individual bluefin tuna weight, number and weight of discarded/released fish (discards will be counted against the quota) and etc. Transfer of quotas among vessels is allowed but vessel operators must seek approval of MOF first. Any over-catch beyond individual quota will be dealt with in accordance with the relevant provisions of Distant Water Fisheries Development Act which governs Korea's distant water fisheries.

– Open fishing seasons for each gear category

Longline is the only gear type that Korea uses for bluefin tuna fishery. Open fishing season for longline gear group will be from 1 September to 30 November 2022.

– Rules on by-catch

The Korean government has instructed that Korean vessels that do not target bluefin tuna shall not retain bluefin tuna by-catches in accordance with paragraph 37 of the Recommendation 21-08. In practice, there is almost "zero" possibility that by-catch occurs because no Korean tuna fishing vessels other than bluefin tuna catching vessels are operating around or in the ICCAT temperate zones. Nevertheless, Korea will set aside 0.5 ton of its quota for possible by-catch. The amount of any by-catch will be deducted from the quota of Korea and these data will be reported to ICCAT. Korea has not experienced any by-catch of bluefin tuna so far.

– VMS, Transhipment, Observer and Tagging Program

Vessels shall be equipped with a full-time operational VMS which shall be tracked by and report to the Secretariat as well as Fisheries Monitoring Center (FMC) of the Republic of Korea every two hours. BFT fishing vessels shall only tranship bluefin tuna catches in ICCAT-registered ports with the prior authorization. MOF will achieve more than 20% observer coverage for 2022 fishing season. BFT catching vessels will affix a valid plastic tag to each BFT brought on board.

	ICCAT requirement (per Rec. 21-08)	Explanation of CPC	Relevant domestic	Note:
	room requirement (per nec. 21 00)	actions taken to	laws or regulations	11000
		implement	(as applicable)	
1	Catch recording and reporting (paras 74-88)	The masters of authorized longline fishing vessels will keep	Distant Water Fisheries Development Act,	
		a bound logbook as well as electronic	Article 13-1, 13-2, 16	
		logbook of their operation and record		
		all necessary information. Weekly		
		and monthly catch		
		reports will be submitted.		
2	Fisheries openings (paras 28-32)	No more than four Korean longline vessels	Distant Water Fisheries	
		will catch BFT from 1 September 2022 to 30	Development Act, Article 13-1, 13-2	
		November 2022 in the	mucic 15-1, 15-2	
		area delimited by west of 10°W and North of		
		42°N.		
3	Minimum size (paras 33-35)	Korean BFT catching vessels are prohibited	Distant Water Fisheries	
		from catching bluefin	Development Act,	
		tuna weighting less	Article 13-1, 13-2	
		than 30kg or with fork		
		length less than 115cm.		
		Fish below these		
		minimum sizes that are discarded dead shall be		
		counted against Korea's		
		BFT quota.		
4	By-catch (para 37, including %)	By-catch is very	Distant Water	
		unlikely and not	Fisheries	
		allowed but it will be	Development Act, Article 13-1, 13-2	
		deducted from Korea's quota, if any. Korea will	ATUCIE 15-1, 15-2	
		set aside 0.5t		
		(0.2%=0.5t/260t		
		[adjusted quota]) of		
5	Recreational and sports fisheries	quota for this purpose. Not applicable. Korea		
3	(paras 38-46)	does not have any		
	(p	recreational or sports		
		fisheries.		
6	Transhipment (paras 89-94)	At-sea transhipment of	Distant Water	
		bluefin tuna is prohibited.	Fisheries	
		Transhipment of bluefin	Development Act, Article 13-1, 13-2,	
		tuna shall take place in	16	
		the designated ports	-	
		only. In 2022 season, it is		
		expected that Korean vessels will use the port		
		of Cape Town, Dakar or		
		Cabo Verde.		

7	VMS (paras 218-224)	Vessels shall be equipped with a full- time operational VMS which shall be tracked by and report to the Secretariat as well as Fisheries Monitoring Center (FMC) of the Republic of Korea every two hours.	Distant Water Fisheries Development Act, Article 13-1, 13-2, 15
8	CPC observers programme	MOF will achieve more	Distant Water
	(paras 95-100)	than 20% observer	Fisheries
		coverage for 2022	Development Act,
		fishing season.	Article 13-1,13-2, 21
9	Regional observers programme	Not applicable.	
	(paras 101-107)		
	Other requirements, such as:	Since 2017, Korea has	
	tagging programme (para 44)	been conducting	
		tagging program with	
1		archival tags (Mini-	
		PAT) by scientific	
1		observers as part of	
		cooperation for GBYP.	

The list of third party ports for transhipment or landing (para 80-84).

	Country	Port			
1	South Africa	Cape Town			
2	Senegal	Dakar			
3	Cabo Verde	Mindelo			
4	Japan	Shimizu			

2. Annual fishing capacity management plan (para 16-21)

Korea will operate no more than 4 longline vessels in 2022 although the maximum number of longline vessels (over 40m) it may operate is 10 according to the best catch rate defined by SCRS and the corresponding capacity. Please refer to the detailed information in the last page of this paper.

3. Annual farming management plan (paras 22-26), as applicable

Not Applicable (Korea is not a farming CPC).

4. Monitoring, control and inspection plan

a) CPC's monitoring, control and inspection (paras 85, 119-123, 195-217)

i) para 85

Masters of Korean longline vessels must provide the relevant authorities of the port, at least 4 hours before the estimated time of arrival, with the necessary information required by para 85. Also, after each trip, they must submit within 48 hours a landing declaration to the competent authorities of the CPC where the landing takes place and to the FMC of Korea. Korean fishing vessels are required to report their catch to the FMC of Korea on a daily basis and transhipment/landing activities must be reported, too, in accordance with the relevant provisions of Distant Water Fisheries Development Act. The FMC of Korea analyzes all the relevant information including VMS record and the MOF investigates any suspicious events identified by

the FMC. Any infringements or non-compliances will be dealt with in accordance with the relevant provisions of Distant Water Fisheries Development Act which governs Korea's distant water fisheries. At least 20% of landings will be inspected.

ii) paras 119-123

Not applicable (Korea is not a farming CPC).

iii) paras 195-217

Not applicable (Korea is not a farming CPC).

b) Joint Scheme of International Inspection (paras 228-231)

Korea does not have any plan to have an inspection vessel in the Convention area in 2022 for the purpose of Joint International Inspection but its fishing vessels will fully cooperate with the boarding and inspection activities.

5. Others

Since 2017, tagging experiments using satellite tags has been conducted on the Korean longline vessels by an observer to actively cooperate with the ICCAT GBYP tagging activities and biological studies. Related data is currently under analysis and will be submitted to the ICCAT Secretariat. Korea will continue the tagging research in 2022 in the same way as previous researches.

INTERSESSIONAL MEETING OF PANEL 2 – ONLINE, MARCH 2022

Tuna vessel fleet	Fishing fleet				F	Fishing Capacity					
Туре	Best catch rates defined by the SCRS in 2009 (t)	2018	2019	2020	2021	2022	2018	2019	2020	2021	2022
Purse seiner over 40m	70.7										
Purse seiner between 24 and 40m	49.78										
Purse seiner less than 24m	33.68	0	0	0	0	0	0	0	0	0	0
Purse seine total fleet		0	0	0	0	0	0	0	0	0	0
Longliner over 40m	25	3	3	4	4	4	75	75	100	100	100
Longliner between 24 and 40m	5.68										
Longliner less than 24m	5										
Total longline fleet		3	3	4	4	4	75	75	100	100	100
Baitboat	19.8										
Handline	5										
Trawler	10										
Тгар	130										
Small coastal vessels and baitboats from the Azores, Canary Islands and Madeira	N/A										
Other (please specify)	5										
Total fleet/fishing capacity		3	3	4	4	4 ¹	75	75	100	100	100
Quota		160	184	200	200	200	160	184	200	200	200
Percentage allocated to by-catch							2% (4.2t)	0.21% (0.5t)	0.2% (0.5t)	0.2% (0.5t)	0.2% (0.5t)
Adjusted quota (if applicable)		205.8	234	251.067	253.8	259.5	205.8	233.5	251.067	253.8	259.5 ²
Allowance for sports/recreational (if applicable)										-	-
Under/ overcapacity							-130.8	-158.5	-151.067	-153.8	-159.5

¹ Korea will operate no more than four longline vessels for BFT fishery in 2022. ² Korea will set aside 0.5t of its quota for possible by-catch. So, 259.5 t out of 260.0 t will be allocated to longline gear group.

LIBYA

Fishing Plan Year: 2022

Libya is hereby submitting its Fishing, Farming, Inspection and Capacity Management Plan for Mediterranean bluefin tuna 2022.

In accordance with the fishing allocations adopted by ICCAT (Rec. 19-04/21-08), the level of the 2022 quota for Libya was set at 2,255 t.

1. Details of Annual Fishing Plan Details for Catching Vessels and Traps (para 14-15)

In preparation for the 2022 bluefin tuna fishing season, Libya adjusted its fishing capacity in accordance with the methodology indicated by ICCAT Recommendations. Based on this methodology, Libya has adopted a Fishing Plan which will allocate an individual quota to 15 purse seine vessels to actively fish for bluefin tuna in 2022 in the Mediterranean.

All Libyan fishing vessels actively fishing for bluefin tuna in 2022 shall be tuna purse seiners.

The Libyan Administration (Ministry of Marine Wealth) will issue fishing authorizations for these vessels for 2022 and will be reported to ICCAT in due course.

The management of fishing activity will be governed in accordance with the provisions of the *Recommendation by ICCAT Amending the Recommendation 18-02 establishing a multiannual management plan for bluefin tuna in the Eastern Atlantic and the Mediterranean* (Rec. 19-04/21-08), Law #14/1989 which organizes the Fishery and Aquaculture in Libya and Ministerial Decree (issued by the Ministry of Agriculture, Livestock and Marine Wealth) #32/2021, amended by #32/2022 (issued by the Ministry of Marine Wealth) adopting Rec. 19-04/21-08 and amending Decree No. 205/2013, to establish a Multi-Annual Recovery Plan for BFT in the Eastern Atlantic and Mediterranean.

Rec. 19-04/21-08 has allocated a Total Allowable Catch of 2,255 t to Libya for 2022 (Rec. 19-04/21-08, para 5) for the current year (2022). 2,235 t shall be distributed to the 15 (fifteen) purse seiners over 24 m that shall be authorized to fish for BFT in 2022 and 20 t are to be kept as a reserve for any incidental or bycatch that might occur in the artisanal fleet or overruns of quota in the purse seine fleets. The level of 20 t was established based on past records of bycatch for the last few years, which was much lower than the reserved figure (20 t).

The list of vessels and their individual quotas will be notified to the ICCAT Secretariat within the required deadline (Rec. 19-04/21-08), and any changes to these vessels list will be transmitted to the ICCAT Secretariat immediately. Joint Fishing Operations (JFOs) between the authorized fishing vessels shall be allowed, and Joint Fishing Operations (JFOs) with vessels of other CPCs are envisaged for 2022.

	ICCAT	Explanation of CPC actions taken to	Relevant domestic	Note:
	requirement	implement	laws or regulations	
	(per Rec. 19-		(as applicable)	
	04/21-08)			
1	0	Masters of vessels active in the BFT fishery	Art. 16/	
	and reporting	shall maintain a bound logbook and observe	Decree #32/2022	
	(para 74-88)	procedures as set out in Annex 2 of Rec. 19-		
		04/21-08. In accordance with para 74 of		
		Rec. 19-04/21-08 weekly and monthly catch		
		reports (including zero catch report) of all		
		authorized Libyan vessels active in BFT		
		catch shall be transmitted to ICCAT		
		Secretariat.		
2	Fisheries	Purse seiners are only authorized to catch	Art.13/	
	openings	E-BFT in eastern Atlantic and Med. Sea in	Decree #32/2022	
	(para 28-32)	period (26 May-1 July).		
		- By derogation purse seiners fishing in		
		FAO zones 37.3.1 and 37.3.2 shall be		
		authorized to fish in the period 15 May –		
		1 July. This shall be applicable to a		
		maximum of three vessels selling their		
		catches to farms of CPCs in the		
		abovementioned zones.		
		In accordance with paragraph 30/29 of		
		Rec. 19-04/21-08, Libya may possibly		
		extend its fishing period for affected vessels		
		for the equivalent number of lost days up to		
		a maximum of ten days in the event of bad		
		weather conditions during the authorized		
		fishing period. The fishing period will be		
		extended in the case of wind speeds		
		reaching 4 or more on the Beaufort scale.		
		Assessment of the length of the bad weather		
		conditions for the purpose of the extension		
		will be based on VMS reports evidencing the		
		day/s on which the vessel/s have been		
		inactive; in the case of JFOs evidence of		
		concurrent inactivity of all the vessels		
		members of the JFO is to be proven.		
		Notification of close of season will be sent to		
		the ICCAT Secretariat in accordance with of		
H		Rec. 19-04/21-08.		
3	Minimum size	Catching, retaining, landing, transshipping,	Art. 31/	
	(para 33-35)	transferring, selling, displaying for sale BFT	Decree#32/2022	
		weighing less than 30 kg or less than 115 cm		
		fork length is prohibited as per para 33 of		
		Rec. 19-04/21-08.		
		Any incidental catch of max. 5% weighing		
		between 8-30 kg and shall be counted		
\mid	Du catab	against the Libyan quota.	Art 261	
	By-catch	Libyan fishing vessels should, where	Art. 36/ Docroo #32/2022	
4	u ,	possible release bluefin tuna caught as	Decree #32/2022	
	including %	bycatch. For BFT in 2022, 20 t are to be kept		
		as a reserve for any incidental or bycatch.		
		Otherwise, the amount of bycatch discarded indicating alive or dead status should be		
		reported to the authority immediately. All		
		bycatch including dead fish will be deducted		
		from the quota of Libya when it occurs.		
		nom the quota of Libya when it occurs.		

	Dogwootiesel	No requestional and work fishers		
5	Recreational	No recreational and sport fisheries are	Art. 8 & 9/	
	and sports	allowed.	Decree #32/2022	
	fisheries			
_	(para 38-46)			
6	Transhipment	Transhipment at sea is prohibited.	Art. 32/	
	(para 89-94)	BFT fishing vessels shall only land BFT	Decree#32/2022	
		catches in ports designated by the Fishery		
		Authority (Al-khoms, Tripoli, Misurata and		
		Tobruk).		
		All vessels entering any of these ports for		
		landing shall seek a pre-entry permission		
		from port authorities.		
		All landings of BFT shall be inspected by		
		port and fishery authorities and the fishing		
		vessel flag State will be informed through a		
		report.		
7	VMS	All fishing vessels active in BFT fishing shall	Art 9, 34/	VMS canters
	(para 218-224)	be equipped with a full active VMS; the	Decree #32/2022	shall regularly
		transmission of data shall start 15 days		transmit the
		before their period of authorization and	(Transmission start	data to ICCAT
		continue 15 days after the authorization	15 days before	and authority.
		period.	Authorization and	2
		The fishery authority will regularly monitor	continue 15 days	
		the status of VMS transmission on the basis	after end of fishing	
		of at least every hour (1) and any	campaign).	
		interruption of transmission will be acted	1 0 5	
		upon immediately to investigate and solve		
		the problem; if said problem is not resolved		
		within 24 hrs the vessel will be recalled to		
		port.		
8	CPC observers	National observers shall cover 100% of the	Art.14/	
	programme	activity of towing and auxiliary vessels (BFT	Decree #32/2022	
	(para 95-100)	- Other Vessels if any).		
	(Para 70 100)	No national observers on board of catching		
		vessels.		
		For research purposes local researchers		
		may be appointed on board some of the		
		catching vessels.		
9	Regional	Regional observers shall be placed on board	Art.14/	
	observers	all catching vessels authorized to fish BFT in	Decree #32/2022	
	programme	season 2022 on a full deployment (100%)	$\frac{DUUUU \pi JL}{LULL}$	
	(para 101-107)	basis.		
	(para 101-107)	<i>Ja3</i> 13.		
			l	

2. Annual fishing capacity management plan (para 16-21)

In accordance with SCRS recommendations CPC-Libya has endeavoured to keep its fishing capacity at a low level. CPC-Libya shall, in terms of para 21 of Rec. 19-04/21-08, adjust its fishing capacity in a manner commensurate with the 'best catch rates' indicated by the SCRS and the allocated quota to the particular fishing gear (**Table 2**).

3. Annual farming management plan (para 12:22-26), as applicable

In terms of para 22-26 of Rec. 19-04/21-08 Libya has communicated to the ICCAT Secretariat three farms with a total capacity of 1,800 t; no activity however will take place in 2022 due to the security situation.

4. Monitoring, control and inspection plan

a) CPC's monitoring, control and inspection (para 12c)

In accordance with the Fisheries and Aquaculture Act #14/1989, Decree #32/2021, amended by #32/2022 and the Coast Guard and Port Security Act #229/2005 as modified in 2019.

Prior to entry into any port, masters of catching vessels and auxiliary vessels or their representative shall provide the relevant port authorities, at least 4 hours before the estimated time of arrival, with the following:

- i) estimated time of arrival;
- ii) estimate of quantity of bluefin tuna retained on board;
- iii) the information on the geographic area where the catch was taken.

And Port State authorities shall keep a record of all prior notices for the current year.

Fishing Inspectors from the Fishing Authority/Coast Guard shall be trained to this effect.

Given that the larger part of the quota is caught by the purse seine fleet on the high seas and transferred into cages of farms situated in the areas of competence of other CPCs only a minimal percentage can be inspected on arrival/landing in Libyan ports which will not allow for a reliable risk assessment system involving quota, fleet size and fishing effort. However, CPC-Libya will seek cooperation with the farming CPCs receiving fish caught by Libyan catching vessels to obtain further statistics in this regard.

In case of landing in ports of other CPCs, masters of Libyan catching vessels shall submit within 48 hours a landing declaration to the competent authorities of the CPC where the landing takes place and to CPC-Libya. The master of the authorized catching vessel shall be responsible and shall certify the completeness and accuracy of the declaration, which shall indicate, as a minimum requirement, the quantities of bluefin tuna landed and the area where they were caught. All landed catches shall be weighed and not only estimated.

In the case of landings in Libya by catching vessels of other CPCs. CPC-Libya shall send a record of the landing to the flag CPC authority of the fishing vessel within 48 hours after the landing has ended.

a.1) Measures to compliance with quotas

The Fishery Authority will set up a Control Unit on a 24 x 7 basis during the fishing season.

Operators and masters of the authorized fishing vessels shall adhere to paras 63, 65 and 66 and Section A of Annex 2 of Rec. 19-04/21-08 as also paras 86-93 (including Annex 4 and Annex 8) where transfers of live fish are concerned.

Joint Fishing Operations (JFOs) and their respective allocation keys will be notified to ICCAT Secretariat within the stipulated time frame.

Respecting individual quota limits shall be monitored by fishery authorities and cross checked with ROPs on board fishing vessels.

All vessels or JFOs whose quota is exhausted shall be ordered back to port immediately.

All fishing vessels catching BFT shall adhere to the eBCD system.

Catching vessels shall be authorized to transfer their catches only to farming units in CPCs that can guarantee the utilization of stereoscopic systems for assessments of live fish on arrival of towing cages to their farms.

a.2) Enforcement of Fishing Plan

Regulations

Ministerial Decree (issued by the Ministry of Agriculture, Livestock and Marine Wealth) #33/2019, amended by Decree #32/2022 from the Ministry of Marine Wealth adopting Rec. 19-04/21-08 and amending Decree No. 205/2013 to establish a Multi-Annual Recovery Plan for BFT in the Eastern Atlantic and Mediterranean.

Law # 14/1989 which organizes the Fishery and Aquaculture in Libya.

Imposing sanction

Any non-compliance with the regulations regarding BFT fishing operations shall lead to penalties stated in Decree #32/2022/Art. 20 (confiscation of fishing gear, releasing catches, suspending or withdrawal of license, decrease or withdrawal of individual quota). This decree is in force in this year which will give more effective measures.

b) Joint Scheme of International Inspection (para 228-231)

Libya has no plan to participate in the international inspection program due to lack of potentials necessary for such program.

5. Others

Libya Observers Program

National Observers

In 2021 Libya had trained 20 national observers to cover its fishing fleet in accordance with ICCAT Recommendations, those observers will participate this season on board of towing vessels and auxiliary vessels (BFT - Other Vessels if any).

Tuna vessel fleet		Fishi	ng fleet					Fis	shing Cape	acity	
Туре	Best catch rates defined by the SCRS in 2009 (t)	2008	2019	2020	2021	2022	2008	2019	2020	2021	2022
Purse seiner over 40m	70.7	1	0	0	0	0	71	0	0	0	0
Purse seiner between 24 and 40m	49.78	31	15	15	15	15	1543	697	747	747	747
Purse seiner less than 24m	33.68	1	0	0	0	0	34	0	0	0	0
Purse seine total fleet		33	15	15	15	15	1648	697	747	747	747
Longliner over 40m	25	5	0	0	0	0	125	0	0	0	0
Longliner between 24 and 40m	5.68	0	0	0	0	0	0	0	0	0	0
Longliner less than 24m	5	0	0	0	0	0	0	0	0	0	0
Total longline fleet		5	0	0	0	0	125	0	0	0	0
Baitboat	19.8	0	0	0	0	0	0	0	0	0	0
Handline	5	0	0	0	0	0	0	0	0	0	0
Trawler	10	0	0	0	0	0	0	0	0	0	0
Trap	130	0	0	0	0	0	0	0	0	0	0
Small coastal vessels and baitboats from the Azores, Canary Islands and Madeira	N/A										
Other (please specify)	5	0	0	0	0	0	0	0	0	0	0
Total fleet/fishing capacity		38	15	15	15	15	1773	697	747	747	747
Quota							1237	1846	2060	2255	2255
Percentage allocated to by-catch							N/A	0.8%	0.8%	0.8%	0.8%
Adjusted quota (if applicable)	Note: 20 t reserve for any i fleet or overruns of quota i			t might occ	cur in the a	rtisanal		1797	2044	2235	2235
Allowance for sports/recreational (if applicable)							0	0	0	0	0
Under/ overcapacity							536	-1297	-1488	-1488	-1488

MOROCCO

Year of fishing plan: 2022

1. Details of annual fishing plan for catching vessels and traps (para 14-15)

a) Introduction

In accordance with the Recommendations and Resolutions adopted at the 27th Regular Meeting of ICCAT, held online, from 15-23 November, and under paragraph 5 of Rec. 21-08, Morocco's quota is fixed at 3,284 t, which will be distributed among the different operational segments: traps, purse seine tuna vessels targeting bluefin tuna, small coastal vessels and artisanal boats that take bluefin tuna as bycatch. The quota of each segment is established according to the catch history and the number of fishing vessels in the segment.

In accordance with paragraph 7 of Rec. 21-08, Morocco requests a transfer of a volume of 24.65 t (0.75% of the quota) of its unused quota in 2021 to 2022. Therefore, the national adjusted quota will be 3308.65 t.

b) Details of Fishing plan

In accordance with the provisions of the national fishing capacity management plan, as established in Article 16 to 21 of Rec. 21-08, as amended and supplemented, the maximum fishing capacity authorized to directly target bluefin tuna is distributed as follows:

- 18 traps
- 4 tuna purse seine vessels LOA > 40 m, and
- Small coastal vessels and artisanal boats with a fishing license for bycatch during its migration period, and their catches will be counted, as in the past, against the quota allocated to their segment. The fishing gears used by these small coastal vessels and artisanal boats are longline and line. The catches of these vessels are reported in the logbook as well as in the eBCD system.

The total adjusted bluefin tuna fishing quota for the 2022 fishing season is distributed as follows:

- Traps: 2424 t
- Tuna purse seine vessels LOA > 40 m: 440 t
- Bluefin tuna bycatch reserved by small coastal vessels and artisanal boats (longline and handline (HL and LL)): 424.65 t, calculated based on historical bycatch statistics. It should be noted that bycatch in 2021 was 410.26 t).
- A reserve is set aside for the case of potential dead discards of bluefin tuna: 20 t.

It should be noted that the gears used to catch bluefin tuna in Morocco have specific fishing periods.

Among the five bluefin tuna farming facilities authorised, three will be operational in 2022 in accordance with specific conditions and methods which will be determined by the administration on the basis of the regulatory provisions in force. These three farming facilities are linked to authorised traps and vessels.

Fishing conditions will be established within the framework of the annual management plan for the bluefin tuna fishery, which has been updated to take into account the new provisions of the eastern bluefin tuna management plan adopted by the International Commission for the Conservation of Atlantic Tunas.

Morocco undertakes to implement all provisions of Rec. 21-08 during the 2022 fishing campaign which will start in April for the traps segment, while overseeing compliance with the international provisions established within the framework of the Management Plan for Bluefin Tuna in the Eastern Atlantic and Mediterranean.

(per Rec. 21-08) implement laws or regulations (rea applicable) 1 Communication and reporting of catches (para 74-80) - Tuna purse seine vessels have a bound logbook. Ministerial Decision on bluefin tuna of Fobruary 2022. - Catches of small coastal vessels and artisanal boats with a fishing ligeness are recorded in the blgbook and in the eBCD system. - Tap catches are included in fishing logbooks as well as in the eBCD system. - Tap catches are included in fishing logbooks as well as in the eBCD system. - Tap catches are included in fishing logbooks as well as in the eBCD system. - Tap catches are included in fishing blogbooks as of the bluefin tuna fishery are reported to the ICCAT Sceretariat. Ministerial Decision on bluefin tuna of February 2022. 2 Fishery openings (para 28-32) - Bluefin tuna fishing by traps is authorised from 1 April to 31 July. Ministerial Decision on bluefin tuna of February 2022. - Purse seine bluefin tuna fishing in the eastern Atlantic and Mediterranean (LCAT Convention area) during the period from 26 May to 1 July will be authorised. Ministerial Decision on bluefin tuna of February 2022. 3 Minimum size (para 33-35) Fishing in the eastern Mediterranean within the framework of joint fishing from 15 May to 1 July; and/or - Fishing in the fishing from 15 May to 1 July; and/or - Fishing in the fishing from 15 May to 1 July; and/or - Fishing in the fishing from 15 May to 1 July; and/or - Fishing in the fishing from 15 Cm Order of the Ministry of Fishing and Merchant Mar		ICCAT requirement	Explanation of CPC actions taken to	Relevant domestic	Note:
Image: second second base a bound logbook. (as applicable) 1 Communication and reporting of catches (para 74-88) -Tuna purse seine vessels have a bound logbook. Ministerial Decision on bluefin tuna of February 2022. -Catches of small coastal vessels and a ritisanal boats with a fishing license are recorded in the logbook and in the eBCD system. Ministerial Decision on bluefin tuna of February 2022. -Trap catches are included in fishing logbooks as well as in the eBCD system. -Implementation of the electronic bluefin tuna catche documentation programme/eBCD. Ministerial Decision on bluefin tuna catche documentation grogramme/eBCD. -Transmission of bi-weekly bluefin tuna catches. -Dates of closure of the bluefin tuna a of February 2022. 2 Fishery openings (para 28-32) -Bluefin tuna fishing by traps is authorised from 1 April to 31 July. Ministerial Decision on bluefin tuna of February 2022. 2 Fishery openings (para 28-32) -Bluefin tuna fishing: Ministerial Decision on bluefin tuna of He period from 26 May to 1 July will be authorised. 3 Morocco requests a derogation under para 28 of Rec. 21-08 to apply the following periods for purse seine bluefin tuna fishing: Order of the Ministry of Fishing and Merchant Marine Mediteranean Sea is limited to the waters subject to the Sovereignty or jurisfection of Morocco from 1 May to 1 Jup. Order of the Ministry of Fishing and Merchant Marine bluefin tuna weighing besthan 30 kg or with a fork length of less than 115 cm. <th></th> <th></th> <th></th> <th></th> <th>Note.</th>					Note.
1 Communication and reporting of catches (para 74-88) -Tma purse seine vessels have a bound logbook. -Catches of small coastal vessels and artisanal boats with a fishing license are recorded in the logbook and in the eBCD system. - Trap catches are included in fishing logbooks as well as in the eBCD system. - Trap catches are included in fishing logbooks as well as in the eBCD system. - Implementation of the electronic bluefin tuna catch documentation programme/eBCD. - Transmission of bi-weekly bluefin tuna catches. - Dates of closure of the bluefin tuna fishery are reported to the ICCAT Secretariat. Ministerial Decision on bluefin tuna of the eastern Atlantic and Mediterranean (ICCAT Convention area) during the period from 26 May to 1 July will be authorised. 2 Fishery openings (para 28-32) -Bluefin tuna fishing by traps is authorised from 1 April to 31 July. - Purse seine bluefin tuna fishing: - Fishing in the eastern Atlantic and Mediterranean (ICCAT Convention area) during the period from 26 May to 1 July will be authorised. Ministerial Decision on bluefin tuna of fobruary 2022. 3 Minimum size (para 33-35) It is prohibited to catch, retain onbuefin tuna dishing areas of the eastern Atlantic and the Mediterraneas as initied to the waters subject to the sovereignty or jurisdiction of Morocco from 1 May to 15 June Order of the Ministry of Fishing and Merchant Marine bluefin tuna weighing between 8 and 30 kg or 7 individuals caught in authorised for bluefin tuna sweighing between 8 and 30 kg or 7 individuals caught in authorised for bluefin tuna weighing between 8 and 30 kg or 7 individuals caught in authorised for bluefin tuna sweighing between 8 and 30 kg or 7		(per nee. 21 00)	implement	-	
reporting of catches (para 74-88) bound logbook on bluefin tuna of -Catches of small coastal vessels and artisanal boats with a fishing license are recorded in the logbook and in the eBCD system. on bluefin tuna of February 2022. -Trap catches are included in fishing logbooks as well as in the eBCD system. -Trap catches are included in fishing logbooks as well as in the eBCD system. Ministerial Decision on bluefin tuna catch documentation programme/eBCD. -Transmission of biweekly bluefin tuna catches. -Dates of closure of the bluefin tuna fishery are reported to the ICCAT Secretariat. 2 Fishery openings (para 28-32) -Bluefin tuna fishing by traps is authorised from 1 April to 31 July. Ministerial Decision on bluefin tuna of February 2022. 4 -Bluefin tuna fishing in the eastern Atlantic and Mediterranean under para 28 of Rec. 21-08 to apply the following periods for purse seine bluefin tuna fishing in the faamework of joint fishing from 15 May to 1 July and/or Minimum size 3 Minimum size (para 33-35) It is prohibited to catch, retain onobard, tranship, transfer, land, store, sell, display or offer for sata lug or with a fork length of less than 31 kg or with a fork length of less than 115 cm. Order of the Ministry of Fishing and Merchant Marine bluefin tuna weighing between 8 and 30 kg or 78 star 1409 (3) October 115 cm.	1	Communication and	– Tuna nurse seine vessels have a		
(para 74-88) Catches of small coastal vessels and artisanal boats with a fishing license are recorded in the logbook and in the eBCD system. February 2022. - Trap catches are included in fishing logbooks as well as in the eBCD system. Trap catches are included in fishing logbooks as well as in the eBCD system. 	-				
and artisanal boats with a fishing license are recorded in the logbox and in the eBCD system. - Trap catches are included in fishing logboxks as well as in the eBCD system. - Trap catches are included in fishing logboxks as well as in the eBCD system. - Implementation of the electronic bluefin tuna catch documentation programme/eBCD. - Transmission of bi-weekly bluefin tuna fishing in trans fishing hy traps is authorised from 1 April to 31 July. Ministerial Decision on bluefin tuna of February 2022. 2 Fishery openings (para 28-32) -Bluefin tuna fishing by traps is authorised from 1 April to 31 July. Ministerial Decision on bluefin tuna of February 2022. - Purse seine bluefin tuna fishing in the eastern Atlantic and Mediterranean (ICCAT Convention area) during the period from 26 May to 1 July will be authorised. Morocco requests a derogation under para 28 of Rec. 21-08 to apply the following periods for purse seine bluefin tuna fishing from 15 May to 1 July, and/or - Fishing in the eastern Mediterranean within the framework of joint fishing from 15 May to 1 July, and/or - Fishing in the eastern Mediterranean Sea is limited to the waters subject to the sovereignty or jurisdiction of Morocc from 1 May to 15 June. Order of the Ministry of Fishing and store, sell, display or offer for sala bluefin tuna weighing less than 30 kg or with a fork length of less than 315 cm. A 5% maximum bycatch is authorised for bluefin tuna sweighing between 8 and 30 kg or with a fork length of less the minimum trade size of individuals caught in authorised for bluefin tuna supplemented by					
3 Minimum size (para 33-35) 4 5%, maximum bycatch is authorised for bluefin tuna add 30 kg or 75 weighing between 8 and 30 kg or 75		Gran and a start and a start and a start a sta		<u> </u>	
3 Minimum size (para 33-35) Minimum size (para 34-32) Order of the sident (para 33-35)					
3 Minimum size (para 33-35) Minimum size (para 33-35) Minimum size (para 33-35) System. - Trap catches are included in fishing logbooks as well as in the eBCD system. - Implementation of the electronic bluefin tuna catch documentation programme/eBCD. - Transmission of bi-weekly bluefin tuna fishing by traps is authorised from 1 April to 31 July. - Purse scine bluefin tuna fishing in in the eastern Atlantic and Mediterranean (ICCAT Convention area) during the period from 26 May to 1 July will be authorised. Pishing in the eastern Mediterranean within the frame as is limited to the waters subject to the sovereignty or jurisdiction of Morocco from 1 May to 15 June. Minimum size (para 33-35) Minimum size (para 33-35) Minimum by and for bluefin tuna sovereignty or jurisdiction of Morocco from 1 May to 15 June. A 5% maximum bycatch is authorised for bluefin tunas weighing between 8 and 30 kg or 75 words of rob bluefin tunas weighing between 8 and 30 kg or 75 motocan maritime waters as amended waters as amended waters as amended waters as amended 					
 Trap catches are included in fishing logbooks as well as in the eBCD system. Implementation of the electronic bluefin tuna catch documentation programme/eBCD. Transmission of bi-weekly bluefin tuna catches. Dates of closure of the bluefin tuna fishery are reported to the ICCAT Secretariat. Purse seine bluefin tuna fishing by traps is authorised from 1 April to 31 July. Purse seine bluefin tuna fishing in the eastern Atlantic and Mediterranean (ICCAT Convention area) during the period from 26 May to 1 July will be authorised. Morocco requests a derogation under para 28 of Rec. 21-08 to apply the following periods for purse seine bluefin tuna fishing:			•		
Image: Second			-		
Ite eBCD system. - Implementation of the electronic bluefin tuna catch documentation programme/eBCD. - Transmission of bi-weekly bluefin tuna fishing by traps is authorised from 1 April to 31 July.Ministerial Decision on bluefin tuna of February 2022.2Fishery openings (para 28-32)- Bluefin tuna fishing by traps is authorised from 1 April to 31 July. - Purse seine bluefin tuna fishing in the eastern Atlantic and Mediterranean (ICCAT Convention area) during the period from 26 May to 1 July will be authorised.Ministerial Decision on bluefin tuna of February 2022.3Minimum size (para 33-35)- Fishing in the eastern Mediterranean within the framework of joint fishing reas of the eastern Atlantic and the Mediterranean Sea is limited to the waters subject to the sovereignty or jurisdiction of Morocco from 1 May to 15 June.Order of the Ministry of Fishing and Merchant Marine No.1154-88 of 20 safar 1409 (3 Otober 1989) which fixes the minimum trade size of individuals caught in Moroccan maritime weighing between 8 and 30 kg or 75 cm to 15 cm.			-		
3 Minimum size (para 33-35) If is prohibited to catch, retain observed to the framework of joint fishing and store, sell, display or offer for sale bluefin tuna equipment of the store observed for bluefin tuna fishing; Ministerial Decision on bluefin tuna of bluefin tuna fishing by traps is authorised from 1 April to 31 July. 2 Fishery openings (para 28-32) -Bluefin tuna fishing by traps is authorised from 1 April to 31 July. Ministerial Decision on bluefin tuna of February 2022. 9 Purse seine bluefin tuna fishing in the eastern Atlantic and Mediterranean (ICCAT Convention area) during the period from 26 May to 1 July will be authorised. Ministerial Decision on bluefin tuna of February 2022. 8 Morocco requests a derogation under para 28 of Rec. 21-08 to apply the following periods for purse seine bluefin tuna fishing; -Fishing in the eastern Mediterranean sei si limited to the waters subject to the sovereignty or jurisdiction of Morocco from 1 May to 15 June. Order of the Ministry of Fishing and store, sell, display or offer for sale bluefin tuna weighing less than 30 kg or with a fork length of less than 115 cm. Order of the Ministry of Fishing and Merchant Marine No.1154-88 of 20 safar 1409 (3 Ottober 1988) which fixes the minimum trade size of individuals caught in Moroccan maritime weighing between 8 and 30 kg or 75 cm to 115 cm.					
2 Fishery openings (para 28-32) - Dates of closure of the bluefin tuna fishery are reported to the ICCAT Secretariat. Ministerial Decision on bluefin tuna of February 2022. 2 Fishery openings (para 28-32) - Bluefin tuna fishing by traps is authorised from 1 April to 31 July. Ministerial Decision on bluefin tuna of February 2022. 9 - Purse seine bluefin tuna fishing in the eastern Atlantic and Mediterranean (ICCAT Convention area) during the period from 26 May to 1 July will be authorised. Morocco requests a derogation under para 28 of Rec. 21-06 to apply the following periods for purse seine bluefin tuna fishing irom 15 May to 1 July; and/or - Fishing in the eastern Mediterranean as is limited to the waters subject to the sovereignty or jurisdiction of Morocco from 1 May to 15 June. Order of the Ministry of Fishing and store, sell, display or offer for sale bluefin tuna a fork length of less than 115 cm. 3 Minimum size (para 33-35) It is prohibited to catch, retain onboard, tranship, transfer, land, store, sell, display or offer for sale bluefin tuna weighing less than 30 kg or with a fork length of less than 115 cm. Order of the Ministry of Fishing and Merchant Marine No1154-88 of 20 safar 1409 (3 October 1988) which fixes the minimum trade size of individuals caught in Moroccan maritime weighing between 8 and 30 kg or 75 cm to 115 cm.			-		
documentation programme/eBCD. -Transmission of bi-weekly bluefin tuna catches. -Dates of closure of the bluefin tuna fishery are reported to the ICCAT Secretariat. -Bluefin tuna fishing by traps is autorised from 1 April to 31 July. -Purse seine bluefin tuna fishing in the eastern Atlantic and Mediterranean (ICCAT Convention area) during the period from 26 May to 1 July will be authorised. Morocco requests a derogation under para 28 of Rec. 21-08 to apply the following periods for purse seine bluefin tuna fishing: -Fishing in the eastern Mediterranean within the framework of joint fishing from 15 May to 1 July; and/or -Fishing in the fishing areas of the eastern Mediterranean Sea is limited to the waters subject to the sovereignty or jurisdiction of Morocco from 1 May to 15 June. 3 Minimum size (para 33-35) Minimum size with a fork length of less than 30 kg or with a fork length of less than 30 kg or with a fork length of less than 30 kg or with a fork length of less than 30 kg or bulefin tuna weighing best of a 30 kg or bulefin tuna weighing best sen 30 kg or with a fork length of less than 30 kg or bulefin tuna weighing best sen 30 and supplemented by					
3 Minimum size (para 33-35) Minimum size (para 33-35) Pishery openings (para 33-35) Minimum size (para 33-35)					
-Transmission of bi-weekly bluefin tuna catches. -Dates of closure of the bluefin tuna fishery are reported to the ICCAT Secretariat. 2 Fishery openings (para 28-32) -Bluefin tuna fishing by traps is authorised from 1 April to 31 July. Ministerial Decision on bluefin tuna of February 2022. 9 -Purse seine bluefin tuna fishing in the eastern Atlantic and Mediterranean (ICCAT Convention area) during the period from 26 May to 1 July will be authorised. Morocco requests a derogation under para 28 of Rec. 21-08 to apply the following periods for purse seine bluefin tuna fishing: - Fishing in the eastern Mediterranean within the framework of joint fishing areas of the eastern Atlantic and Mediterranean Sea is limited to the waters subject to the sovereignty or jurisdiction of Morocco from 1 May to 15 June. Order of the Ministry of Fishing and Merchant Marine No. 1154-88 of 20 safar 1409 (3 October 1988) which fixes the minimum trade size of in dividuals caught in weighing between 8 and 30 kg or 75 cm to 115 cm.					
2 Fishery openings (para 28-32) -Bluefin tuna fishing by traps is authorised from 1 April to 31 july. Ministerial Decision on bluefin tuna of February 2022. 2 Fishery openings (para 28-32) -Bluefin tuna fishing by traps is in the eastern Atlantic and Mediterranean (ICCAT Convention area) during the period from 26 May to 1 July will be authorised. Morocco requests a derogation under para 28 of Rec. 21-08 to apply the following periods for purse seine bluefin tuna fishing: -Fishing in the eastern Mediterranean within the framework of joint fishing areas of the eastern Atlantic and the Mediterranean Sea is limited to the waters subject to the sovereignty or jurisdiction of Morocco from 1 May to 15 June. Order of the Ministry of Fishing and Merchant Marine No.1154-88 of 20 sig or with a fork length of less than 30 kg or with a fork length of less than 115 cm. 3 Minimum size (para 33-35) It is prohibited to catch, retain onboard, tranship, transfer, land, store, sell, display or offer for sale bluefin tuna weighing less than 30 kg or with a fork length of less than 115 cm. Order of the Ministry of Fishing and Merchant Marine No.1154-88 of 20 sig ari 1409 (3 October 1988) which fixes the minimum trade size of individuals caught in Moroccan maritime waters as amended and supplemented by					
- Dates of closure of the bluefin tuna fishery are reported to the ICCAT Secretariat. Ministerial Decision on bluefin tuna of February 2022. 2 Fishery openings (para 28-32) - Bluefin tuna fishing by traps is authorised from 1 April to 31 July. Ministerial Decision on bluefin tuna of February 2022. - Purse seine bluefin tuna fishing in the eastern Atlantic and Mediterranean (ICCAT Convention area) during the period from 26 May to 1 July will be authorised. Morocco requests a derogation under para 28 of Rec. 21-08 to apply the following periods for purse seine bluefin tuna fishing: - Fishing in the eastern Mediterranean within the framework of joint fishing from 15 May to 1 July; and/or - Fishing in the eastern Mediterranean Sea is limited to the eastern Atlantic and the Mediterranean Sea is limited to the waters subject to the sovereignty or jurisdiction of Morocco from 1 May to 15 June. Order of the Ministry of Fishing and Merchant Marine No.1154-88 of 20 safar 1409 (3 October 1988) which fixes the minimum trade size of individuals caught in Moroccan maritime weighing between 8 and 30 kg or 75	ı.				
2Fishery openings (para 28-32)-Bluefin tuna fishing by traps is authorised from 1 April to 31 July. -Purse seine bluefin tuna fishing in the eastern Atlantic and Mediterranean (ICCAT Convention area) during the period from 26 May to 1 July will be authorised.Ministerial Decision on bluefin tuna of February 2022.Morecco requests a derogation under para 28 of Rec. 21-08 to apply the following periods for purse seine bluefin tuna fishing: - Fishing in the eastern Mediterranean within the framework of joint fishing from 15 May to 1 July; and/or - Fishing in the fishing areas of the eastern Atlantic and the Mediterranean Sea is limited to the waters subject to the sovereignty or jurisdiction of Morocco from 1 May to 15 June.Order of the Ministry of Fishing and Merchant Marine No.1154-88 of 20 safar 1409 (3 October 1988) which fixes the minimum trade size of individuals caught in Mutorised for bluefin tunas weighing between 8 and 30 kg or 75	1				
ICCAT Secretariat.2Fishery openings (para 28-32)-Bluefin tuna fishing by traps is authorised from 1 April to 31 July. - Purse seine bluefin tuna fishing in the eastern Atlantic and Mediterranean (ICCAT Convention area) during the period from 26 May to 1 July will be authorised.Ministerial Decision on bluefin tuna of February 2022.Morocco requests a derogation under para 28 of Rec. 21-08 to apply the following periods for purse seine bluefin tuna fishing: - Fishing in the eastern Mediterranean within the framework of joint fishing from 15 May to 1 July; and/or - Fishing in the fishing areas of the eastern Atlantic and the Mediterranean Sea is limited to the waters subject to the sovereignty or jurisdiction of Morocco from 1 May to 15 June.Order of the Ministry of Fishing and Morita Marine No. 1154-88 of 20 safar 1409 (3 October 115 cm.3Minimum size (para 33-35)It is prohibited to catch, retain onboard, tranship, transfer, land, store, sell, display or offer for sale Hor for bluefin tuna weighing less than 30 kg or with a fork length of less than 115 cm.Order of the Ministry of Fishing and Moroccan maritime waters as amended and supplemented by	ı.				
2 Fishery openings (para 28-32) Bluefin tuna fishing by traps is authorised from 1 April to 31 July. Ministerial Decision on bluefin tuna of February 2022. Purse seine bluefin tuna fishing in the eastern Atlantic and Mediterranean (ICCAT Convention area) during the period from 26 May to 1 July will be authorised. Morocco requests a derogation under para 28 of Rec. 21-08 to apply the following periods for purse seine bluefin tuna fishing: - Fishing in the eastern Mediterranean within the framework of joint fishing from 15 May to 1 July; and/or -Fishing in the fastern Mediterranean Sea is limited to the waters subject to the sovereignty or jurisdiction of Morocco from 1 May to 15 June. 3 Minimum size (para 33-35) It is prohibited to catch, retain onboard, tranship, transfer, land, store, sell, display or offer for sale bluefin tuna weighing less than 30 kg or with a fork length of less than 115 cm. Order of the Ministry of Fishing and Merchant Marine No.1154-88 of 20 safar 1409 (3 October 1988) which fixes the minimum trade size of individuals caught in Moroccan maritime weighing between 8 and 30 kg or 75 cm to 115 cm.	l				
(para 28-32) authorised from 1 April to 31 July. on bluefin tuna of February 2022. Purse seine bluefin tuna fishing in the eastern Atlantic and Mediterranean (ICCAT Convention area) during the period from 26 May to 1 July will be authorised. on bluefin tuna of February 2022. Morocco requests a derogation under para 28 of Rec. 21-08 to apply the following periods for purse seine bluefin tuna fishing: - - Fishing in the eastern Mediterranean within the framework of joint fishing from 15 May to 1 July; and/or - - Fishing in the fishing areas of the eastern Atlantic and the Mediterranean Sea is limited to the waters subject to the sovereignty or jurisdiction of Morocco from 1 May to 15 June. Order of the Ministry of Fishing and store, sell, display or offer for sale bluefin tuna weighing less than 30 kg or with a fork length of less than 115 cm. Order of the Ministry of Fishing and Merchant Marine No. 1154-88 of 20 safar 1409 (3 October 1988) which fixes the minimum trade size of individuals caught in Moroccan maritime waters as amended and supplemented by	2	Fishery openings		Ministerial Decision	
July. - Purse seine bluefin tuna fishing in the eastern Atlantic and Mediterranean (ICCAT Convention area) during the period from 26 May to 1 July will be authorised. February 2022. Morocco requests a derogation under para 28 of Rec. 21-08 to apply the following periods for purse seine bluefin tuna fishing: - - Fishing in the eastern Mediterranean within the framework of joint fishing from 15 May to 1 July; and/or - Fishing in the fishing areas of the eastern Atlantic and the Mediterranean Sea is limited to the waters subject to the sovereignty or jurisdiction of Morocco from 1 May to 15 June. Order of the Ministry of of Fishing and Merchant Marine No. 1154-88 of 20 safar 1409 (3 October 115 cm. Minimum size (para 33-35) It is prohibited to catch, retain onboard, tranship, transfer, land, store, sell, display or offer for sale bluefin tuna weighing less than 30 kg or with a fork length of less than 115 cm. Order of the Ministry of Fishing and Merchant Marine No. 1154-88 of 20 safar 1409 (3 October 1980) which fixes the minimum trade size of individuals caught in Moroccan maritime waters as amended and supplemented by	2				
 Purse seine bluefin tuna fishing in the eastern Atlantic and Mediterranean (ICCAT Convention area) during the period from 26 May to 1 July will be authorised. Morocco requests a derogation under para 28 of Rec. 21-08 to apply the following periods for purse seine bluefin tuna fishing: Fishing in the eastern Mediterranean within the framework of joint fishing from 15 May to 1 July; and/or Fishing in the fishing areas of the eastern Atlantic and the Mediterranean Sea is limited to the waters subject to the sovereignty or jurisdiction of Morocco from 1 May to 15 June. It is prohibited to catch, retain onboard, tranship, transfer, land, store, sell, display or offer for sale bluefin tuna weighing less than 30 kg or with a fork length of less than 115 cm. A 5% maximum bycatch is authorised for bluefin tuna weighing between 8 and 30 kg or 7 cm to 115 cm. 		(para 20-52)			
3 Minimum size (para 33-35) It is prohibited to catch, retain onboard, tranship, tran				1 coruary 2022.	
Mediterranean(ICCAT Convention area) during the period from 26 May to 1 July will be authorised.Morocco requests a derogation under para 28 of Rec. 21-08 to apply the following periods for purse seine bluefin tuna fishing: - Fishing in the eastern Mediterranean within the framework of joint fishing from 15 May to 1 July; and/or - Fishing in the fishing areas of the eastern Atlantic and the Mediterranean Sea is limited to othe waters subject to the sovereignty or jurisdiction of Morocco from 1 May to 15 June.Minimum size (para 33-35)It is prohibited to catch, retain onboard, tranship, transfer, land, store, sell, display or offer for sale bluefin tuna weighing less than 30 kg or with a fork length of less than 115 cm.Order of the Ministry of Fishing and Merchant Marine No.1154-88 of 20 safar 1409 (3 October 1988) which fixes the minimum trade size of individuals caught in authorised for bluefin tunas weighing between 8 and 30 kg or 75 cm to 115 cm.					
Convention area) during the period from 26 May to 1 July will be authorised.Morocco requests a derogation under para 28 of Rec. 21-08 to apply the following periods for purse seine bluefin tuna fishing: 					
3Minimum size (para 33-35)It is prohibited to catch, retain onboard, tranship, transfer, land, store, sell, display or offer for sale bluefin tuna weighing less than 30 kg or with a fork length of less than under sa a amended authorised for bluefin tuna weighing between 8 and 30 kg or 75 cm to 115 cm.Order of the Ministry of Fishing and Morocca maritime waters as amended and 30 kg or 75 cm to 115 cm.					
 will be authorised. Worocco requests a derogation under para 28 of Rec. 21-08 to apply the following periods for purse seine bluefin tuna fishing: Fishing in the eastern Mediterranean within the framework of joint fishing from 15 May to 1 July; and/or Fishing in the fishing areas of the eastern Atlantic and the Mediterranean Sea is limited to the waters subject to the sovereignty or jurisdiction of Morocco from 1 May to 15 June. Minimum size (para 33-35) Minimum size int is prohibited to catch, retain onboard, tranship, transfer, land, store, sell, display or offer for sale bluefin tuna weighing less than 30 kg or with a fork length of less than 115 cm. A 5% maximum bycatch is authorised for bluefin tunas weighing between 8 and 30 kg or 75 cm to 115 cm. Moroccan maritime waters as amended and supplemented by 					
Morocco requests a derogation under para 28 of Rec. 21-08 to apply the following periods for purse seine bluefin tuna fishing: - Fishing in the eastern Mediterranean within the framework of joint fishing from 15 May to 1 July; and/or - Fishing in the fishing areas of the eastern Atlantic and the Mediterranean Sea is limited to the waters subject to the sovereignty or jurisdiction of Morocco from 1 May to 15 June.Order of the Ministry of Fishing and Merchant Marine No. 1154-88 of 20 safar 1409 (3 October 115 cm.Minimum size (para 33-35)It is prohibited to catch, retain onboard, tranship, transfer, land, store, sell, display or offer for sale bluefin tuna weighing less than 30 kg or with a fork length of less than 115 cm.Order of the Ministry of Fishing and Merchant Marine No. 1154-88 of 20 safar 1409 (3 October 1988) which fixes the minimum trade size of individuals caught in Moroccan maritime weighing between 8 and 30 kg or 75 cm to 115 cm.					
 under para 28 of Rec. 21-08 to apply the following periods for purse seine bluefin tuna fishing: Fishing in the eastern Mediterranean within the framework of joint fishing from 15 May to 1 July; and/or Fishing in the fishing areas of the eastern Atlantic and the Mediterranean Sea is limited to the waters subject to the sovereignty or jurisdiction of Morocco from 1 May to 15 June. Minimum size (para 33-35) Minimum size (para 33-35) It is prohibited to catch, retain onboard, tranship, transfer, land, store, sell, display or offer for sale bluefin tuna weighing less than 30 kg or with a fork length of less than 115 cm. A 5% maximum bycatch is authorised for bluefin tunas weighing between 8 and 30 kg or 75 cm to 115 cm. 			win be authorised.		
 under para 28 of Rec. 21-08 to apply the following periods for purse seine bluefin tuna fishing: Fishing in the eastern Mediterranean within the framework of joint fishing from 15 May to 1 July; and/or Fishing in the fishing areas of the eastern Atlantic and the Mediterranean Sea is limited to the waters subject to the sovereignty or jurisdiction of Morocco from 1 May to 15 June. Minimum size (para 33-35) Minimum size (para 33-35) It is prohibited to catch, retain onboard, tranship, transfer, land, store, sell, display or offer for sale bluefin tuna weighing less than 30 kg or with a fork length of less than 115 cm. A 5% maximum bycatch is authorised for bluefin tunas weighing between 8 and 30 kg or 75 cm to 115 cm. 			Morocco requests a derogation		
apply the following periods for purse seine bluefin tuna fishing: 					
 a Minimum size (para 33-35) A 5% maximum bycatch is authorised for bluefin tuna weighing between 8 and 30 kg or 75 cm to 115 cm. 			-		
 Fishing in the eastern Mediterranean within the framework of joint fishing from 15 May to 1 July; and/or Fishing in the fishing areas of the eastern Atlantic and the Mediterranean Sea is limited to the waters subject to the sovereignty or jurisdiction of Morocco from 1 May to 15 June. Minimum size (para 33-35) Minimum size (para 33-35) Minimum size (para 33-35) A 5% maximum bycatch is authorised for bluefin tunas weighing between 8 and 30 kg or 75 cm to 115 cm. 					
Mediterranean within the framework of joint fishing from 15 May to 1 July; and/or - Fishing in the fishing areas of the eastern Atlantic and the Mediterranean Sea is limited to the waters subject to the sovereignty or jurisdiction of Morocco from 1 May to 15 June.3Minimum size (para 33-35)It is prohibited to catch, retain onboard, tranship, transfer, land, store, sell, display or offer for sale bluefin tuna weighing less than 30 kg or with a fork length of less than 115 cm.Order of the Ministry of Fishing and Merchant Marine No. 1154-88 of 20 safar 1409 (3 October 1988) which fixes the minimum trade size of i individuals caught in Moroccan maritime weighing between 8 and 30 kg or 75 cm to 115 cm.			Paroo como craom cana norm8.		
Mediterranean within the framework of joint fishing from 15 May to 1 July; and/or - Fishing in the fishing areas of the eastern Atlantic and the Mediterranean Sea is limited to the waters subject to the sovereignty or jurisdiction of Morocco from 1 May to 15 June.3Minimum size (para 33-35)It is prohibited to catch, retain onboard, tranship, transfer, land, store, sell, display or offer for sale bluefin tuna weighing less than 30 kg or with a fork length of less than 115 cm.Order of the Ministry of Fishing and Merchant Marine No. 1154-88 of 20 safar 1409 (3 October 1988) which fixes the minimum trade size of i individuals caught in Moroccan maritime weighing between 8 and 30 kg or 75 cm to 115 cm.			– Fishing in the eastern		
15 May to 1 July; and/or 					
15 May to 1 July; and/or 					
 Fishing in the fishing areas of the eastern Atlantic and the Mediterranean Sea is limited to the waters subject to the sovereignty or jurisdiction of Morocco from 1 May to 15 June. Minimum size (para 33-35) It is prohibited to catch, retain onboard, tranship, transfer, land, store, sell, display or offer for sale bluefin tuna weighing less than 30 kg or with a fork length of less than 115 cm. A 5% maximum bycatch is authorised for bluefin tunas weighing between 8 and 30 kg or 75 cm to 115 cm. 			, 3		
Image: state s					
Mediterranean Sea is limited to the waters subject to the sovereignty or jurisdiction of Morocco from 1 May to 15 June.Minimum size (para 33-35)It is prohibited to catch, retain onboard, tranship, transfer, land, store, sell, display or offer for sale bluefin tuna weighing less than 30 kg or with a fork length of less than 115 cm.Order of the Ministry of Merchant Marine No. 1154-88 of 20 safar 1409 (3 October 1988) which fixes the minimum trade size of individuals caught in Moroccan maritime weighing between 8 and 30 kg or 75 cm to 115 cm.					
Image: select of the sovereignty or jurisdiction of Morocco from 1 May to 15 June.Order of the Ministry or jurisdiction of Morocco from 1 May to 15 June.Image: select of the Ministry (para 33-35)It is prohibited to catch, retain onboard, tranship, transfer, land, store, sell, display or offer for sale bluefin tuna weighing less than 30 kg or with a fork length of less than 115 cm.Order of the Ministry of Fishing and Merchant Marine safar 1409 (3 October 1988) which fixes the minimum trade size of individuals caught in weighing between 8 and 30 kg or 75 cm to 115 cm.					
Sovereignty or jurisdiction of Morocco from 1 May to 15 June.Order of the Ministry3Minimum size (para 33-35)It is prohibited to catch, retain onboard, tranship, transfer, land, store, sell, display or offer for sale bluefin tuna weighing less than 30 kg or with a fork length of less than 115 cm.Order of the Ministry of Fishing and Merchant Marine safar 1409 (3 October 1988) which fixes the minimum trade size of individuals caught in authorised for bluefin tunas weighing between 8 and 30 kg or 75 cm to 115 cm.Order of the Ministry of Fishing and Merchant Marine No. 1154-88 of 20 safar 1409 (3 October 1988) which fixes the minimum trade size of individuals caught in authorised for bluefin tunas weighing between 8 and 30 kg or 75 cm to 115 cm.					
Minimum size (para 33-35)It is prohibited to catch, retain onboard, tranship, transfer, land, store, sell, display or offer for sale bluefin tuna weighing less than 30 kg or with a fork length of less than 115 cm.Order of the Ministry of Fishing and Merchant MarineA 5% maximum bycatch is authorised for bluefin tunas weighing between 8 and 30 kg or 75 cm to 115 cm.No. 1154-88 individuals caught in Moroccan maritime waters as amended and supplemented by					
 Minimum size (para 33-35) It is prohibited to catch, retain onboard, tranship, transfer, land, store, sell, display or offer for sale bluefin tuna weighing less than 30 kg or with a fork length of less than 115 cm. A 5% maximum bycatch is authorised for bluefin tunas weighing between 8 and 30 kg or 75 cm to 115 cm. Order of the Ministry of Fishing and Merchant Marine No. 1154-88 of 20 safar 1409 (3 October 1988) which fixes the minimum trade size of individuals caught in Moroccan maritime waters as amended and supplemented by 					
(para 33-35)onboard, tranship, transfer, land, store, sell, display or offer for sale bluefin tuna weighing less than 30 kg or with a fork length of less than 115 cm.ofFishingand MerchantA 5% maximum bycatch weighing between 8 and 30 kg or 75 cm to 115 cm.ofFishingand MerchantMarine Marine No. 1154-88ofA 5% maximum bycatch weighing between 8 and 30 kg or 75 cm to 115 cm.ofFishingand MerchantMarine Marine Marine No. 1154-88	3	Minimum size		Order of the Ministry	
store, sell, display or offer for sale bluefin tuna weighing less than 30 kg or with a fork length of less than 115 cm. A 5% maximum bycatch is authorised for bluefin tunas weighing between 8 and 30 kg or 75 cm to 115 cm. A 5% maximum bycatch is authorised for bluefin tunas weighing between 8 and 30 kg or 75 cm to 115 cm. A 5% maximum bycatch is authorised for bluefin tunas weighing between 8 and 30 kg or 75 cm to 115 cm. A 5% maximum bycatch is authorised for bluefin tunas weighing between 8 and 30 kg or 75 cm to 115 cm. A 5% maximum bycatch is authorised for bluefin tunas weighing between 8 and 30 kg or 75 cm to 115 cm.		(para 33-35)		5	
bluefin tuna weighing less than 30 kg or with a fork length of less than 115 cm. A 5% maximum bycatch is authorised for bluefin tunas weighing between 8 and 30 kg or 75 cm to 115 cm. No. 1154-88 of 20 safar 1409 (3 October 1988) which fixes the minimum trade size of individuals caught in Moroccan maritime waters as amended and supplemented by		-		e	
kg or with a fork length of less than 115 cm.safar 1409 (3 October 1988) which fixes the minimum trade size of individuals caught in authorised for bluefin tunas weighing between 8 and 30 kg or 75 cm to 115 cm.safar 1409 (3 October 1988) which fixes the minimum trade size of individuals caught in waters as amended and supplemented by				No. 1154-88 of 20	
115 cm.1988) which fixes the minimum trade size of individuals caught in authorised for bluefin tunas weighing between 8 and 30 kg or 75 cm to 115 cm.1988) which fixes the minimum trade size of individuals caught in Moroccan maritime waters as amended and supplemented by				safar 1409 (3 October	
A 5% maximum bycatch is authorised for bluefin tunas weighing between 8 and 30 kg or 75 cm to 115 cm. minimum trade size of individuals caught in Moroccan maritime waters as amended and supplemented by					
A 5% maximum bycatch is individuals caught in authorised for bluefin tunas Moroccan maritime weighing between 8 and 30 kg or 75 waters as amended cm to 115 cm. and supplemented by					
authorised for bluefin tunas Moroccan maritime weighing between 8 and 30 kg or 75 cm to 115 cm. Moroccan maritime waters as amended and supplemented by			A 5% maximum bycatch is		
weighing between 8 and 30 kg or 75waters as amendedcm to 115 cm.and supplemented by				-	
cm to 115 cm. and supplemented by					
				Order No. 4132-19	

including %	-	All bluefin tuna that is smaller than the minimum size would be recorded and deducted from the quota allocated to Morocco. Vessels that take bluefin tuna as bycatch are authorised to retain, at any time, bluefin tuna representing less than 20% of the total annual catch in weight or number of specimens. Bycatch (20%) taken by small coastal boats and artisanal boats, using longline and handline are calculated on an annual basis, and are counted and deducted from the national quota allocated by ICCAT.	dated 26 December 2019. This order is also applicable to the high seas in the ICCAT Convention area. Ministerial Decision on bluefin tuna of February 2022.
5 Recreationa sport fisher (para 38-46	ies)	Currently sport and recreational fishing is not authorised.	
6 Transshipm (para 89-94	ent	Prohibition on at-sea transhipment. Only transhipment in port is authorised. Transhipment is authorised only at the ports designated to this effect, in accordance with all the provisions of ICCAT Recommendations. In-port transhipment operations of bluefin tuna are subject to inspection.	Dahir No. 1-14-95 of12May2014concerned with thepromulgation of LawNo. 15-12 on theprevention and fightagainstillegal,unreportedandunregulated fishingand amending andsupplementingthedahir concerned withLaw No. 1-73-255 of27chaoual1393(23 November 1973)forming the regulationon maritime fishing.Decree No. 455.17.2 of26 April 2018 for thecompliance of certainprovisions of Law No.15-12on theprevention and fightagainstillegal,unreportedandunregulated fishingpublished in theOfficial Bulletin dated17 May.Decree No. 2.17.456 of15 March 2018 for thecompliance of certainprovisions of DecreeNo. 1-73-255 dated 23November1973forming the regulationon maritime fishing.

7	VMS (para 218-224)	Obligation to have onboard a	Decree No. 2.18.104
		functional positioning and tracking	dated 2 rabbi II 1440
		device.	(10 December 2018)
			amending and
		The transmission of VMS data of	supplementing Decree
		fishing vessels of 15 m or more	No. 2-09-674 of 30
		registered in the ICCAT record start	rabbi I 1431 (17
		at least 5 days before the	March 2010)
		authorised period and continue 5	establishing the
		days after this period, unless the	conditions and
		vessel is deregistered from the list	methods for
		of authorised vessels.	installation and use
			onboard of fishing
		The transmission of this VMS data is	vessels of a
		guaranteed:	positioning and
			tracking system which
		-Every hour for purse seiners and	continues to use
		tow vessels;	satellite
			communications to
		-Every two hours for other vessels.	transmit data.
			Decree No. 574-19 of
			29 joumada II 1440 (7
			March 2019) on the
			fishing vessel
			positioning and
			ongoing tracking
			device.
8	CPC Observer	Presence of onboard observers.	
	programme	-Towing vessel: 100%	
	(para 95-100)	-Trap: harvest 100%	
9	Regional Observer	Presence of onboard observers:	
	programme	-Transfer of live bluefin tuna from	
	(para 101-107)	the trap to the farming facilities:	
		100%.	
		-Caging and harvesting in farms:	
		100%.	
		-Tuna purse seiners: 100%.	

List of designated port for landing and transhipment of bluefin tuna for the 2022 season: Agadir, Casablanca, Dakhla, Kenitra, Laayoune, Larache and Tanger Ville.

List of ports designated only for landing bluefin tuna for the 2022 season: Al Hoceima, Asilah, Boujdour, Eljadida, Essaouira, Jebha, Jorf Lasfar, Ksar Sghir, Mdiq, Mohammedia, Nador, Safi, Sidi Ifni, Tarfaya, Ras kebdana and TanTan.

List of ports designated only for transhipment of bluefin tuna for the 2022 season: Tanger-Med.

The details of these lists of ports is provided in CP47 annexed to this plan.

2. Annual Fishing Capacity Management Plan (para 16-21)

The number of fishing vessels and the corresponding fishing capacity are reported in the attached table.

3. Annual farming management plan (para 12 and 22-26), if applicable

Morocco hereby reserves the right to submit, if applicable, revised farming management plans to the Secretariat by 1 June 2022, in accordance with paragraph 24 of the ICCAT Recommendation 19-04 establishing a multi-annual management plan for bluefin tuna in the eastern Atlantic and the Mediterranean.

In addition, it should be signaled that no carryover of caged live bluefin tuna is authorised.

Morocco's farming capacity management plan for 2022 is as follows:

- Farming facilities authorized to be operational: 3 farms;
- These three farms are associated to traps and authorised vessels (as indicated in the first page).

Farm name	Nº FFB ICCAT	Geographic	Wild	Capacity (t)
		coordinates	input (t) *	
BLUE FARM	AT001MAR00002	Point A:	1,461	3,000
		Lat: 35°18'17,00"N		
		Long: 006°11'19,00"W		
		Point B:		
		Lat: 35°19'17,00"N		
		Long: 006°11'19,00"W		
		Point C:		
		Lat: 35°19'17,00"N		
		Long: 006°10'47,20"W		
		Point D:		
		Lat: 35°18'17,00"N		
		Long: 006°10'47,20"W		
LA LEVANTADA	AT001MAR00003	Point A:	597	1,500
		Lat: 35°18'10,00"N		
		Long: 006°10'31,00"W		
		Point B:		
		Lat: 35°19'10,00"N		
		Long: 006°10'31,00"W		
		Point C:		
		Lat: 35°19'10,00"N		
		Long: 006°10'01,50"W		
		Point D:		
		Lat: 35°18'10,00"N		
		Long: 006°10'01,50"W		
PESBAK FISH	AT001MAR00004	Point A:	826	1,500
		Lat: 35°19',23''N		
		Long: 06°10'35''W		
		Point B:		
		Lat: 35°20',27''N		
		Long: 06°10',30''W		
		Point C:		
		Lat: 35°20',24''N		
		Long: 06°09,28"W		
		Point D:		
		Lat: 35°19',21''N		
		Long: 06°09',33''W		
Total			2,884	6,000

* Approximate and provisional estimation.

- Total amount per farm carried over from previous year: 0

This farming capacity management plan may be revised and communicated to the ICCAT Secretariat at least one working day before exercise of the activity corresponding to that modification, in compliance with the provisions of para 15, Rec. 21-08.

4. Monitoring, control and inspection plan

a) CPC's monitoring, control and inspection (para 12c)

Competent control authority of Morocco, attached to the Department of Maritime Fisheries, responsible for implementation of this monitoring, control and inspection plan						
Directorate of C	Directorate of Control of Maritime Fisheries Activities					
	List of contacts					
Surname and first name	E-mail address					
CHAFAI ELALAOUI NADIR	CHAFAI.ELALAOUI@mpm.gov.ma					
BOUAAMRI MOUNIR	bouaamri@mpm.gov.ma					
KECHA YOUSSEF	youssef.kecha@mpm.gov.ma					

Fishery monitoring, control and observation will be carried out in accordance with the national regulation and ICCAT Recommendations in force through the use of the control and surveillance methodology for bluefin tuna fishery activities in 2022.

This methodology is part of the framework for implementation of national maritime fishery control activities. It includes measures for compliance with ICCAT provisions on control and inspection, in particular, those of Rec. 21-08 amending Rec. 19-04 amending Rec. 18-02. This methodology therefore includes measures related to the following actions:

Prior notification of landings

 Maintain records for monitoring prior notifications to port entry transmitted by all catch, transformation and support vessels that carry onboard catches equivalent or superior to three fishes or a ton;

Monitoring and control of landings

- Systematic monitoring and control of landings of the coastal and artisanal fleet which must be effectively weighed before first sale. Compliance with the catch documentation system, which is implemented nationally, is also mandatory. This national documentation system enables control through direct systematic cross-checking between the catch declaration on landing and data from first sale, and is an additional tool for verifying validation of documents of the eBCD process;

Monitoring and control of harvesting operations in traps and farming facilities

 Monitoring and control of harvesting operations in traps and farming facilities, in particular in the presence of regional and/or national observers in accordance with the provisions of Recommendation 21-08;

Monitoring and control of live bluefin tuna transfer and caging operations

 Monitoring and control of bluefin tuna transfer operations and caging operations in farming facilities are supported in particular by the presence of regional and/or national observers in accordance with the provisions of Recommendation 21-08, recording of transfer operations using conventional cameras and recording of caging operations using conventional cameras and stereoscopic cameras in accordance with the conditions established in Rec. 21-08;

Random controls in farming facilities

 Random control of at least 10% of number of cages on each farm after the conclusion of caging operations. These controls are carried out on the internal traceability system implemented by the fattening farm and also by transfer operation followed by a control camera for verification of the number of bluefin tuna transferred;

VMS

 VMS surveillance of relevant fishing vessels carried out by the FMC of the Fisheries Department with online real time availability of position data for the regional maritime fisheries administration (Maritime Fisheries Delegations);

Bluefin tuna catch documentation

 Establishment of a procedure to report and record information regarding catch, transfer and caging, in particular, through implementation of the catch documentation programme (eBCD);

Port inspection

 Compliance with provisions on port inspection measures for foreign vessels, and fulfilment of international commitments by the Kingdom of Morocco with the International Commission for the Conservation of Atlantic Tunas.

At-sea surveillance

 At-sea surveillance is also performed by other authorities to which powers have been conferred by the national regulation.

Measures for sealing cages

 Morocco will implement measures for sealing bluefin tuna cages as soon as Recommendation 21-08 enters into force and when the ICCAT sealing model (in accordance with Annex 14) is adopted.

b) Joint International inspection Plan (plan 228-231)

The Kingdom of Morocco has four vessels that could operate outside the national EEZ. There will not be an inspection vessel.

It should be noted that these four vessels will embark ICCAT observers, in accordance with the provisions of ICCAT recommendations.

5. Others

Regarding research and in accordance with paragraph 27 of Rec. 21-08, the Kingdom of Morocco intends to continue with its study on growth rate of fattened bluefin tuna in 2022, based on measures of stereoscopic cameras and size sampling both at caging and at the end of the fattening season.

Moreover, it is foreseen that this study on growth rate be supplemented by a pilot study based on automated size measurements and fish weights using artificial intelligence, capitalising on the expertise of two international companies specialising in this area, and with the financial support of the ICCAT/JCAP project. This project will be coordinated jointly by the National Institute of Fisheries Research and ICCAT/JCAP project.

INTERSESSIONAL MEETING OF PANEL 2 - ONLINE, MARCH 2022

Tuna vessel fleet			Fishi	ng fleet					Fishing cap	acity	
Туре	Best catch rates defined by the SCRS in 2009 (t)	2008	2019	2020	2021	2022	2008	2019	2020	2021	2022
Purse seiner over 40 m	70.7	1	2	4	4	4	70.7	141.4	282.8	282.8	282.8
Purse seiner between 24 and 40 m	49.78	3	0	0	0	0	14.4	0	0	0	0
Purse seiner less than 24 m	33.68	0	0	0	0	0	0	0	0	0	0
Total purse seine fleet		4	2	4	4	4	220.1	141.4	282.8	282.8	282.8
Longliner over 40 m	25	0	0	0	0	0	0	0	0	0	0
Longliner between 24 and 40 m	5.68	0	0	0	0	0	0	0	0	0	0
Longliner less than 24 m	5	0	0	0	0	0	0	0	0	0	0
Total longline fleet		0	0	0	0	0	0	0	0	0	0
Baitboat	19.8	0	0	0	0	0	0	0	0	0	0
Handline	5	0	0	0	0	0	0	0	0	0	0
Trawler	10	0	0	0	0	0	0	0	0	0	0
Тгар	130	15	17	18	18	18	1950	2210	2340	2340	2340
Small coastal vessels and baitboats from Azores, Canary Islands and Madeira	Not applicable		0	0	0	0		0	0	0	0
Other (please specify) Bycatch by small coastal vessels and artisanal boats and potential dead discards of bluefin tuna	5	*	*	*	*	*	80*	359*	420*	454.91*	444.65*
Total fleet / fishing capacity		19	19	22	22	22	2250.1	2710	3042.8	3077.71	3067.45
Quota		2729	2948	3284	3284	3284	2729	2948	3284	3284	3284
Percentage allocated to bycatch							3	12.18	12.04	13.71	13.44
Adjusted quota (if necessary)		2729	2948	3488.62	3318.91	3308.65	2729	2948	3488.62	3318.91	3308.65
Allowance for sports/recreational (if applicable)		0	0	0	0	0	0	0	0	0	0
Under/overcapacity							-478.9	-238	-445.82	-241.2	-241.2

* This amount corresponds to bycatch taken by small coastal vessels and artisanal boats (as indicated on page 1) (434.91 t) and 20 t is set aside for potential dead discards of bluefin tuna. The latter amount will be deduced from the national quota. It should be noted that there are specific fishing periods for the fishing gears used to fish for bluefin tuna in Morocco.

NORWAY

Fishing Plan Year: 2022

1. Details of annual fishing plan for catching vessels and traps (paras 14-15)

According to Recommendation 21-08 paragraph 5, Norway has initially been allocated a quota of 300 t in 2022. Regarding Recommendation 21-08 paragraph 7, Norway requests to transfer a maximum of 5% of its 2021 quota to 2022. A total of 154 t of the Norwegian catch quota (315 t including 15 t transferred from 2020) was utilised in 2021, and 15 t (5% of 300 t) may, according to paragraph 7, be transferred to 2022.

Norway requests a transfer of 15 t from 2021 to 2022.

If the request is endorsed, the adjusted quota for 2022 in the table will be 315 t, hence the allocation of the Norwegian quota in this fishing plan is calculated on the basis of a quota of 315 t, i.e. the Norwegian quota in 2022 including a transfer of 15 t from 2021.

Norway has set aside a group quota of 254 t for purse seiners, a group quota of 18 t for small-scale coastal vessels and a group quota of 7 t for the recreational fishery. Furthermore, 3 t will be set aside for the purpose of tag and release. Norway will also allocate a quota of 15 t for bycatch, and 18 t for research activities.

The Norwegian fishery for bluefin tuna will be regulated through the Regulations on Fishery for Bluefin Tuna in 2022, which will be adopted when the Norwegian fishing, farming, inspection and capacity management plan has been approved by ICCAT. In addition to national requirements, these Regulations will cover the requirements specified in ICCAT Recommendation 21-08 and include a general requirement to comply with the relevant ICCAT recommendations.

Norway intends to authorise eight purse seiners and 25 small-scale coastal vessels to fish for bluefin tuna in 2022. This is the same number of purse seine vessels which was authorised to fish for bluefin tuna in 2021. Seven of the eight purse seiners will have an overall length between 24 and 40 meters, and one purse seiner will have an overall length over 40 meters. The small-scale vessels will have an overall length under 15 meters. However, up to three longliners with an overall length between 14.99 meters and 24 meters might be authorized, provided that they comply with the provisions in Recommendation 21-08 paragraph 3 dd).

Norway will also authorise a number of vessels/teams for a tag and release fishery, and for a recreational fishery, however, it has not yet been decided how many vessels/teams will be allowed to participate in this fishery. Further details are specified in Section 2 below. In accordance with ICCAT Recommendation 21-08 paragraph 52, Norway will submit information concerning the vessels authorised to conduct this fishery to the ICCAT Executive Secretary at the latest 15 days before the beginning of the fishing season.

Any subsequent modification to the annual fishing plan will be transmitted to the ICCAT Executive Secretary in accordance with ICCAT Recommendation 21-08 paragraph 15.

The Norwegian purse seine and longliners fishing for bluefin tuna will be required to communicate information from their electronic logbook to the Norwegian FMC on a daily basis, including information on date, time, location (latitude and longitude) and weight and number of bluefin tuna taken. The vessels participating in the recreational fishery and in tag and release are required to communicate the same information as the purse seine and longline vessels, as well as to stay in close contact with the Institute of Marine Research. The tag and release fishery will only take place if the masters of the vessels can document that they are able to tag the bluefin tuna with spaghetti marks, and that they have received the necessary licences to do so.

From 1 July 2022, all Norwegian catching vessels with an overall length exceeding 11 meters are required to send position reports (VMS) and daily catch reports to the FMC. Catching vessels with an overall length under 11 meters, which do not have an electronic logbook on board, are required to send information on catch from a phone application developed for coastal fisheries. The catch report shall be sent at least two hours before landing. All catching vessels are required to submit a landing or sales note at the time of landing.

15 t of the Norwegian quota are set aside for unintentional bycatch of bluefin tuna. This is the same quantity as in 2021. Bycatch of bluefin tuna in the Norwegian fishery is taking place in relation to non-ICCAT regulated fisheries, such as the mackerel and blue whiting fishery. Annual variations in these fisheries are reflected in the number of bycatch. The highest level of bycatch of bluefin tuna registered in the Norwegian economic zone in the past few years is 8.4 t in 2015. In comparison, the level of bycatch in 2019 was 0.73 t of bluefin tuna. 2 t in 2020 and 8 t in 2021. 15 t for bycatch should therefore be more than sufficient to cover bycatch in 2022.

If a vessel has not been allocated a quota, or if the allocated quota has been exhausted, the master of the vessel shall take the necessary measures to ensure the release of bycatch of live bluefin tuna. If such bluefin tuna is dead, it shall be landed and deducted from the Norwegian quota.

All bycatch of bluefin tuna shall immediately be reported to the Norwegian FMC. The FMC will alert inspectors from the Directorate of Fisheries who will initiate appropriate follow-up action.

The FMC is open 24 hours a day, 7 days a week, and any interruption in the transmission of the electronic logbooks will immediately be followed up by the FMC.

The Norwegian Coastguard has access to the electronic logbooks in real time.

Further information regarding the monitoring and control of the Norwegian quota is included in the table below.

	ICCAT requirement (per Rec. 21-08)	Explanation of CPC actions taken to implement	Relevant domestic laws or regulations (as applicable)	Note:
1	Catch recording and reporting (paras 74-88)	 74. The vessels authorised to target bluefin tuna will be required to keep an electronic logbook. 75. Not applicable. There are no Norwegian towing, auxiliary or processing vessels participating in the 	Regulations on Fishery for Bluefin Tuna in 2022 § 15 and Regulations on an Electronic Reporting System (logbook requirements).	
		BFT fishery. 76. The Norwegian vessels fishing for bluefin tuna will be required to communicate information from their electronic logbook to the Norwegian FMC on a daily basis, including information on date, time, location (latitude and longitude) and weight and number of bluefin tuna taken.	Regulations on Fishery for Bluefin Tuna in 2022 § 15 and Regulations on an Electronic Reporting System (logbook requirements). Regulations on an Electronic Reporting System (logbook requirements).	

F			
	The Norwegian legislation requires that all dead fish, including fish under the minimum size, shall be landed and deducted from the	Regulations on an Electronic Reporting System (logbook	
	vessel quota.	requirements).	
	The FMC is open 24 hours a day, 7 days a week, and any interruption in the transmission of the electronic logbooks will immediately be followed up by the FMC.	Regulations on an Electronic Reporting System (logbook requirements).	
	The Norwegian Coastguard will have access to the	Regulations on Coastal fisheries phone application.	
	electronic logbooks in real time. 77. The purse seiners	Regulations on landing of catch.	
	will be required to communicate the daily reports on a fishing operation by fishing operation		
	basis, including when the catch is zero. The reports shall be transmitted by the operator to the Norwegian FMC by 9.00 GMT for the preceding day.		
	78. Not applicable. There are no Norwegian traps fishing for bluefin tuna.		
	79. Catching vessels other than purse seiners will be required to transmit to the Norwegian FMC by the latest Tuesday at noon for the		
	preceding week ending Sunday. From 1 July 2022, all Norwegian catching vessels with an overall length exceeding 11 meters		

		• • •		
		are required to send		
		position reports		
		(VMS) and daily catch		
		reports to the FMC.		
		Catching vessels with		
		an overall length		
		under 11 meters,		
		which do not have an		
		electronic logbook on		
		board, are required to		
		send information on		
		catch from a phone		
		application developed		
		for coastal fisheries.		
		The catch report shall		
		be sent at least two		
		hours before landing.		
		All catching vessels		
		are required to		
		submit a landing or		
		sales note at the time		
		of landing.		
2	Fisheries openings	28. Purse seine fishing	Regulations on	
	(paras 28-32)	for bluefin tuna is	Fishery for Bluefin	
		permitted in the	Tuna in 2022 § 3.	
		Norwegian Economic		
		Zone from 25 June to		
		15 November, in		
		accordance with Rec.		
		21-08 paragraph 28.		
		29. If weather		
		conditions prevent		
		purse seine fishing		
		operations during the		
		authorised fishing		
		period, Norway may,		
		in accordance with		
		Rec. 21-08 paragraph		
		29, extend the fishing		
		period for the affected		
		vessels for the		
		equivalent number of		
		lost days up to a		
		maximum of ten days.		
		Weather conditions		
		which may lead to an		
		extension of the		
		fishing period shall		
		correspond to wind		
		speeds reaching 4 or		
		more on the Beaufort		
		scale.		
		30. Bluefin tuna	Regulations on	
		fishing with longline	Fishery for Bluefin	
1		catching vessels over	Tuna in 2022 § 4.	
		04 I III III		
		24 m is permitted in the Norwegian		

		Francis 7 C		1
		Economic Zone from 1 August to 31		
1		December in		
		accordance with Rec		
		21-08 paragraph 30.		
		- 1 00 para g raph 001	Regulations on	
		31. Norway intends to	Fishery for Bluefin	
		establish	Tuna in 2022 § 4.	
		a fishing season for		
		longliners under 24		
		meters and small-		
		scale coastal vessels		
		in the Norwegian		
		Economic Zone from		
		13 May to 31	Regulations on	
1		December 2022.	Fishery for Bluefin	
		The fiching seeson for	Tuna in 2022 § 5.	
		The fishing season for the recreational		
		fishery will be from		
		13 May to 31		
		December 2022.		
3	Minimum size	33. The Norwegian	Regulation on	
	(paras 33-35)	vessels authorised to	harvesting § 47 and	
	-	fish for bluefin tuna	Regulations on	
		will only be	Fishery for Bluefin	
		authorised to fish in	Tuna in 2022 § 2.	
		Norwegian waters. No		
		bluefin tuna at such		
		low individual size		
		has been registered in Norwegian fisheries.		
		Nevertheless, a		
		minimum size of 30		
		kilos or 115 cm		
		applies.		
		For catching vessels		
		fishing actively for		
		bluefin tuna an		
		incidental catch of maximum 5% of		
		maximum 5% of bluefin tuna weighing		
		between 8 and 30 kg		
		or with fork length		
		between 75-115 cm		
		may be authorised		
		according to Rec. 21-		
		08 paragraph 36.		
		34. Not applicable.		
		There are no		
1		Norwegian baitboats or trolling boats		
1		authorised to fish for		
1		bluefin tuna in the		
		eastern Atlantic and		
		no Norwegian vessels		
		are authorised to fish		
		for bluefin tuna in the		

		Mediterranean Sea or		
		the Adriatic Sea.		
		35. Not applicable.		
		Reference is made to		
		paragraph 34 above.		
4	By-catch	37. Norway has	Regulation on	
	(para 37, including %)	allocated a quota of	Fishery for Bluefin	
		15 tonnes for bycatch	Tuna in 2022 §§ 2	
		of bluefin tuna in	and 7.	
		other fisheries in		
		2022. The level of		
		bycatch in 2019 was		
		0.73 t, 2 t in 2020 and		
		8 t in 2021.		
		Bycatch of bluefin		
		tuna in Norwegian		
		fishery is taking place		
		in relation to non-		
		ICCAT regulated		
		fisheries, such as the		
		mackerel and blue		
		whiting fishery.		
		Annual variations in		
		these fisheries are		
		reflected in the		
		number of bycatch.		
		number of bycatch.		
		All bycatches of dead		
		bluefin tuna shall be		
		landed and deducted		
		from the Norwegian		
		quota and reported on		
		an annual basis to		
		ICCAT.		
		If no quota has been		
		allocated to the		
		fishing vessel		
		concerned, or if the		
		quota has already		
		been exhausted, the		
		catching vessel shall		
		take the necessary		
		measures to ensure		
		the release of live		
		bluefin tuna. If the		
		bluefin tuna is dead, it		
		shall be landed and		
		the appropriate		
		follow-up action shall		
		_		
		be taken in		
		accordance with		
I		domestic law.		
		For vessels not		
		actively fishing for		
		bluefin tuna, any		
		quantity of bluefin		

				,
		tuna kept on board shall be clearly		
		separated from other		
		fish species to allow control authorities to		
		monitor the respect of		
		this rule.		
5	Recreational and sports	38. Norway will be	Regulation on	
	fisheries (paras 38-46)	issuing fishing authorisations to a	Fishery for Bluefin	
		number of	Tuna in 2022 § 5.	
		vessels/teams		
		participating in a tag-		
		release and		
		recreational fishery. The number of		
		vessels/teams has		
		not yet been decided.		
1		20 Th- N-		
1		39. The Norwegian legislation requires	Regulation on	
		that all dead fish,	harvesting § 47,	
		including those	Regulations on	
		caught by	Fishery for Bluefin	
		recreational and tag and release fishery,	Tuna in 2022 § 13.	
		shall be landed. The		
		Norwegian		
		Regulation on Fishery		
		for Bluefin Tuna contains measures		
		which prohibit		
		recreational and tag		
		and release vessels to		
		land more than one bluefin tuna per		
		vessel per day.		
			Regulations on	
		40. Norway has	Fishery for Bluefin	
		prohibited the marketing of bluefin	Tuna in 2022 § 13.	
1		tuna caught in		
1		recreational and tag		
1		and release fishery.		
		41. Data, including		
		weight of each bluefin		
		tuna caught during	Dogulations -	
1		recreational and tag and release fishery,	Regulations on Fishery for Bluefin	
1		will be communicated	Tuna in 2022 § 13.	
1		to the ICCAT		
		Secretariat for the		
		preceding year by 31 July each year.		
		or july cach year.		
1				
1				
		l		

		1
42. Dead catches from	Regulations on	
recreational and tag	Fishery for Bluefin	
and release fishery	Tuna in 2022 § 2.	
will be counted		
against the		
0		
Norwegian quota. 7 t		
of the Norwegian		
quota is set aside to		
cover dead catches		
from a recreational		
fishery, and 3 t of the		
5		
Norwegian quota is		
set aside to cover any		
bluefin tuna which		
might die during the		
tag and release		
fishery.		
)-	Regulations on	
42 Nowyer will tol-	-	
43. Norway will take	Fishery for Bluefin	
measures to ensure,	Tuna in 2022 § 2.	
to the greatest extent		
possible, the release		
of bluefin tuna caught		
alive in recreational		
fisheries if no quota		
has been allocated to		
the vessel or if the		
quota has been		
exhausted.		
44. Norway will open		
up for a tag and		
release fishery.		
Norway will follow		
the requirements in		
Rec 21-08		
paragraph 44.		
Only vessels with a		
license issued by the		
Norwegian		
Directorate of		
Fisheries are allowed		
to participate in the		
tag and release		
fishery. The vessels		
must also be		
authorised by the		
competent authorities		
to perform the tagging		
process. The license		
to participate in the		
tag and release		
fishery, and the		
authorisation to		
perform the tagging		
process, will be		
	1	1

6 Transhipment (paras 89-94) Norwap will or 2023 sparagraph 46. 6 Transhipment (paras 89-94) Norwapika Laka Kalaka
6 Transhipment (paras 89-94) license/authorisation. All vessels participating in the tag and release fishery will be closely monitored by the Directorate of Fisheries. Norway will in 2023 submit a report on the scientific activities conducted in 2021. The report will be submitted at least 60 days before the SCRS meeting in 2022. Any bluefin tuna that die during tag and release activities will be reported and deducted from the Norwegian quota. 45. Norway will, upon request from ICCAT, make available the list of sport and recreational vessels which have received an authorisation. 6 Transhipment (paras 89-94)
All vessels participating in the tag and release fishery will be closely monitored by the Directorate of Fisheries. Norway will in 2023 submit a report on the scientific activities conducted in 2021. The report will be submitted at least 60 days before the SCRS meeting in 2022. Any bluefin tuna that die during tag and refease activities will be reported and deducted from the Norwegian quota. 45. Norway will, upon request from ICCAT, make available the list of sport and recreational vessels will include the information specified in Rec. 21- 08 paragraph 46. 6 Transhipment (paras 89-94)
All vessels participating in the tag and release fishery will be closely monitored by the Directorate of Fisheries. Norway will in 2023 submit a report on the scientific activities conducted in 2021. The report will be submitted at least 60 days before the SCRS meeting in 2022. Any bluefin tuna that die during tag and refease activities will be reported and deducted from the Norwegian quota. 45. Norway will, upon request from ICCAT, make available the list of sport and recreational vessels will include the information specified in Rec. 21- 08 paragraph 46. 6 Transhipment (paras 89-94)
6 Transhipment (paras 89-94) Not applicable. All Not applicable. All Not applicable. All Not applicable. All Not applicable. All Not applicable. All Not applicable. All Regulations on Fishery of Bluefin Tuna in 2022 § 16.
6 Transhipment (paras 89-94) Not applicable. All Not applicable. All Not applicable. All Not applicable. All Not applicable. All Not applicable. All Not applicable. All Regulations on Fishery of Bluefin Tuna in 2022 § 16.
tagandrelease fishery will be closely monitored by the Directorateof Fisheries.Norway will in 2023 submit a report on the scientific activities conducted in 2021. The report will be submitted at least 60 days before the SCRS meeting in 2022. Any bluefin tuna that die during tag and release activities will be reported and deducted from the Norwegian quota.45. Norway will, upon request from ICCAT, make available the list of sport and recreational vessels which have received an authorisation.6Transhipment (paras 89-94)Not applicable. All Not applicable. All Regulations on Fishery for Bluefin Tuna in 2022 § 16.
6 Transhipment (paras 89-94) fishery will be closely monitored by the Directorate of Fisheries. 8 Norway will in 2023 submit a report on the scientific activities conducted in 2021. The report will be submitted at least 60 days before the SCRS meeting in 2022. Any bluefin tuna that die during tag and release activities will be reported and deducted from the Norwegian quota. 45. Norway will, upon request from ICCAT, make available the list of sport and recreational vessels will include the information. 46. The list of sport and mecreational vessels will include the information precified in Rec. 21- 08 paragraph 46.
6 Transhipment (paras 89-94) monitored by the Directorate of Fisheries. monitored by the Directorate of Fisheries. Norway will in 2023 submit a report on the scientific activities conducted in 2021. The report will be submitted at least 60 days before the SCRS meeting in 2022. Any bluefin tuna that die during tag and release activities will be reported and deducted from the Norwegian quota. 45. Norway will, upon request from ICCAT, make available the list of sport and recreational vessels will include the information specified in Rec. 21- 08 paragraph 46. 6 Transhipment (paras 89-94) Not applicable. All renability Regulations on Fishery for Bluefin bluefin tuna in the
b irectorate of Fisheries. Norway will in 2023 submit a report on the scientific activities conducted in 2021. The report will be submitted at least 60 days before the SCRS meeting in 2022. Any bluefin tuna that die during tag and release activities will be reported and deducted from the Norwegian quota. 45. Norway will upon request from ICCAT, make available the list of sport and recreational vessels which have received an authorisation. 46. The list of sport and recreational vessels will include the information specified in Rec. 21-08 paragraph 46. 6 Transhipment (paras 89-94) A Not applicable. All Regulations on Fishery for Bluefin Tuna in 2022 § 16.
Fisheries.Norway will in 2023 submit a report on the scientific activities conducted in 2021. The report will be submited at least 60 days before the SCRS meeting in 2022. Any bluefin tuna that die during tag and release activities will be reported and deducted from the Norwegian quota.45. Norway will, upon request from ICCAT, make available the list of sport and recreational vessels which have received an authorisation.46. The list of sport and recreational vessels will include the information specified in Rec. 21- 08 paragraph 46.6Transhipment (paras 89-94)Not applicable. All transhipments of bluefin tuna in the Tuna in 2022 § 16.
6Transhipment (paras 89-94)Norway will in 2023 submit a report on the scientific activities conducted in 2021. The report will be submitted at least 60 days before the SCRS meeting in 2022. Any bluefin tuna that die during tag and release activities will be reported and deducted from the Norwegin quota.45. Norway will, upon request from ICCAT, make available the list of sport and recreational vessels will include the information specified in Rec. 21- 08 paragraph 46.6Transhipment (paras 89-94)Not applicable. All transhipments of bluefin tuna in the Tuna in 2022 § 16.
 submit a report on the scientific activities conducted in 2021. The report will be submitted at least 60 days before the SCRS meeting in 2022. Any bluefin tuna that die during tag and release activities will be reported and deducted from the Norwegian quota. 45. Norway will, upon request from ICCAT, make available the list of sport and recreational vessels which have received an authorisation. 46. The list of sport and recreational vessels will include the information specified in Rec. 21-08 paragraph 46. Transhipment (paras 89-94)
 submit a report on the scientific activities conducted in 2021. The report will be submitted at least 60 days before the SCRS meeting in 2022. Any bluefin tuna that die during tag and release activities will be reported and deducted from the Norwegian quota. 45. Norway will, upon request from ICCAT, make available the list of sport and recreational vessels which have received an authorisation. 46. The list of sport and recreational vessels will include the information specified in Rec. 21-08 paragraph 46. Transhipment (paras 89-94)
 scientific activities conducted in 2021. The report will be submitted at least 60 days before the SCRS meeting in 2022. Any bluefin tuna that die during tag and release activities will be reported and deducted from the Norwegian quota. 45. Norway will, upon request from ICCAT, make available the list of sport and recreational vessels which have received an authorisation. 46. The list of sport and recreational vessels will include the information specified in Rec. 21- 08 paragraph 46. Transhipment (paras 89-94) Not applicable. All transhipments of bluefin tuna in the
 scientific activities conducted in 2021. The report will be submitted at least 60 days before the SCRS meeting in 2022. Any bluefin tuna that die during tag and release activities will be reported and deducted from the Norwegian quota. 45. Norway will, upon request from ICCAT, make available the list of sport and recreational vessels which have received an authorisation. 46. The list of sport and recreational vessels will include the information specified in Rec. 21- 08 paragraph 46. Transhipment (paras 89-94) Not applicable. All transhipments of bluefin tuna in the
 conducted in 2021. The report will be submitted at least 60 days before the SCRS meeting in 2022. Any bluefin tuna that die during tag and release activities will be reported and deducted from the Norwegian quota. 45. Norway will, upon request from ICCAT, make available the list of sport and recreational vessels which have received an authorisation. 46. The list of sport and recreational vessels will include the information specified in Rec. 21- 08 paragraph 46. Transhipment (paras 89-94) Not applicable. All transhipments of bluefin tuna in the Not an 2022 § 16.
 The report will be submitted at least 60 days before the SCRS meeting in 2022. Any bluefin tuna that die during tag and release activities will be reported and deducted from the Norwegian quota. 45. Norway will, upon request from ICCAT, make available the list of sport and recreational vessels which have received an authorisation. 46. The list of sport and vessels which have received and uther information specified in Rec. 21-08 paragraph 46. Transhipment (paras 89-94) Not applicable. All Regulations on Fishery for Bluefin Tuna in the Tuna in 2022 § 16.
 submitted at least 60 days before the SCRS meeting in 2022. Any bluefin tuna that die during tag and release activities will be reported and deducted from the Norwegian quota. 45. Norway will, upon request from ICCAT, make available the list of sport and recreational vessels which have received an authorisation. 46. The list of sport and recreational vessels will include the information specified in Rec. 21- 08 paragraph 46. Transhipment (paras 89-94) Not applicable. All transhipments of bluefin tuna in the
 for the screen of the screen of
SCRS meeting in 2022. Any bluefin tuna that die during tag and release activities will be reported and deducted from the Norwegian quota.45. Norway will, upon request from ICCAT, make available the list of sport and recreational vessels which have received an authorisation.46. The list of sport and recreational vessels will include the information specified in Rec. 21- 08 paragraph 46.6Transhipment (paras 89-94)Not applicable. All transhipments of bluefin tuna in the
 Any bluefin tuna that die during tag and release activities will be reported and deducted from the Norwegian quota. 45. Norway will, upon request from ICCAT, make available the list of sport and recreational vessels which have received an authorisation. 46. The list of sport and recreational vessels will include the information specified in Rec. 21- 08 paragraph 46. Transhipment (paras 89-94) Any bluefin tuna in the bluefin tuna in the
 die during tag and release activities will be reported and deducted from the Norwegian quota. 45. Norway will, upon request from ICCAT, make available the list of sport and recreational vessels which have received an authorisation. 46. The list of sport and recreational vessels will include the information specified in Rec. 21- 08 paragraph 46. Transhipment (paras 89-94) Not applicable. All buefin tuna in the
 release activities will be reported and deducted from the Norwegian quota. 45. Norway will, upon request from ICCAT, make available the list of sport and recreational vessels which have received an authorisation. 46. The list of sport and recreational vessels will include the information specified in Rec. 21- 08 paragraph 46. Transhipment (paras 89-94) Not applicable. All transhipments of bluefin tuna in the
 be reported and deducted from the Norwegian quota. 45. Norway will, upon request from ICCAT, make available the list of sport and recreational vessels which have received an authorisation. 46. The list of sport and recreational vessels which have received an authorisation. 46. The list of sport and recreational vessels will include the information specified in Rec. 21-08 paragraph 46. Transhipment Not applicable. All Regulations on transhipments of bluefin tuna in the Tuna in 2022 § 16.
 deducted from the Norwegian quota. 45. Norway will, upon request from ICCAT, make available the list of sport and recreational vessels which have received an authorisation. 46. The list of sport and recreational vessels will include the information specified in Rec. 21- 08 paragraph 46. Transhipment (paras 89-94) Not applicable. All buefin tuna in the Regulations on Fishery for Bluefin buefin tuna in the
 deducted from the Norwegian quota. 45. Norway will, upon request from ICCAT, make available the list of sport and recreational vessels which have received an authorisation. 46. The list of sport and recreational vessels will include the information specified in Rec. 21- 08 paragraph 46. Transhipment (paras 89-94) Not applicable. All buefin tuna in the Regulations on Fishery for Bluefin buefin tuna in the
 Norwegian quota. 45. Norway will, upon request from ICCAT, make available the list of sport and recreational vessels which have received an authorisation. 46. The list of sport and recreational vessels will include the information specified in Rec. 21- 08 paragraph 46. Transhipment (paras 89-94) Not applicable. All transhipments of bluefin tuna in the Specified in Rec. 21- 08 paragraph 46.
 45. Norway will, upon request from ICCAT, make available the list of sport and recreational vessels which have received an authorisation. 46. The list of sport and recreational vessels will include the information specified in Rec. 21-08 paragraph 46. 6 Transhipment (paras 89-94) Not applicable. All Regulations on transhipments of bluefin tuna in the Tuna in 2022 § 16.
 request from ICCAT, make available the list of sport and recreational vessels which have received an authorisation. 46. The list of sport and recreational vessels will include the information specified in Rec. 21- 08 paragraph 46. Transhipment (paras 89-94) Not applicable. All transhipments of bluefin tuna in the Tuna in 2022 § 16.
 request from ICCAT, make available the list of sport and recreational vessels which have received an authorisation. 46. The list of sport and recreational vessels will include the information specified in Rec. 21- 08 paragraph 46. Transhipment (paras 89-94) Not applicable. All transhipments of bluefin tuna in the Tuna in 2022 § 16.
 make available the list of sport and recreational vessels which have received an authorisation. 46. The list of sport and recreational vessels will include the information specified in Rec. 21- 08 paragraph 46. Transhipment (paras 89-94) Not applicable. All transhipments of bluefin tuna in the Regulations on Fishery for Bluefin bluefin tuna in the
 of sport and recreational vessels which have received an authorisation. 46. The list of sport and recreational vessels will include the information specified in Rec. 21-08 paragraph 46. Transhipment Not applicable. All Regulations on fishery for Bluefin bluefin tuna in the Tuna in 2022 § 16.
 recreational vessels which have received an authorisation. 46. The list of sport and recreational vessels will include the information specified in Rec. 21- 08 paragraph 46. Transhipment (paras 89-94) Not applicable. All transhipments of bluefin tuna in the bluefin tuna in the Tuna in 2022 § 16.
 which have received an authorisation. 46. The list of sport and recreational vessels will include the information specified in Rec. 21- 08 paragraph 46. Transhipment (paras 89-94) Not applicable. All transhipments of bluefin tuna in the bluefin tuna in the
 an authorisation. 46. The list of sport and recreational vessels will include the information specified in Rec. 21- 08 paragraph 46. Transhipment (paras 89-94) Not applicable. All transhipments of bluefin tuna in the Not a polyce for Bluefin bluefin tuna in the
 46. The list of sport and recreational vessels will include the information specified in Rec. 21- 08 paragraph 46. Transhipment (paras 89-94) Not applicable. All transhipments of bluefin tuna in the bluefin tuna in the
and recreational vessels will include the information specified in Rec. 21- 08 paragraph 46
and recreational vessels will include the information specified in Rec. 21- 08 paragraph 46
 vessels will include the information specified in Rec. 21- 08 paragraph 46. Transhipment (paras 89-94) Not applicable. All transhipments of bluefin tuna in the Nuta in 2022 § 16.
 vessels will include the information specified in Rec. 21- 08 paragraph 46. Transhipment (paras 89-94) Not applicable. All transhipments of bluefin tuna in the Nuta in 2022 § 16.
6 Transhipment (paras 89-94) Not applicable. All bluefin tuna in the Regulations on Fishery for Bluefin Tuna in 2022 § 16.
6 Transhipment Not applicable. All Regulations on (paras 89-94) transhipments of Fishery for Bluefin bluefin tuna in the Tuna in 2022 § 16. 16.
6Transhipment (paras 89-94)08 paragraph 46.Regulations on Fishery for Bluefin bluefin tuna in the0Transhipments bluefin tuna in theNot applicable. All Fishery for Bluefin Tuna in 2022 § 16.
6Transhipment (paras 89-94)Not applicable. All transhipmentsRegulations of bluefin tuna in the Tuna in 2022 § 16.
(paras 89-94) transhipments of Fishery for Bluefin bluefin tuna in the Tuna in 2022 § 16.
bluefin tuna in the Tuna in 2022 § 16.
5
Norwegian Economic
Zone are prohibited.
7 VMS (paras 218-224) The purse seine and Regulations on
longline vessels Fishery for Bluefin
authorised to target Tuna in 2022 § 15.
bluefin tuna will be
required to send Regulations on an
position reports Electronic
(VMS) every ten Reporting System
minutes to the FMC at (logbook
the Directorate of requirements).
Fisheries. The FMC is
open 24 hours a day, 7
days a week, and any
interruption in the

1	· · · · · · · · · · · · · · · · · · ·	
transmission of VMS		
signals will immediately be		
followed up by the		
FMC.		
VMS will be		
transmitted to the ICCAT Secretariat,		
ICCAT Secretariat, every two hours for		
longline vessels, and		
every hour for purse		
seine vessels.		
From 1 July 2022, all		
Norwegian catching		
vessels with an overall length		
exceeding 11 meters		
are required to send		
position reports		
(VMS) and daily catch		
reports to the FMC.		
Catching vessels with		
an overall length under 11 meters,		
under 11 meters, which do not have an		
electronic logbook on		
board, are required to		
send information on		
catch from a phone		
application developed		
for coastal fisheries.		
The catch report shall be sent at least two		
hours before landing.		
All catching vessels		
are required to		
submit a landing or		
sales note at the time		
of landing.		
Norway does not use towing vessels.		
Should it be necessary		
to use towing vessels		
during the research		
on short-term live		
storage of bluefin		
tuna, the towing		
vessel(s) will be		
required to install and operate a VMS in		
accordance with Rec		
18-10, and transmit		
messages at least		
once every hour.		

		The Norwegian Coastguard will have		
		access to both VMS		
		signals and electronic		
		logbooks in real time.		
		logbooks in rear time.		
		The VMS signals will		
		be forwarded to the		
		ICCAT Secretariat at		
		least 5 days before the		
		vessel's period of		
		authorisation and		
		shall continue at least		
		5 days after its period		
0	CPC observers	of authorisation.	Pogulations or	
8		95. The longline	Regulations on	
	programme	vessels authorised to	Fishery for Bluefin	
	(paras 95-100)	fish for bluefin tuna	Tuna in 2022 § 14.	
		will be required to		
		have a national		
		observer on board		
		during 20% of the		
		time the vessels are		
		targeting bluefin tuna.		
		_		
		The Norwegian		
		fishing vessels will		
		only be authorised to		
		fish for bluefin tuna in		
		the Norwegian		
		Economic Zone.		
		The observer tasks		
		will be carried out by		
		inspectors from the		
		Norwegian		
		Surveillance Services,		
		which are part of the		
		Directorate of		
		Fisheries.		
		Collecting scientifi-		
		Collecting scientific		
		data are among the		
		main tasks of these		
		inspectors, and they		
		are trained to carry		
		out scientific work as		
		well as monitoring,		
		control and		
		surveillance activities.		
		The Institute of		
		Marine Research will		
		have an observer		
		coverage of the		
		authorised purse		
		seine vessels of at		
		least 5% measured in		
		number of trips.		
L	i			

 1	
Well in advance of the	
start of the fishing	
season, the small-	
scale coastal vessels	
and the purse seine	
vessels will be	
required to submit a	
-	
information	
regarding the	
scheduled start-up	
date, area and period	
for the bluefin tuna	
fishery. Based on this	
plan, the Norwegian	
Surveillance Services	
and the Institute of	
Marine Research will	
organize their	
observer coverage	
ensuring	
_	
representative	
temporal and spatial	
coverage to collect	
adequate and	
appropriate data and	
information on catch,	
effort and other	
scientific and	
management aspects,	
in line with Rec. 21-08	
and Rec. 16-14.	
All the Norwegian	
vessels will be	
required to keep close	
contact with the	
Norwegian	
Surveillance Services	
when fishing for	
bluefin tuna to ensure	
that the requirements	
relating to observer	
coverage are fulfilled.	
The vessels	
authorised to target	
bluefin tuna will be	
required to send	
position reports	
(VMS) every ten	
minutes as well as	
daily reports from the	
electronic logbooks to	
the FMC at the	
Directorate of	
Fisheries. The	
Surveillance Services	
have access to this	

				,ı
		information in real		
1		time.		
1				
1		The Institute of		
		Marine Research will		
		provide the		
		Norwegian		
		Surveillance Services		
		with relevant training		
		and inform them of		
		which sampling		
		methods that must be		
		used to collect		
		biological data in		
		accordance with		
		Rec. 21-08.		
		In addition, the		
		longliners authorised		
		to fish for bluefin		
		tuna, can be		
		instructed to carry an		
		observer from the		
		Institute of Marine		
		Research or to collect		
		biological data.		
9	Regional observers	The purse seine	Regulations on	
	programme	vessels will be	Fishery for Bluefin	
	(paras 101-107)	required to have	Tuna in 2022 § 14.	
		100% observer		
		coverage under the		
		Regional Observer		
		Programme (ROP).		
		The vessels will be		
		closely monitored by		
		the FMC, and the		
		Directorate of		
		Fisheries will carry		
		out landing		
		inspections. The		
		Institute of Marine		
		Research will, if the		
1		situation allows it,		
1		have scientists on		
		board several of the		
	Other requirer and a set	vessels.	Degulation -	
1	Other requirements, such as:	The vessels will be	Regulations on	
1	tagging programme (para 44) etc.	closely monitored by the FMC, and the	Fishery for Bluefin Tuna in 2022 § 13.	
	<i>ττj</i> ειι.	Directorate of	i ulla ili 2022 y 13.	
		Fisheries will carry		
		out landing		
		inspections. The		
		Inspections. The Institute of Marine		
		Research will, if the		
1		situation allows it,		
1		have scientists on		
1		board several of the		
1		vessels.		
		v C33C13.		

Norway will conduct a tag and release fishery in accordance with Rec. 21-08
paragraph 44.

A list of designated ports for landing and transhipment through form CP24 are attached to the fishing plan.

2. Annual fishing capacity management plan (paras 16-21)

According to Recommendation 21-08 paragraph 5, the bluefin tuna quota allocated to Norway in 2022 is 300 t. In addition to this Norway requests a transfer of 15 t from the 2021 quota, which will increase the Norwegian quota for 2022 to 315 t. In light of the increase of the Norwegian quota, the fishery in 2022 is planned to take place with eight purse seiners and 25 small-scale coastal vessels.

The best catch rates defined by the SCRS in 2009 are based on catches from the Mediterranean Sea. These catch rates do not reflect the catch rates in the feeding areas in Norwegian waters. When bluefin tunas are feeding in Norwegian waters, they are much less aggregated than when they are spawning in the Mediterranean Sea. In addition to this, the weather along the Norwegian coast in September and October often prevents the fishermen from going out to fish for bluefin tuna. As requested by the Chair of Panel 2 at the annual Commission meeting in 2019, Norway provided a paper to the SCRS in 2020 on catch rates for the Norwegian purse seine vessels fishing in the Norwegian Economic Zone. Norway also presented this paper in the intersessional meeting of Panel 2 in 2020. For further detail see SCRS/2020/017.

In accordance with Recommendation 21-08 paragraph 20 b the adjustment of fishing capacity in paragraph 18 does not apply to Norway.

As the vessels have not been selected, information on their length is not yet available. Each purse seine vessel will be allocated an individual vessel quota up to maximum of 31,75 t within the group quota of 254 t and the small-scale coastal vessels will be allocated a specific sectorial quota of 18 t. 15 t of bluefin tuna will be set aside to cover incidental bycatches in fisheries not targeting bluefin tuna, 18 t will be set aside for research, 3 t will be set aside for tag and release fishery, and 8 t will be set aside for the recreational fishery. Only vessels licenced for a tag and release fishery will be allowed to participate in the recreational fishery.

Any subsequent modification of these quotas will, in accordance with Recommendation 21-08 paragraph 15, be notified to the ICCAT Secretariat.

3. Annual farming management plan (paras 12; 22-26), as applicable

Not applicable. Norway does not have any bluefin tuna farms.

4. Monitoring, control and inspection plan

a) CPC's monitoring, control and inspection (para 12 c)

Norway has established a system of real-time monitoring of all its fisheries, and is committed to taking the measures necessary to ensure full compliance with ICCAT Recommendation 21-08. The purse seine vessels will be required to have 100% observer coverage under the Regional Observer Programme (ROP). Small-scale coastal vessels and longliners will be monitored closely and the coverage requirement of a CPC observer will be in line with Rec. 21-08 paragraphs 95 and 96. The vessels will be closely monitored by the FMC, and the Directorate of Fisheries will carry out landing inspections. The Institute of Marine Research will, if the situation allows it, have scientists on board several of the vessels.

All Norwegian vessels having catches of bluefin tuna, including as bycatch, are required to inform the Norwegian FMC. Furthermore, a minimum of 5% of the landings of bluefin tuna by the vessels targeting this species will be inspected by inspectors from the Norwegian Directorate of Fisheries. These inspections will be carried out as full inspections, i.e. the inspectors will monitor the entire landing. This includes monitoring

the entire weighing of the fish, cross-checking this against the prior notice of port entry, the VMS, the electronic logbook as well as the landing and sales notes. Furthermore, the inspectors shall ensure that there is no fish left on board once the landing is completed and the landing or sales notes are signed.

The Norwegian fishery for bluefin tuna is limited to the Norwegian fisheries jurisdiction, and the requirement of an inspection vessel in paragraph 111 does not apply.

Furthermore, the vessels authorised to target bluefin tuna and the vessels with incidental bycatch of dead bluefin tuna can be instructed to collect biological samples for the Norwegian Institute of Marine Research.

In accordance with ICCAT Recommendation 21-08 paragraph 47, searching for bluefin tuna with airplanes, helicopters or any type of unmanned aerial vehicles will be prohibited.

Furthermore, Bluefin Tuna Catch Documents will be issued in accordance with Recommendation 21-19 on an ICCAT Bluefin Tuna Catch Documentation Program and Recommendation 20-08 amending Recommendation 15-10 on the application of the eBCD system, as well as other relevant recommendations. Norway has issued electronic Bluefin Tuna Catch Documents in the eBCD system since 2015 and intends to continue this practice in 2021 in accordance with the recommendations mentioned above.

b) Joint Scheme of International Inspection (paras 228-231)

Not applicable. Norway does not participate in any international inspections in accordance with paragraphs 228-231 of Rec. 21-08 and annex 7.

5. Others

Eighteen tonnes of bluefin tuna are in 2022 allocated to a scientific pilot study aimed at possible future short-term live storage of bluefin tuna in cages in Norway, as well as at maintaining the high quality of the fish during and after purse seine catch operations. Norway presented the reasoning behind this research project in document PA2-605 at the annual Commission meeting in 2019. In the 2021 annual Commission meeting, the Chair requested Norway to submit a paper on short-term live storage to the 2022 Annual Meeting for further consideration.

Norway will report on the results of this study to the SCRS in 2022.

Tuna vessel fleet		Fis	hing fleet				Fishing Capacity				·i
Туре	Best catch rates defined by the SCRS in 2009 (t) ¹	2008	2019	2020	2021	2022	2008	2019	2020	2021	2022
Purse seiner over 40m	70.7		1	1	1	1		70.7	70.7	70.7	70.7
Purse seiner between 24 and 40m	49.78		3	7	7	7		149.34	348.46	348.46	348.46
Purse seiner less than 24m	33.68										
Purse seine total fleet			4	8	8	8		220.04	419.16	419.16	419.16
Longliner over 40m	25										
Longliner between 24 and 40m	5.68										
Longliner less than 24m	5		4	3	3			20	15	15	
Total longline fleet			4	3	3			20	15	15	
Baitboat	19.8										
Handline	5										
Trawler	10										
Тгар	130										
Small coastal vessels and baitboats from the Azores, Canary Islands and Madeira	N/A					25					18
Other (please specify)	5										
Total fleet/fishing capacity			8	11	11	33		240.04	434.16	434.16	437.16
Quota			239	300	300	300		239	300	300	300
Percentage allocated to by-catch			4.6%	8.3%	5.0%	5.0%		4.6 %	8.3%	5.0%	5.0%
Adjusted quota (if applicable)			212	300.95	282	282		212	300.95	282	282 ²
Allowance for sports/recreational (if applicable)			1	6	10	10		1	6	10	10
Under/ overcapacity								29.04	139.21	162.16	165.16

¹ The figures for purse seine capacity correspond to the calculations made by the SCRS for the Mediterranean Sea. Norway provided a paper to the SCRS in 2020 (SCRS/2020/017) on catch rates for the Norwegian purse seine vessels fishing in the Norwegian Economic Zone. The paper demonstrates that the catch rates in the Norwegian EEZ are a lot lower than the catch rates in the Mediterranean Sea. The paper was also presented at the panel 2 meeting in 2020.

² 15 t are set aside for bycatch, and 18 t are set aside for research in 2022. 15 t are transferred from the 2021 quota.

List of ports contained in CP24

ANDENES ATLØY AUSTEVOLL BODØ BORG BREIVIKA BREMANGER BULANDET BÅTSFJORD BØVÅGEN EGERSUND ELLINGSØY FISKARSTRAND FLEKKERØY FLEM FLORØ FOSNAVÅG GLESVAER GOTTEBERG GUNHILDVÅGEN HAMMERFEST HARSTAD HARØYSUND HESTØYA HJØRUNGAVÅG HONNINGSVÅG HUSØY KARMØY HVALER KALVÅG KARMSUND KARMØY KIRKENES KJØLLEFJORD KRISTIANDSUND KRISTIANSAND KÅRVIK/KÅRVIKHAMN KÅRVIKHAMN LARVIK LEIRVIK LEKNES (LOFOTTERMINALEN) LIAVÅGEN LØDINGEN MELBU MÅLØY OSLO RAUDEBERG

RYPEFJORD
SANDØY
SELJE
SENJAHOPEN
SIREVÅG
SKUDENESHAVN
SKUTVIK
SMØLA
SOLSTRAND
SORTLAND
STAVANGER
STAVERN
STOREBØ
TROLLEBØ
TROMSØ
TRONDHEIM HØVRINGEN
TRÆNA
UTHAUG
VADSØ
VARDØ
VEDDE
VÆRØY
ÅLESUND

TUNISIA

Fishing Plan Year: 2022

Tunisia hereby presents its fishing, inspection and capacity management plan for Mediterranean bluefin tuna.

In accordance with the fishing allocations adopted by ICCAT, Tunisia's quota for 2022 was established at 2,655 t.

Tunisia requests a carryover of 24,72 t from 2021 to 2022, in accordance with paragraph 7 of Rec. 19-04/21-08. If this request is approved, the available total quota for the 2022 fishing campaign will be 2,679.72 t.

1. Details of annual fishing plan for catching vessels (para 16-17)

In preparation for the 2022 bluefin tuna fishing campaign, Tunisia adjusted its fishing capacity in accordance with the methodology adopted by ICCAT. On the basis of this methodology, Tunisia established a fishing plan and will allocate individual quotas to 54 purse seiners to actively fish for bluefin tuna in 2022.

All Tunisian fishing vessels actively fishing for bluefin tuna use purse seine nets i.e. tuna purse seiners.

The Tunisian administration will issue fishing authorisations for these vessels for 2022 and these will be reported to ICCAT in a timely manner.

Management of fishing activity will be regulated in accordance with the provisions of the *Recommendation by ICCAT establishing a multi-annual management plan for bluefin tuna in the eastern Atlantic and the Mediterranean Sea* (Recs. 19-04/21-08), and the national regulation (Law No. 94-13 of 31 January 1994 on fishing, as amended and/or supplemented, in particular by Laws No. 2013-34 and No. 2018-30 and their implementing texts, in particular, the Decision of the Minister of Agriculture of 21 May 2008 on organisation of the bluefin tuna fishery, as amended by the Decision of 10 June 2013 and the Decision of 28 May 2019).

Tunisia's total fishing adjusted quota, which is set at 2,679.72 t for 2022, will be distributed as follows:

- a. 2,653.17 t for tuna purse seiners. The list of vessels and their individual quotas will be reported to ICCAT by the deadlines for submission set out in paragraph 50 of Rec. 19-04/21-08.
- b. 26.55 t for bycatch in accordance with the provisions of paragraph 38 of Rec. 19-04/Rec. 21-08, paragraph 37.

ICCAT Requirement (per Rec. 21-08)Explanation of CPC actions taken to implementRelevant domestic laws on regulations (as applicable)1Catch recording and reporting (para 74-88)Catch recording and reporting will comply with the provisions of Rec. 19- 04/21-08.Law No 94-13 of 31 January 1994, on fishing.2Fisheries openings (para 28-32)Catch accordance with the provisions Rec. 19-04/21-08 (Annex 2).Decision of the Minister of Agriculture of 21 May 2008 or organisation of the bluefin tuna fishery, as amended by the Decision of 10 June 2013 and the Decision of 28 May 2019.2Fisheries openings (para 28-32)The purse seine fishing season is from 26 May to 1 July 2022.Law No 94-13 of 31 January 1994, on fishing.2Fisheries openings (para 28-32)In accordance with Rec. 19-04/21-08, Tunisia may possibly extend its fishing period for affected vessels for the equivalent number of lost days up to a maximum of ten days in the event of bad weather conditions during the authorised fishing period. The fishing period will be extended in the case of wind speeds reaching 4 or more on the Beaufort scale. Assessment of theDecision of the Ducision of 28 May 2019.	
1Catch recording and reporting (para 74-88)Catch recording and reporting will comply with the provisions of Rec. 19- 04/21-08. Catching vessel masters will maintain all the onboard documents required including a bound logbook or in electronic format in which the operations performed will be recorded in accordance with the provisions of Rec. 19-04/21-08 (Annex 2).Law No 94-13 of 31 January 1994, on fishing.2Fisheries openings (para 28-32)Decision of the Minister of Agriculture of 21 May 2008 or organisation of the bluefin tuna fishery, as amended by the Decision of 10 June 2013 and the Decision of 28 May 2019.2Fisheries openings (para 28-32)The purse seine fishing season is from 26 May to 1 July 2022.Law No 94-13 of 31 January 1994, on fishing.1In accordance with Rec. 19-04/21-08, Tunisia may possibly extend its fishing period for affected vessels for the equivalent number of lost days up to a maximum of ten days in the event of bad weather conditions during the authorised fishing period. The fishing period will be extended in the case of wind speeds reaching 4 or more on theDecision of the Ducision of 10 June 2013 and the Decision of 10 June 2013 and the Decision of 28 May 2019.	Note:
Catching vessel masters will maintain all the onboard documents required including a bound logbook or in electronic format in which the operations performed will be recorded in accordance with the provisions of Rec. 19-04/21-08 (Annex 2).Agriculture of 21 May 2008 or organisation of the bluefin tuna fishery, as amended by the Decision of 10 June 2013 and the Decision of 28 May 2019.2Fisheries openings (para 28-32)The purse seine fishing season is from 26 May to 1 July 2022.Law No 94-13 of 31 January 1994, on fishing.1In accordance with Rec. 19-04/21-08, Tunisia may possibly extend its fishing period for affected vessels for the equivalent number of lost days up to a maximum of ten days in the event of bad weather conditions during the authorised fishing period. The fishing period will be extended in the case of wind speeds reaching 4 or more on theDecision of 21 May 2008 or organisation of the Minister of Agriculture of 21 May 2008 or organisation of the bluefin tuna fishery, as amended by Decision of 28 May 2019.	
openings (para 28-32)26 May to 1 July 2022.1994, on fishing.In accordance with Rec. 19-04/21-08, Tunisia may possibly extend its fishing period for affected vessels for the equivalent number of lost days up to a maximum of ten days in the event of bad weather conditions during the authorised fishing period. The fishing period will be extended in the case of wind speeds reaching 4 or more on the1994, on fishing.In accordance with Rec. 19-04/21-08, Tunisia may possibly extend its fishing period for affected vessels for the equivalent number of lost days up to a maximum of ten days in the event of bad weather conditions during the authorised fishing period. The fishing period will be extended in the case of wind speeds reaching 4 or more on the1994, on fishing.	
Tunisia may possibly extend its fishing period for affected vessels for the equivalent number of lost days up to a maximum of ten days in the event of bad weather conditions during the authorised fishing period. The fishing period will be extended in the case of wind speeds reaching 4 or more on the	
length of the bad weather conditions for the purpose of the extension will be based on VMS reports evidencing the day/s on which the vessel/s have been inactive; in the case of JFOs evidence of concurrent inactivity of all the vessels members of the JFO is to be proven.	
 Minimum size (para 33-35) It is prohibited to catch bluefin tuna with a unit weight less than 30 kg or measuring less than 115 cm calculated from the tip of the snout to the base of the tail. However, exceptionally, bycatch of up to a maximum of 5% of bluefin tuna weighing between 8 and 30 kg or with a fork length of 75 to 115 cm may be authorised. Bycatch of bluefin tuna under the tolerated size and weight or over the limit referred to above are released. Dead and undersized specimens are 	
discarded at sea and deducted from Tunisia's quota. 4 Bycatch (para 37, 26.55 t will be set aside for bycatch	<u> </u>
incl %) (1%).	

Table 1 below summarizes the actions taken to implement the requirements of the ICCAT Recommendation.

5	Recreational and sports fisheries (para 38-46)	As a precautionary measure, this estimate, which is based on recorded bycatch from previous years, has been increased. If bycatch exceeds the 20% limit tolerated for vessels that do not actively fish for bluefin tuna or if the total level of bycatch is surpassed, these are discarded and deducted from Tunisia's quota. Sports and recreational fishing will not be authorised.	Decision of the Minister of Agriculture of 21 May 2008 on organisation of the bluefin tuna fishery as amended by the Decision of 10 June 2013 and the Decision of 28 May 2019.	
6	Transhipment (para 89-94)	Bluefin tuna fishing vessels can only tranship bluefin tuna catches in the ports registered with ICCAT with prior authorisation in accordance with Rec. 19-04/21-08.	Law No 94-13 of 31 January 1994, on fishing. Decision of the Minister of Agriculture of 21 May 2008 on organisation of the bluefin tuna fishery, as amended by the Decision of 10 June 2013 and the Decision of 28 May 2019.	
7.	VMS (para 218- 224)	All vessels participating in the bluefin tuna campaign with a length of more than 15 m are equipped with a VMS system, in accordance with Recommendation 19-04/21-08 and current domestic legislation. Transmission of positions of catching, towing and support vessels starts 5 days before the authorisation period of each vessel and continues until 5 days after the end of the authorisation. The positions will be communicated instantaneously to the ICCAT Secretariat every hour by the purse seiners and towing vessels in accordance with Recommendation 18- 10.	Law No. 94-13 of 31 January 1994 on fishing, as supplemented by Law 2013-34 of 21 September 2013 and Law 2018-30 of 23 May 2018. Decision of the Ministry of Agriculture, Hydraulic Resources and Fisheries of 26 June 2015 establishing the type of instruments for gathering instantaneous information on the positions of vessels fishing at sea and the type of vessels that must be equipped with them.	
8	CPC observer programmes (para 95-100)	The Tunisian administration will provide national observer coverage, carrying official identification documents on board all towing vessels i.e. 100%, in accordance with the provisions of Recommendation 19-04/21-08.	Law No 94-13 of 31 January 1994, on fishing. Decision of the Minister of Agriculture of 21 May 2008 on organisation of the bluefin tuna fishery, as amended by the Decision of 28 May 2019.	
9	Regional observers programme (para 101-107)	The Tunisian administration will ensure implementation of the ICCAT regional observers programme to guarantee observer coverage of all the purse seiners authorised to fish for bluefin tuna, during all bluefin tuna transfers from purse seiners, during all transfers from one farming facility to another, during all bluefin tuna caging in farming facilities, throughout harvesting of bluefin tuna in farming		

		facilities and during release of bluefin tuna from farming cages in accordance with the provisions of Rec. 19-04/21- 08.	
10	Other requirements, such as: Scientific programme	Tunisia has implemented an onboard scientific observer programme, covering more than 10% of purse seiners fishing for bluefin tuna. In addition, a periodic sampling and scientific monitoring programme is implemented in fattening farms.	

2. Annual fishing capacity management plan (para 16-21)

Tunisia's adjusted quota for 2022 will be 2,679,72 t. As Tunisia allocates 26.55 t for bycatches, the total quota available for this fishery (for purse seiners only) will be 2,653.17 t. As total fishing capacity is 2,366.12 t, Tunisia has an undercapacity of 287,05 t (see **Table 2**).

3. Annual farming management plan (para 12; 22-26), if appropriate

In accordance with paragraphs 24 to 27 of Rec. 19-04/paragraphs 22-26 of Rec. 21-08, the input volume for 2022 of bluefin tuna will be adjusted to 2655 t, i.e. proportional to the quota allocated to Tunisia for 2022.

Seven (7) farms envisage engaging in operations in 2022 (**Table 3**). Any potential modifications to the farming plan will be notified to ICCAT within the required timeframe.

On the basis of the follow-up of bluefin fattening activities in Tunisia, there be no carry-over from the 2021 season to the 2022 season.

4. Monitoring, control and inspection plan

a) Monitoring, control and inspection by CPC (para 12c)

In accordance with the domestic legislation in force, at-sea inspections in the fishing areas during the campaign will be carried out by agents authorised to police the fisheries from different corps that operate at sea. They are responsible for monitoring and assessment of compliance with ICCAT management measures.

Requests for entry and use of Tunisian ports by foreign-flagged vessels will be reviewed and granted, if appropriate, by the relevant port and maritime authorities.

In case of authorisation for port entry and use, in-port inspections will be carried out by government officials of the relevant authority.

In addition, control measures are provided for in Rec. 19-04 (paras 83 and 84)/Rec. 21-08 (paras 95 and 96) for regional and national observers programmes which ensure coverage of:

- 100% of purse seiners authorised to actively fish for bluefin tuna,
- 100% of authorised towing vessels,
- 100% of bluefin tuna transfer operations from purse seiners, from caging on farms, from one farm to another,
- 100% of harvesting operations.

Measures regarding sealing of bluefin tuna cages stated in paras 128, 159, 164, 216, Annexes 4, 6 and 14 of Rec. 21-08 will be applied in the 2022 season.

Random control operations will be carried out in active farms by government officials of the relevant authority after the end of caging and in accordance with para 208 of Rec. 21-08. These control operations will be carried out for at least 10% of the quantity of caged bluefin tuna in each fattening farm.

In accordance with paragraph 102 of Recommendation 21-08. Tunisia will authorise, if appropriate, harvesting operations on its farms of up to 1,000 kg per day and up to a maximum of 50 t per farm per year to supply the market with fresh bluefin tuna and will ensure coverage and validation of all its operations through deployment of national inspectors throughout the entirety of these operations.

b) Scheme of Joint International Inspection (para 228-231)

In accordance with the provisions of Annex 7 of Rec. 19-04/21-08, it is envisaged that the vessel AMILCAR MA 878 will participate in the Scheme of Joint International Inspection. Onboard inspectors will ensure implementation of inspection and boarding activities for all authorised Tunisian and foreign vessels The operations period will last for 2 months (15 May – 15 July 2022) and concerns in particular bluefin tuna fishing, towing and caging activities, in accordance with the relevant provisions of international law of the sea.

Inspection activities will cover in particular:

- Onboard documents;
- Catch and transfer activities into towing and farming cages;
- Video recordings of catch transfer operations;
- Potential infringements of the conservation and management measures of Rec. 19-04/21-08.

5. Others

- Designated ports

12 ports have been designated in accordance with the ICCAT Recommendation.

Bizerte Gabès **Kélibia** La Chebba La Goulette **Mahdia** Monastir **Sfax Sousse** Tabarka Teboulba Zarzis

Scientific programme

A periodic sampling and scientific monitoring programme is implemented in Tunisian fattening farms. The main data collected concern demographic structures and size weight relations.

In addition, an onboard scientific observers programme, covering more than 10% of purse seiners fishing for bluefin tuna is in place. This programme aims to collect fishery data (place, catch, composition...) and bycatch (cetaceans, turtles, sea birds, sharks...).

It should be noted that Tunisia also participates in the GBYP programme (tagging, species biology...) and provision of scientific data to the SCRS. These programme are implemented by the National Institute of Sea Sciences and Technologies (INSTM) in cooperation with the General Directorate of Fisheries and Aquaculture (DGPA) and the profession.

INTERSESSIONAL MEETING OF PANEL 2 – ONLINE, MARCH 2022

Table 2.							1				
Tuna vessel fleet	Fishing fleet						Fishing capacity				
Type	Best catch rates defined by the SCRS in 2009 (t)	2008	2019	2020	2021	2022	2008	2019	2020	2021	2022
Purse seiner over 40 m	70.7	1	0	0	0	0	70.7	0	0	0	0
Purse seiner between 24 and 40 m	49.78	24	31	32	32	34	1194.72	1543.18	1592.96	1592.96	1692.52
Purse seiner less than 24 m	33.68	16	13	17	15	20	538.88	437.84	572.56	505.2	673.6
Purse seine total fleet		41	44	49	47	54	0	0	0	0	0
Longliner over 40 m	25	0	0	0	0		0	0	0	0	0
Longliner between 24 and 40 m	5.68	0	0	0	0		0	0	0	0	0
Longliner less than 24 m	5	1	0	0	0		5	0	0	0	0
Total longline fleet		1	0	0	0		0	0	0	0	0
Baitboat	19.8	0	0	0	0		0	0	0	0	0
Handline	5	0	0	0	0		0	0	0	0	0
Trawler	10	0	0	0	0		0	0	0	0	0
Тгар	130	0	0	0	0		0	0	0	0	0
Small coastal vessels and baitboats from Azores, Canary Islands and Madeira	Not applicable										
Other (please specify)	5	0	0	0	0		0	0	0	0	0
Total fleet/fishing capacity		41	44	49	47	54	1809.3	1981.02	2165.52	2098.16	2366.12
Quota							2254.48	2400.00	2655.00	2655.00	2655.00
Percentage allocated for bycatch								1%	1%	1%	1% (26.55 t)
Adjusted quota (if applicable) *							2364.48	2400.00	2675.40	2676.55	2653.17
Under/overcapacity							-555.18	-418.98	-509.88	-578.39	-287.050

* Adjusted quota (2,653.17 t) = initial quota (2,655 t) + unused quota from 2021 (24.72 t), of which 26.55 t are set aside for bycatch and 2,653.17 t remain available for vessels.

Table 3	3.
---------	----

Farm name	ICCAT No.	Management establishmen t	Farm coordinates	Wild input (t)	Farming capacity (t)
VMT	AT001TUN00001	VMT Sahbi sallem	36°00'18"N - 10°34'36"E - 36°00'18"N - 10°34'55"E - 36°00'15"N - 10°34'0"E - 36°00'15"N - 10°34'0"E - 36°00'15"N - 10°34'37"E -	400	750
TT	AT001TUN00002	TT Abdelwaheb Ben Ramdhane	35°25'0''N - 11°04' 40'' E 35°25'00''N - 11°05' 04'' E 35°24'38''N - 11°04' 40'' E 35°24'38''N - 11°05' 04'' E	500	1000
SMT	AT001TUN00003	SMT Etat	35°19'00''N - 11°09'10''E - 35°19'00''N - 11°08'10''E - 35°18'42''N - 11°09'10''E - 35°18'42''N - 11°09'10''E - 35°18'42''N - 11°09'10''E -	500	1000
TFT	AT001TUN00004	TFT Ridha Sallem	36°01'49"N - 10°34'0"E - 36°01'38"N - 10°34'0"E - 36°01'49"N - 10°34'37'E - 36°01'38"N - 10°34'37'E - 36°01'38"N - 10°34'37"E -	400	750
SNB	AT001TUN00005	SNB Jaouher ben Hmida and Sami Neifer	35°18'10"N - 11°08' 26" E - 35°18'10"N - 11°08' 10" E - 35°17'53"N - 11°08' 26" E - 35°17'53"N - 11°08' 10" E -	300	500
тнс	AT001TUN00006	THC Taher Hajji and mohamed Chiha	35°18'10"N - 11°08' 56" E - 35°18'10"N - 11°08' 40" E - 35°17'53"N - 11°08' 56" E - 35°17'53"N - 11°08' 40" E -	300	500
Farm 7	TBD	TBD		255	500
TOTAL				2655	5000

TURKEY

Fishing Plan Year: 2022

1. Details of annual fishing plan for catching vessels and traps (paras 14-15)

Turkey will implement a total of 2,305 t catch limit for bluefin tuna in the Eastern Atlantic and Mediterranean for 2022 (as allocated for Turkey for the year 2021).

The rules established by ICCAT Rec. 21-08, will be transposed into Turkish domestic regulation through "Ministerial Communiqué on Bluefin tuna Fishing, Farming and Trading".

Fisheries and farming activities for the eastern Atlantic and Mediterranean Bluefin tuna (E-BFT) will be conducted in the context of Turkey's national quota and individual quotas shall be allocated for each E-BFT catching vessel.

Ministry of Agriculture and Forestry (MoAF) shall announce the above-mentioned decision to all sector stakeholders in accordance with the Ministerial Notifications and the Communiqué on E-BFT.

MoAF shall issue fishing permits for all E-BFT fishing vessels to be authorized for 2022. All fishing vessels authorized by MoAF shall de reported to ICCAT in a timely manner. All vessels shall be equipped and monitored with an operational Vessel Monitoring System in line with the obligation stipulated in para 218 of Rec. 21-08.

The authorized E-BFT fishing season for purse seiners shall be implemented from 15 May to 1 July in accordance with Para 28 of Rec. 21-08.

Fishing permits issued by MoAF shall be mandatory for E-BFT fishing vessels to operate for the 2022 fishing season. Leaving a margin for a potential change in total number and length distribution of vessels to be authorized until the reporting deadline, with a view to fulfil the relevant capacity adjustment provisions of Rec. 21-08 and taking into account domestic process applied by the Ministry; fishing permits are expected to be granted to maximum 30 purse seiners as BFT catching vessels for 2022 BFT fishing season. Similarly, around 70 E-BFT other vessels (towing, support and auxiliary) are planned to be authorized by MoAF.

MoAF plans to allocate the total quota for each authorized vessel based on a national criteria on activities and track records of the fishing vessels involved. Carry-over of unused quotas shall not be authorized.

Taking into account the catch trends pertinent to previous seasons, it is decided to allocate a specific quota level as 13 t for artisanal, coastal, recreational and sport fisheries and 35 t for by-catch in 2022. All by-catches shall be deducted from the total quota.

		Euclarian of CDC	Relevant domestic	
	ICCAT requirement	Explanation of CPC actions taken to	laws or regulations	Note:
	(per Rec. 21-08)	implement	(as applicable)	Note:
1	Catch recording and	Recording/reporting	(us upplicuble)	
1	Catch recording and reporting (paras 74-88)	requirements shall		
	reporting (paras / 4-00)	be implemented in	Ministerial	
		-		
		line with paras 74-	Communiqué on E-	
		88 of Rec. 21-08.	BFT Fishing,	
			Farming and	
		Both electronic and	Trading	
		bound logbook shall		
		be used for the		
		recording of catch		
		data. Dead fish		
		(retained or		
		discarded) will be		
		counted against the		
0	Piekenie er er et e	quota.	Minister 1	
2	Fisheries openings	Paras 28-32 of Rec.	Ministerial	
	(paras 28-32)	21-08 shall be implemented as	Communiqué on E-	
		-	BFT Fishing,	
		required.	Farming and Trading	
		Turkey requests the	Traumg	
		application of the		
		derogation in para		
		28 of Rec. 21-08 for		
		open season in the		
		eastern		
		Mediterranean Sea,		
		as follows.		
		Fishing for E-BFT by		
		purse-seiners shall		
		be allowed for the		
		period 15 May - 01		
		July in the eastern		
		Mediterranean Sea		
		(for fishing areas		
		37.3.1. and 37.3.2).		
		It is expected that		
		some E-BFT fishing		
		operators may		
		prefer to carry-out		
		fisheries activities in		
		line with Rec. 21-08		
		in the high seas of		
		the Mediterranean		
		Sea (possibly within		
		area 37.2) within the		
		period 26 May - 1		
3	Minimum size	July. Paras 33-35 of Rec.	Ministerial	
5	(paras 33-35)	21-08 shall be	Notification	
	(paras 55-55)	implemented as	Regulating	
		required.	Commercial	
		requireu.	Fisheries /	
			1 131101 103 /	

		T. 1.11. 1.		
		It is prohibited to	Communiqué on E-	
		catch, retain on	BFT Fishing,	
		board, transfer, land,	Farming and	
		transport, store, sell,	Trading	
		display or offer for		
		sale of E-BFT less		
		than 30 kg or with		
		fork length of less		
		than 115 cm.		
		By-catch of bluefin		
		tuna under the		
		tolerated size and		
		weight or over the		
		limit referred to		
		above are released.		
		Dead and undersized		
		specimens are		
		discarded at sea and		
		deducted from		
		Turkey's quota.		
4	By-catch	Para 37 of Rec. 21-	Ministerial	
	(para 37, including %)	08 shall be	Notification	
		implemented as	Regulating	
		required.	Commercial	
		-	Fisheries /	
		A 35t (1,5%) specific	Communiqué on E-	
		quota shall be	BFT Fishing,	
		allocated for by-	Farming and	
		catch in 2022.	Trading	
		Level of by-catch in		
		2021= 35 tons, 1,5%		
		2020 = 05 tons, 0,2%		
		2019 = 50 tons, 2,7%		
		The level of by-catch		
		shall not exceed 20%		
		of the total catch on		
		board at the end of		
		each fishing trip and		
		shall be calculated in		
		relation with the		
		total catches on-		
		board as "in weight"		
		(or "in number of		
		species" in case of		
		tuna and tuna like		
		species fishery).		
		All by-catches		
		including discards		
		shall be deducted		
		from the total quota.		
5	Recreational and sports	Paras 38-46 of Rec.	Ministerial	
			Notification	
	fisheries	21-08 shall be		
		implemented as	Regulating Amateur	
	fisheries			

				· · · · · · · · · · · · · · · · · · ·
		Recreational and	Communiqué on E-	
		sport fisheries on E-	BFT Fishing,	
		BFT is subject to	Farming and	
		authorization for	Trading	
		each vessel. Catch		
		and retention on		
		board,		
		transshipment or		
		landing of more than		
		one E-BFT individual		
		per vessel per day is		
		prohibited.		
		The marketing of E-		
		BFT caught in		
		recreational and		
		sport fishing is		
		prohibited.		
		Catch data obtained		
		from the		
		recreational fishery		
		shall be submitted to		
		the Ministry, all		
		recreational catches		
		shall be counted		
		against Turkey's		
		total quota		
		dedicated for		
		recreational and		
		sports fisheries.		
6	Transhipment	Paras 89-94 of Rec.	Ministerial	
6	Transhipment (paras 89-94)	Paras 89-94 of Rec. 21-08 shall be	Communiqué on E-	
6		Paras 89-94 of Rec. 21-08 shall be implemented as	Communiqué on E- BFT Fishing,	
6		Paras 89-94 of Rec. 21-08 shall be	Communiqué on E- BFT Fishing, Farming and	
6		Paras 89-94 of Rec. 21-08 shall be implemented as required.	Communiqué on E- BFT Fishing,	
6		Paras 89-94 of Rec. 21-08 shall be implemented as required. Transhipment at sea	Communiqué on E- BFT Fishing, Farming and	
6		Paras 89-94 of Rec. 21-08 shall be implemented as required. Transhipment at sea operations of E-BFT	Communiqué on E- BFT Fishing, Farming and	
6		Paras 89-94 of Rec. 21-08 shall be implemented as required. Transhipment at sea	Communiqué on E- BFT Fishing, Farming and	
6		Paras 89-94 of Rec. 21-08 shall be implemented as required. Transhipment at sea operations of E-BFT shall be prohibited.	Communiqué on E- BFT Fishing, Farming and	
6		Paras 89-94 of Rec. 21-08 shall be implemented as required. Transhipment at sea operations of E-BFT shall be prohibited. E-BFT fishing vessels	Communiqué on E- BFT Fishing, Farming and	
6		Paras89-94 of Rec.21-08shallbeimplementedasrequired.Transhipment at seaoperations of E-BFTshall be prohibited.E-BFT fishing vesselsshallonly	Communiqué on E- BFT Fishing, Farming and	
6		Paras89-94 of Rec.21-08shallbeimplementedasrequired.Transhipment at seaoperations of E-BFTshall be prohibited.E-BFT fishing vesselsshallonlytransship/landE-	Communiqué on E- BFT Fishing, Farming and	
6		Paras89-94 of Rec.21-08shallbeimplementedasrequired.Transhipment at seaoperations of E-BFTshall be prohibited.E-BFT fishing vesselsshallonlytransship/landE-BFTcatchesin the	Communiqué on E- BFT Fishing, Farming and	
6		Paras89-94 of Rec.21-08shallbeimplementedasrequired.Transhipment at seaoperations of E-BFTshall be prohibited.E-BFT fishing vesselsshallonlytransship/landE-BFT catchesin theportsdesignatedfor	Communiqué on E- BFT Fishing, Farming and	
6		Paras89-94 of Rec.21-08shallbeimplementedasrequired.Transhipment at seaoperations of E-BFTshall be prohibited.E-BFT fishing vesselsshallonlytransship/landE-BFTcatchesin the	Communiqué on E- BFT Fishing, Farming and	
6		Paras89-94 of Rec.21-08shallbeimplementedasrequired.Transhipment at seaoperations of E-BFTshall be prohibited.E-BFT fishing vesselsshallonlytransship/landE-BFTcatchesBFTcatchesintheportsdesignatedforthatpurposes.	Communiqué on E- BFT Fishing, Farming and	
6		Paras89-94 of Rec.21-08shallbeimplementedasrequired.Transhipment at seaoperations of E-BFTshall be prohibited.E-BFT fishing vesselsshallonlytransship/landE-BFTcatchesBFTcatchesportsdesignatedforthat purposes.List of designatedE-	Communiqué on E- BFT Fishing, Farming and	
6		Paras 89-94 of Rec.21-08 shall beimplemented asrequired.Transhipment at seaoperations of E-BFTshall be prohibited.E-BFT fishing vesselsshall onlytransship/land E-BFT catches in theports designated forthat purposes.List of designated E-BFT Landing and	Communiqué on E- BFT Fishing, Farming and	
6		Paras 89-94 of Rec.21-08 shall beimplemented asrequired.Transhipment at seaoperations of E-BFTshall be prohibited.E-BFT fishing vesselsshall onlytransship/land E-BFT catches in theports designated forthat purposes.List of designated E-BFT Landing andTranshipment Ports:	Communiqué on E- BFT Fishing, Farming and	
6		Paras 89-94 of Rec.21-08 shall beimplemented asrequired.Transhipment at seaoperations of E-BFTshall be prohibited.E-BFT fishing vesselsshall onlytransship/land E-BFT catches in theports designated forthat purposes.List of designated E-BFT Landing andTranshipment Ports:1. Adana Province:	Communiqué on E- BFT Fishing, Farming and	
6		Paras 89-94 of Rec.21-08 shall beimplemented asrequired.Transhipment at seaoperations of E-BFTshall be prohibited.E-BFT fishing vesselsshall onlytransship/land E-BFT catches in theports designated forthat purposes.List of designated E-BFT Landing andTranshipment Ports:1. Adana Province:Karatas fishing port	Communiqué on E- BFT Fishing, Farming and	
6		Paras 89-94 of Rec.21-08 shall beimplemented asrequired.Transhipment at seaoperations of E-BFTshall be prohibited.E-BFT fishing vesselsshall onlytransship/land E-BFT catches in theports designated forthat purposes.List of designated E-BFT Landing andTranshipment Ports:1. Adana Province:Karatas fishing port2. Antalya Province:	Communiqué on E- BFT Fishing, Farming and	
6		Paras 89-94 of Rec.21-08 shall beimplemented asrequired.Transhipment at seaoperations of E-BFTshall be prohibited.E-BFT fishing vesselsshall onlytransship/land E-BFT catches in theports designated forthat purposes.List of designated E-BFT Landing andTranshipment Ports:1. Adana Province:Karatas fishing port2. Antalya Province:Antalya fishing port	Communiqué on E- BFT Fishing, Farming and	
6		Paras 89-94 of Rec.21-08 shall beimplemented asrequired.Transhipment at seaoperations of E-BFTshall be prohibited.E-BFT fishing vesselsshall onlytransship/land E-BFT catches in theports designated forthat purposes.List of designated E-BFT Landing andTranshipment Ports:1. Adana Province:Karatas fishing port2. Antalya Province:Antalya fishing portGazipasa fishing port	Communiqué on E- BFT Fishing, Farming and	
6		Paras 89-94 of Rec.21-08 shall beimplemented asrequired.Transhipment at seaoperations of E-BFTshall be prohibited.E-BFT fishing vesselsshall onlytransship/land E-BFT catches in theports designated forthat purposes.List of designated E-BFT Landing andTranshipment Ports:1. Adana Province:Karatas fishing port2. Antalya Province:Antalya fishing port3. Mersin Province:	Communiqué on E- BFT Fishing, Farming and	
6		Paras 89-94 of Rec.21-08 shall beimplemented asrequired.Transhipment at seaoperations of E-BFTshall be prohibited.E-BFT fishing vesselsshall onlytransship/land E-BFT catches in theports designated forthat purposes.List of designated E-BFT Landing andTranshipment Ports:1. Adana Province:Karatas fishing port2. Antalya fishing port3. Mersin Province:Erdemli fishing port	Communiqué on E- BFT Fishing, Farming and	
6		Paras 89-94 of Rec.21-08 shall beimplemented asrequired.Transhipment at seaoperations of E-BFTshall be prohibited.E-BFT fishing vesselsshall onlytransship/land E-BFT catches in theports designated forthat purposes.List of designated E-BFT Landing andTranshipment Ports:1. Adana Province:Karatas fishing port2. Antalya Fishing port3. Mersin Province:Erdemli fishing port4. Hatay Province:	Communiqué on E- BFT Fishing, Farming and	
6		Paras 89-94 of Rec.21-08 shall beimplemented asrequired.Transhipment at seaoperations of E-BFTshall be prohibited.E-BFT fishing vesselsshall onlytransship/land E-BFT catches in theports designated forthat purposes.List of designated E-BFT Landing andTranshipment Ports:1. Adana Province:Karatas fishing port2. Antalya fishing port3. Mersin Province:Erdemli fishing port	Communiqué on E- BFT Fishing, Farming and	

				,
		5.Canakkale		
		Province:		
		Kabatepe fishing		
		port		
		Gulpinar fishing port		
		6. Istanbul Province:		
		Gurpinar fishing port		
		Tuzla fishing port		
		7. Izmir Province:		
		Karaburun fishing		
		port		
7	VMS (paras 218-224)	Paras 218-224 of	Ministerial	
	u ,	Rec. 21-08 shall be	Notification	
		implemented as	Regulating	
		required.	Commercial	
			Fisheries /	
		Fishing vessels	Communiqué on E-	
		requesting any of	BFT Fishing,	
		the E-BFT fishing	Farming and	
		vessel permits for	Trading	
		the 2022 fishing	Induling	
		season shall be		
		equipped with a full-		
		time operational		
		satellite-based		
		vessel monitoring		
		system (VMS)		
		onboard, as required		
		by MoAF. The transmission of		
		The transmission of		
		VMS data to ICCAT		
		shall be started at		
		least 5 days before		
		their period of		
		authorisation and		
		shall be continued at		
		least 5 days after		
		their period of		
		authorisation.		
		Position reporting in		
		every one hour shall		
		be required from the		
		authorized E-BFT		
		fishing vessels,		
		including E-BFT		
		towing vessels.		
8	CPC observers	Paras 95-100 of Rec.	Ministerial	
	programme	21-08 shall be	Notification	
	(paras 95-100)	implemented as	Regulating	
		required.	Commercial	
		·	Fisheries /	
		Presence of "CPC	Communiqué on E-	
		Observers" on all E-	BFT Fishing,	
		BFT Towing Vessels	Farming and	
		shall be ensured	Trading	
		during the whole E-		
		BFT catching,		
		transferring and		
1		ti ansiti i ng anu		

				I
		caging operations at		
		sea and at farm sites		
	Decional abarrente	in 2022.	Ministerial	
9	Regional observers	Paras 101-107 of	Ministerial	
1	programme	Rec. 21-08 shall be	Notification	
	(paras 101-107)	implemented as	Regulating	
		required.	Commercial	
			Fisheries /	
			Communiqué on E-	
			BFT Fishing,	
		100% Coverage of	Farming and	
		"ICCAT Regional	Trading	
		Observers" on E-BFT		
		Catching Vessels and	As a derogation to	
		at E-BFT Farming	the provisions of	
		Facilities (at the	para 101, harvesting	
		time of caging and	from farms up to	
		harvest operations)	1000 kg per day and	
		shall be mandatory.	up to a maximum of	
1			50 tons per farm per	
			year to supply the	
1			fresh bluefin tuna	
			market may be	
			authorized by the	
			Ministry without	
			ICCAT regional	
			observer coverage.	
			In such cases,	
			ministerial	
			inspector(s) shall be	
			present in the	
			related farming facility for 100% of	
			such harvests,	
			control the entire	
			operation and validate the	
			harvested quantities	
1				
	Other requirements such as	In line with para 238	in the eBCD system. Ministerial	
	Other requirements, such as: tagging programme (para	of Rec. 21-08:	notification	
1	44) etc.	To ensure a proper	regulating	
	<i>ττj</i> ειι.	implementation of	commercial	
		the measures related	fisheries /	
		to the sealing of	Communiqué on E-	
		bluefin tuna cages	BFT Fishing,	
		(paras 128, 159, 164,	Farming and	
		216, Annex 4, Annex	Trading	
1		6 and Annex 14); a	inaunig	
1		transitional period		
		will be implemented		
		by Turkey until		
		January 2023; upon		
		the need to find and		
		implement the most		
		convenient tools and		
		methods to ensure a		
1		good compliance to		
		the measure.		

A list of designated ports for landing and transhipment through form CP24 is attached as **Annex 1** to this Plan.

2. Annual fishing capacity management plan (paras 16-21)

Fishing permits are planned to be granted to a maximum of 30 purse seine vessels as BFT catching vessels by MoAF. This figure is the ceiling for BFT Catching Vessels that can be authorized in 2022. A total of 70 E-BFT other vessels (towing, support and auxiliary) are planned to be authorized by MoAF. A viable amount of quota shall be allocated to the authorized E-BFT catching vessels acquiring valid fishing permits for the 2022 E-BFT fishing season).

3. Annual farming management plan (paras 12; 22-26), as applicable

Information on the farm CPC competent authority and the list of contact points nominated as responsible for the implementation national caging activities and their control are provided as follows:

Farm CPC Competent Authority: Ministry of Agriculture and Forestry / General Directorate of Fisheries and Aquaculture.

List of Contact Points:

Mr. Melih ER, Head of Department, melih.er@tarimorman.gov.tr Mr. Huseyin KARCI, Coordinator, huseyin.karci@tarimorman.gov.tr Mr. Fazli GUNGOR, Engineer, fazli.gungor@tarimorman.gov.tr

All farm activities shall be subject to regular monitoring, control and inspections by MoAF in 2022. These will be conducted on a quarterly basis in general or on caging operation, transfer operation, harvesting operation basis, whichever is applied in the context of Rec. 21-08. The inspections to be carried out by the Ministry throughout the year are planned on a farm basis and taking into account risk-based prioritization. Results of conventional and stereoscopic camera systems will be utilized by MoAF to estimate quota uptake.

Random controls will be carried-out on the basis of risk assessment and in line with paras 207-217 of Rec. 21-08. A 10% of the number of cages in each farm shall be covered in 2022 and documented data/information (cage content declared, farm schematic plans in the inventory of MoAF, related ITD(s), ICD(s), BCD, etc) will be cross-checked.

Without prejudice to the provisions of paragraph 238 of Rec. 21-08, with an intent to identify the most convenient tools/methods for proper implementation in 2023; MoAF will establish protocols for the sealing of transport cages and farm cages, and require that the farm cages containing bluefin tuna will be sealed at all times in 2022.

Country FFB*		Active/	Capacity	Input	FFB Coordinates
		Inactive	(t)*	Capacity(t)*	
	Akua Group	Active			38 29 16,73 N, 26 23 23,12 E
Turkey	Orkinos		800	352,299	38 29 22,41 N, 26 23 23,08 E
Turkey	Besiciligi		000	552,277	38 29 22,37 N, 26 23 15,88 E
	Projesi				38 29 16,69 N, 26 23 15,90 E
	Akua Group	Active			38 27 24,00 N, 26 27 18,00 E
Turkey	Orkinos		800	352,299	38 27 12,00 N, 26 27 18,00 E
Turkey	Besiciligi		000	552,277	38 27 12,00 N, 26 27 09,00 E
	Projesi				38 27 24,00 N, 26 27 09,00 E
	BASARANLAR	Active			38 10 42,97 N, 26 42 18,41 E
Turkey	ORKINOS		900	396,336	38 10 48,53 N, 26 42 24,72 E
Turkey	BESICILIGI		500	570,550	38 10 45,27 N, 26 42 29,32 E
	PROJESI				38 10 39,72 N, 26 42 23,02 E
		Active			38 24 40,00 N, 26 23 14,00 E
Turkey	KILIÇ Orkinos		1840	1840 810,287	38 24 40,00 N, 26 23 20,00 E
runcy	Besiciliği Projesi	1010	1010		38 24 34,00 N, 26 23 20,00 E
					38 24 34,00 N, 26 23 14,00 E
		Active			38 24 59,00 N, 26 24 44,00 E
Turkey	Sagun Orkinoz		1000	440,373	38 24 59,00 N, 26 24 52,00 E
	Besiciliği Projesi				38 24 46,00 N, 26 24 52,00 E
					38 24 46,00 N, 26 24 44,00 E
	AK-TUNA	Active			38 23 29,00 N, 26 26 10,00 E
Turkey	ORKINOS		1000	440,373	38 23 23,00 N, 26 26 10,00 E
5	BESICILIGI			- ,	38 23 23,00 N, 26 26 31,00 E
	PROJESI				38 23 29,00 N, 26 26 31,00 E
Turleast		Inactive	500 ⁽¹⁾		
Turkey			500 (1)		
	TOTAL		6,840	2,792	

With reference to paras 12; 22-26, annual farming management plan for the year 2022 is provided below:

* In case of any changes, final version of farming capacity plan shall be reported by 1 June.

(1) The total farm capacity of Turkey pertinent to the reference period is 6,840 metric tons. Without any prejudice to the right of utilization at any time, the farm capacity of 500 metric tons shown in the table above that belongs to Turkey will not be used for the year 2022.

Based on the results of carryover transfers from the 2021 season to the 2022 season, and data obtained from the Ministry's Fisheries and Aquaculture Information System (SUBIS); the estimated total amount of bluefin tuna available for farming is around 1.225,142 metric tons as of 25 February 2022. An annual carry-over declaration report for all farms will be submitted as an annex to the revised farming management plan, when all carryover assessment transfers are completed.

4. Monitoring, control and inspection plan

a) CPC's monitoring, control and inspection (para 12 c)

The CPC control competent authority and the list of contact points nominated as responsible for the implementation of this monitoring, control and inspection plan are provided as follows:

CPC Competent Authority: Ministry of Agriculture and Forestry / General Directorate of Fisheries and Aquaculture

List of Contact Points:

Mr. Melih ER, Head of Department, melih.er@tarimorman.gov.tr Mr. Huseyin KARCI, Coordinator, huseyin.karci@tarimorman.gov.tr Mr. Fazli GUNGOR, Engineer, fazli.gungor@tarimorman.gov.tr

Monitoring, control and inspection of E-BFT fishing and transfer operations

All vessels shall be equipped and monitored with an operational Vessel Monitoring System. The Fisheries Monitoring Center (FMC) operated by the Ministry shall continue to be utilized during the whole fishing campaign.

In collaboration with Turkish Coast Guard Command (TCGC), comprehensive at-sea inspection coverage shall be ensured by MoAF during 2022 E-BFT fishing season. To that end, an autodyne research vessel - namely AKDENİZ ARAŞTIRMA 1- will be commissioned by MoAF to carry out inspections at sea.

A continuous monitoring, control and inspection shall be ensured at potentially active landing ports through the assignment of MoAF inspectors. Additionally, random inspections by MoAF shall continue even before/after the fishing season at the landing ports, transport vehicles and fish markets to check and record any landing, transport or storing of E-BFT. Artisanal, coastal fisheries, recreational and sportive fisheries shall be inspected in scope of the scheduled annual inspections to be undertaken by MoAF and TCGC in territorial waters.

If the video footage does not meet the minimum standards, the donor operator will conduct voluntary transfer(s), and MoAF shall order a control transfer in case determination of the number of fish being transferred cannot be estimated through voluntary transfers.

Monitoring, control and inspection of E-BFT caging operations

MoAF inspectors shall control proper implementation of caging programmes at farming facilities on a regular basis. All transfers from towing vessels to farm cages shall be monitored by stereoscopic cameras as well as conventional cameras and the records of each transfer shall be provided to MoAF for assessment. Farm operator shall communicate the results of the caging programme to ministerial inspector and ICCAT Regional Observer. Those results shall also be communicated to the catching CPC, when applicable.

In accordance with the related provisions of Rec. 21-08; farm operators shall be allowed to carry-over of non-harvested bluefin tuna prior to the beginning of the 2022 purse seiner fishing season through carry over assessment transfers of non-harvested bluefin tunas to another empty cage(s) by using stereoscopic control cameras. The carry-over assessment shall be made under the presence of ministerial inspectors and reported to ICCAT. Carry-over declaration will be transmitted as an annex to the revised farming management plan within 15 days after the end of the assessment operation.

As provided in Section 3 above, MoaF shall carry out random controls at each of the farms before the first caging of 2022 in line with the procedures set out in paras 207-214 of Rec. 21-08.

b) Joint Scheme of International Inspection (paras 228-231)

Turkey plans to continue its longstanding voluntary contribution to the ICCAT Joint Scheme of International Inspection in 2022. In this respect, Turkish Coast Guard Command schedules to designate 77 inspection boats, 17 air control assets (helicopters / planes) and 534 inspectors on the field during the 2022 E-BFT fishing campaign. Additionally, Turkish Naval Forces Command intends to join the inspection scheme of 2022 through assigning a 54 inspection vessels during the 2022 E-BFT fishing campaign.

Furthermore, an additional inspection vessel - namely AKDENİZ ARAŞTIRMA 1- that has been assigned by MoAF will also contribute to the activities under the ICCAT Scheme of Joint International Inspections in the region.

Based on a risk analysis approach, the locations where the fishing vessels were mostly concentrated during previous seasons is planned to be focused on 2022. In this context, E-BFT fishing and transferring activities, as well as, Med-SWO fishing activities will continue to be inspected on a regular throughout the upcoming fishing campaign.

The records of the VMS signals will regularly be monitored at the premises of MoAF and at Coast Guard Main Operation Centre in Ankara, as well as, at regional operation centres of TCGC.

TCGC shall take into account the probable position data of the fishing vessels which will be obtained from the VMS during the ICCAT inspections.

The inspections shall be conducted in territorial waters of Turkey, high seas of Mediterranean and high seas of the Aegean Sea. ICCAT inspections by the TCGC assets shall be carried out during the whole period of E-BFT Fishing Season.

The means of at-sea inspections shall be deployed mainly at E-BFT and Med-SWO fishing grounds which are determined based on 2021's risk assessment data.

5. Others

Turkey is one of the Contracting Parties who financially contributes and supports ICCAT GBYP programme.

INTERSESSIONAL MEETING OF PANEL 2 - ONLINE, MARCH 2022

Tuna vessel fleet		Fishi	ng fleet					Fis	shing Cape	acity	
Туре	Best catch rates defined by the SCRS in 2009 (t)	2008	2019	2020	2021	2022	2008	2019	2020	2021	2022(*)
Purse seiner over 40m	70.7	41	11	20	26	26	2899	777	1414	1838,2	1838,2
Purse seiner between 24 and 40m	49.78	49	18	7	5	4	2439	896	348	248,9	199,12
Purse seiner less than 24m	33.68	3	0	0	0	0	101	0	0	0	0
Purse seine total fleet		93	29	27	31	30	5439	1673	1762	2087,1	2037,32
Longliner over 40m	25										
Longliner between 24 and 40m	5.68										
Longliner less than 24m	5										
Total longline fleet											
Baitboat	19.8										
Handline	5										
Trawler	10										
Trap	130										
Small coastal vessels and baitboats from the Azores, Canary Islands and Madeira	N/A										
Other (please specify)	5	-	-	-	-	-			48	13	13(**)
Total fleet/fishing capacity		93	29	27	31	30	5439	1861	1810	2100,1	2050,32
Quota							887	1880	2305	2305	2305
Percentage allocated to by-catch								50 (2.7%)	5 (0.2%)	35 (1.5%)	35 (***) (1.5%)
Adjusted quota (if applicable)								1830	2300	2270	2270
Allowance for sports/recreational (if applicable)											
Under/ overcapacity							4552	-31	-495	-169,9	-219,68

(*) Numbers of vessels to be authorized and their length distributions are provisional based on presumptions. Definite number and breakdown of vessels will be added up by April 30. (**) Allocated for the purposes of artisanal and coastal, recreational and sport fisheries. (***) 35 t of which has been set aside for by-catch.

UNITED KINGDOM

Fishing Plan Year: 2022

1. Details of annual fishing plan for catching vessels and traps (paras 14-15)

Under the Trade and Cooperation Agreement (TCA) between the UK and the EU, a split of the previous EU share of Eastern Atlantic Bluefin Tuna (EBFT) has been agreed, resulting in i) a UK share equal to 0.25% of the old EU share or 0.13% of the global TAC, and ii) a commensurate reduction in the EU share. This agreement will not affect the current allocations to any other CPC or otherwise impact the global TAC.

For 2022, the EU has transferred quota to the UK commensurate with the agreement reached (48.40 t).

The UK is taking a cautious and measured approach to managing bluefin tuna in UK waters. Our plan sets out our approach to managing bycatch and our intention to continue to run a tag and release programme building on a successful first year in 2021. The UK will not authorise any commercial fishing vessels to target BFT in 2022. Our management approach will be kept under close review during the course of the year. Any refinements to that approach that require adjustments to our Fishing Plan will be notified to ICCAT in line with Paragraph 15 of Recommendation 21-08.

Bycatch coverage

Bluefin tuna is becoming increasingly prevalent in UK waters, which is increasing the potential for interactions between the UK fishing fleet and EBFT. Prior to 2021 UK vessels which caught EBFT were required to release the fish alive, with dead catches reported to the relevant authorities and the catch surrendered for scientific sampling. In 2021, the UK reserved a proportion of quota (20 tonnes) to account for accidental bycatch in commercial fisheries targeting other species. In 2021 the total bycatch by UK commercial industry was 1.6 t of tuna. In 2022, the UK will again reserve 20 t for accidental bycatch. The UK considers this to be a sufficient tonnage to ensure we can properly account for all EBFT bycatch. We will keep this under close review as the year progresses and consider whether further quota should be used to cover bycatch.

To avoid incentivising the targeting of the species, commercial UK vessels will be permitted to land, and sell, a maximum of one bycaught fish per trip. This is in order to ensure they do not exceed the 20% maximum set out in paragraph 38 of Recommendation 21-08. Any further EBFT caught will be required to be released alive if possible. If dead the vessel will be required to notify the relevant authorities and may be required to retain the specimen for scientific sampling, but they cannot be offered for sale. All bycatches of dead EBFT will be deducted from UK quota.

If UK quota is exhausted, all vessels will be required to release live EBFT. Vessels, will (if it is safe to do so) following notification of the relevant authorities, still be required to retain dead EBFT under the UK Landing Obligation, which again may be sent for scientific sampling but cannot be offered for sale.

All bycaught EBFT will be subject to the requirements of the ICCAT bluefin tuna catch document programme (BCD).

Designated ports

The designated ports list is provided as an annex to this fishing plan.

Catch and Release Tag Programmes

A 'Catch And Release Tag' (CHART) programme for EBFT in UK waters is planned for 2022 and will be carried out in accordance with paragraph 44 of Recommendation 21-08. A small number of recreational fishing vessels will participate in the programme. Skippers will have to successfully apply and undergo the necessary training to participate. In 2022, 10 tonnes of the UK EBFT quota will be used to account for any at-boat incidental mortality associated with the CHART programme. The figure was established taking into consideration envisaged programme duration and number of vessels alongside our estimates of average days fished per month, Catch Per Unit Effort, weight, and at-vessel mortality. The quota will not be allocated

on a vessel-by-vessel basis but will instead cover the whole CHART programme. This figure is unchanged from 2021 and is considered suitably precautionary and more than sufficient to cover the envisaged activity, noting that in 2021 the UK tagged 704 fish and there were ten mortalities (totaling 1.365 t). An additional 48 specimens were tagged with electronic tags under the *Thunnus* UK project.

Vessels operating within the programme will be licensed or authorised by the relevant UK Fisheries Administrations and will carry out fishing under strict monitoring and reporting conditions. Observer coverage of the CHART programme will be at least 5% of all fishing trips and efforts will be made to capture a proportion of catch and tagging events via camera monitoring. Mechanisms will be in operation to pause, refine and if necessary close the programme in the face of incidental mortalities to ensure that the allocated quota is not exceeded.

Any incidental mortalities will not be offered for sale and may instead be used to support Atlantic bluefin tuna research. Data from the CHART programme will be reported to the scientific coordinator of the programme within 24 hours so that catches and incidental mortalities can be evaluated in near real-time.

Any dead catches by vessels not capable of bringing the specimen on board will be discarded, but the catches will still be recorded appropriately and counted against national quota. Dead discards are permitted in circumstances where the health and safety of the crew is likely to be endangered.

The fishing season for the CHART programme is envisaged to be mid-July to mid-December 2022.

Any additional fishing activities will be reflected in expedient amendments to the plan in line with ICCAT requirements.

Electronic tagging programmes

The UK also expects to continue its electronic tagging programmes supporting GBYP (Grand bluefin year Programme) with mortality covered by the Research Mortality Allowance rather than national quota.

		Explanation of CPC	Relevant domestic laws	
	ICCAT requirement (per Rec. 21-08)	actions taken to	or regulations (as	Note:
		implement	applicable)	
1	Catch recording and reporting	Commercial bycatch	Retained Regulations	
	(paras 74-88)		1224/2009, 404/2011	
		UK vessels will be	and 2016/1627	
		required to submit		
		information in		
		accordance with the		
		requirements set out		
		in ANNEX 2. UK		
		vessels will utilise		
		electronic reporting		
		systems to do so. Any		
		vessel which catches		
		an EBFT will be		
		required to alert the		
		relevant authority 4		
		hours prior to arrival		
		into port (where		
		fishing ground		
		distance is more than		
		4 hours away).		
		Whilst the UK does		
		have purse seine		
		vessels, none target		
		EBFT.		

			· · · · · · · · · · · · · · · · · · ·
		Daily reporting will	
		be required by	
		CHART skippers, to	
		the relevant	
		authorities, as	
		outlined below.	
		Demosticus	
		Recreational	
		Tagging programme	
		As a minimum, the CHART programme	
		will require	
		licensed/authorised	
		skippers to record	
		specified fishing and	
		capture data on	
		datasheets or via	
		electronic means	
		within 24 hours. Data	
		will include (among	
		other things) date,	
		time, location of	
		effort and capture,	
		number of bluefin	
		tuna caught and	
		tagged, their lengths,	
		along with any	
		incidental mortalities.	
		Any vessel which has an incidental EBFT	
		mortality will be	
		required to alert the	
		relevant authority 4	
		hours prior to arrival	
		into port (where	
		fishing ground	
		distance is more than	
		4 hours away).	
2	Fisheries openings	Commercial bycatch	
	(paras 28-32)	No active fishing	
		season for UK vessels	
		has been defined as	
		no vessels are	
		permitted to target	
		the stock in 2022. Recreational	
		Tagging programme	
		The CHART	
		programme is	
		envisaged to be open	
		for recreational	
		fishing between mid-	
		July and mid-	
0	Minimum ei -	December 2022.	Detained Dem 1 (1
3	Minimum size	Commercial bycatch UK commercial	Retained Regulation
	(paras 33-35)	fishing vessels will be	2016/1627
		required to release	
		any accidentally-	
		any accounting-	I

		caught undersized live EBFT (i.e. those below 30kg or with a fork length of less than 115cm). Undersized fish will not be allowed to be marketed or retained. All retained and dead EBFT will be deducted from UK quota and reported to ICCAT. Recreational Tagging programme As no EBFT will be landed as part of the	Landing obligation regulation 2013/1380 article 15.
		CHART programme,	
		no minimum sizes will be required.	
4	By-catch (para 37, including %)	Commercial fisheries for other species All UK landings of EBFT will be deducted from UK quota. A proportion (20 tonnes) of UK quota will be set aside to account for accidental bycatch by commercial fishing vessels targeting other species. Calculations of bycatch will be based on the proportion of EBFT as compared to live weight of all other species on board. Any bycaught EBFT will be subject to eBCD requirements. Only commercial fishing vessels likely to interact with EBFT will be permitted to sell EBFT and they will be limited to a maximum of one EBFT per trip.	S.23 of Fisheries Act 2020

	I	Г.а	Γ	1
		If more than one fish is caught, additional fish will be released if alive. If dead, the fish will be retained but will not be allowed to be sold. All retained fish will count towards against UK quota.		
		If UK quota is exhausted, vessels will still be required to retain dead EBFT but they will be sent for sampling and not sold.		
		All catch data will be provided to ICCAT.		
		Recreational Tagging programme A proportion (10 tonnes) will be allocated to account for incidental mortality in the		
		CHART programme.		
5	Recreational and sports fisheries (paras 38-46)	Non-tagging related recreational and sports fishing There are currently no plans to allow recreational fishing of EBFT outside of the CHART tagging programme in 2022. Enforcement of this will be conducted by relevant authorities within the different fisheries administrations of the UK. Recreational Tagging programme A CHART programme for EBFT in UK waters is planned for 2022 and will be carried out in accordance with	Skippers of vessels participating in the programme will be licenced or authorised by the relevant UK Fisheries Administration. Licences/authorisations will be applied for from April 2022 so vessel names cannot currently be specified.	

			· · ·	
		A maximum of 50 ¹		
1		vessels will be		
		permitted to		
		participate in the		
		CHART programme.		
		Any incidental		
		mortalities which		
		occur during this		
		activity will be taken		
		from the 10 tonnes		
		quota allocated to		
		this activity. All		
		obligations stated		
1		under para 44 will be		
<u> </u>		complied with.		
6	Transhipment	UK vessels are	Article 20 of retained	
	(paras 89-94)	prohibited from	Regulation 1224/2009	
		transhipping at sea.	(Commercial vessels)	
7	VMS	Commercial bycatch	Article 9 of retained	
	(paras 218-224)	UK Commercial	Regulation 1224/2009	
		fishing vessels of over		
		12m in length must		
		have an operational		
		VMS system to		
		operate in UK waters,		
		third country and/or		
		international waters.		
		international waters.		
		It is the UK's		
		intention that all		
		commercial fishing		
		vessels will be fitted		
		with VMS but a date		
		is not set for this to		
		be complete.		
		Recreational		
		tagging programme		
		Vessels will be		
		Vessels will be required to keep a		
		Vessels will be required to keep a record of their		
		Vessels will be required to keep a record of their activity for each tuna		
		Vessels will be required to keep a record of their activity for each tuna fishing day and		
		Vessels will be required to keep a record of their activity for each tuna		
		Vessels will be required to keep a record of their activity for each tuna fishing day and		
		Vessels will be required to keep a record of their activity for each tuna fishing day and submit those to the relevant fisheries		
		Vessels will be required to keep a record of their activity for each tuna fishing day and submit those to the relevant fisheries authorities or		
		Vessels will be required to keep a record of their activity for each tuna fishing day and submit those to the relevant fisheries authorities or nominated scientific		
		Vessels will be required to keep a record of their activity for each tuna fishing day and submit those to the relevant fisheries authorities or nominated scientific bodies responsible		
		Vessels will be required to keep a record of their activity for each tuna fishing day and submit those to the relevant fisheries authorities or nominated scientific bodies responsible for the CHART		
		Vessels will be required to keep a record of their activity for each tuna fishing day and submit those to the relevant fisheries authorities or nominated scientific bodies responsible for the CHART programme (e.g., in		
		Vessels will be required to keep a record of their activity for each tuna fishing day and submit those to the relevant fisheries authorities or nominated scientific bodies responsible for the CHART programme (e.g., in England the Centre		
		Vessels will be required to keep a record of their activity for each tuna fishing day and submit those to the relevant fisheries authorities or nominated scientific bodies responsible for the CHART programme (e.g., in England the Centre for Environment,		
		Vessels will be required to keep a record of their activity for each tuna fishing day and submit those to the relevant fisheries authorities or nominated scientific bodies responsible for the CHART programme (e.g., in England the Centre for Environment, Fisheries and		
		Vessels will be required to keep a record of their activity for each tuna fishing day and submit those to the relevant fisheries authorities or nominated scientific bodies responsible for the CHART programme (e.g., in England the Centre for Environment, Fisheries and Aquaculture Science		
		Vessels will be required to keep a record of their activity for each tuna fishing day and submit those to the relevant fisheries authorities or nominated scientific bodies responsible for the CHART programme (e.g., in England the Centre for Environment, Fisheries and		
		Vessels will be required to keep a record of their activity for each tuna fishing day and submit those to the relevant fisheries authorities or nominated scientific bodies responsible for the CHART programme (e.g., in England the Centre for Environment, Fisheries and Aquaculture Science		

¹ Final number to be confirmed.

		0 111	1	
8	CPC observers programme	Commercial bycatch		
	(paras 95-100)	As the UK does not		
		intend to permit any		
		directed commercial		
		fishing for EBFT in		
		2022, it does not		
		intend to deploy		
		observers in line with		
		the requirements of		
		the CPC observers		
		programme.		
		However, there is		
		utilisation of cameras		
		in some parts of the		
		UK fleet.		
		Recreational		
		Tagging programme		
		The CHART		
		programme will		
		implement an		
1		observer coverage of		
1		at least 5% of all trips		
		to ensure best		
		practice catch, tag		
		and release protocols		
		are observed.		
9	Regional observers programme	N/A – The UK		
	(paras 101-107)	currently has no		
	-	targeted EBFT		
		fishery, and no purse		
		seiners are		
		authorised to catch		
		EBFT.		
	Other requirements, such as:	Recreational	UK electronic tagging	
	tagging programme	Tagging programme	activities carried out	
	(para 44) etc.	Conventional floy	under Cefas' <i>Thunnus</i>	
	(puru ri) etc.	tagging will be	UK project will be	
			conducted in	
		undertaken in the	accordance with UK	
		CHART programme		
		by suitably trained	Home Office regulations	
		skippers. For England	by trained and licensed	
		this training will be	individuals operating	
		documented and	under an establishment	
		overseen by the	and project licence (see	
		Animal Welfare and	section 5, below).	
		Ethical Review Body		
		(AWERB) of Cefas, or		
		the equivalent bodies		
		in the UK's Devolved		
		Administrations.		
		The UK is also		
		planning to		
		undertake continued		
		scientific research to		
		improve		
		understanding of bluefin tuna		
1		L DILLETIN TUNA	1	1
1				
		movements and behaviour. This will		

be under the auspices of ICCAT GBYP; the UK will apply for RMA on that basis.	
--	--

2. Annual fishing capacity management plan (paras 16-21)

The UK does not intend to authorise any commercial fishing vessels to operate a directed fishery for EBFT in 2022.

As referenced above, it is planned to allow up to 50 recreational fishing vessels to participate in a CHART programme for Atlantic bluefin tuna in UK waters. The UK quota will be used to account for any incidental mortality associated with the CHART programme. The quota will not be allocated on a vessel-by-vessel basis but will cover the whole CHART programme.

3. Annual farming management plan (paras 12; 22-26), as applicable

N/A: the UK does not farm EBFT.

4. Monitoring, control and inspection plan

a) CPC's monitoring, control and inspection (para 12 c)

UK enforcement authorities - the MMO, Marine Scotland Compliance, the Northern Irish Sea Fisheries Inspectorate and Welsh Government's Control and Enforcement team – have inspection teams at commercial ports and carry out regulatory inspections of landings and seagoing enforcement.

Such inspection teams are based in or near to all commercial ports and carry out inspections of at least 5% of landings or transhipments into UK ports each year. Inspections are risk-based and intelligence-led, and annual target rates will be kept under review. This includes recreational and commercial activity and downstream market activity. Control activity will focus on ensuring that no unauthorised marketing takes place and that catches are fully documented. This will apply in respect of any accidental bycatch of EBFT.

Any incidental mortality associated with the CHART programme would be notified to the relevant national Fisheries Administration immediately and any dead EBFT and may be required to be brought to shore for biological sampling in support of research. It will not be permissible to offer any such fish for sale. A suite of monitoring measures would be in operation as part of the programme, including observer coverage of at least 5% and where possible video of the capture event. Mechanisms are in operation to pause, refine and if necessary close the programme in the face of incidental mortalities which may result in exceeding the allocated quota. Data from the CHART programme are to be reported within 24 hours so catches and incidental mortalities can be evaluated in near real-time.

b) Joint Scheme of International Inspection (paras 228-231)

N/A – no EBFT will be landed for sale as part of the planned CHART programme.

5. Others

The UK is planning to continue the 'Thunnus UK' bluefin tuna research programme this year, which is focussed on generating information and understanding of the residency, migrations and behaviour of bluefin tuna found in UK waters. Any tagging and sampling work under this programme will be conducted in accordance, and consistent with, ICCAT GBYP protocols and techniques, and contributes to the GBYP's research goals. Any mortality associated with this project is to be covered by RMA.

INTERSESSIONAL MEETING OF PANEL 2 – ONLINE, MARCH 2022

Tuna vessel fleet		Fishing fleet			Fishing Capacity						
Туре	Best catch rates defined by the SCRS in 2009 (t)	2008	2019	2020	2021	2022	2008	2019	2020	2021	2022
Purse seiner over 40m	70.7										
Purse seiner between 24 and 40m	49.78										
Purse seiner less than 24m	33.68										
Purse seine total fleet											
Longliner over 40m	25										
Longliner between 24 and 40m	5.68										
Longliner less than 24m	5										
Total longline fleet											
Baitboat	19.8										
Handline	5										
Trawler	10										
Trap	130										
Small coastal vessels and baitboats from the Azores, Canary Islands and Madeira	N/A										
Other (please specify)	5										
Total fleet/fishing capacity											
Quota						48.4 tonnes					
Percentage allocated to by-catch						41%	l				
Adjusted quota (if applicable)											
Allowance for sports/recreational (if applicable)						10 -tagging programme					
Under/ overcapacity						N/A					

Annex 1

Designated Ports

Brixham	England	GBBRX
Falmouth	England	GBFAL
Fleetwood	England	GBFLE
Grimsby	England	GBGSY
Harwich	England	GBHRW
Hull	England	GBHUL
Immingham	England	GBIMM
Liverpool	England	GBLIV
Lowestoft	England	GBLOW
Newlyn	England	GBNYL
North Shields	England	GBNSH
Padstow	England	GBPAD
Plymouth	England	GBPLY
Portsmouth	England	GBPME
Scarborough	England	GBSCA
Shoreham	England	GBSHO
Whitby	England	GBWTB
Whitehaven	England	GBWHV
Holyhead	Wales	GBHLY
Milford Haven	Wales	GBMLF
	Northern	
Ardglass	Ireland	GBAGL
Dangar	Northern Ireland	GBBNG
Bangor	Northern	GDDNG
Belfast	Ireland	GBBEL
	Northern	
Kilkeel	Ireland	GBKLK
Londonderry	Northern Ireland	GBLDY
Londonderry	Northern	GDLDT
Portavogie	Ireland	GBPVG
	Northern	
Warrenpoint	Ireland	GBWPT
Aberdeen	Scotland	GBABD
Buckie	Scotland	GBBUC
Campbeltown	Scotland	GBCBT
Cullivoe	Scotland	GBCUV
Eyemouth	Scotland	GBEYM
Fraserburgh	Scotland	GBFRB
Kinlochbervie	Scotland	GBKBE
Kirkwall	Scotland	GBKWL
Lerwick	Scotland	GBLER
Lochinver	Scotland	GBLOV
Mallaig	Scotland	GBMLG
Oban		

Peterhead	Scotland	GBPHD
Pittenweem	Scotland	GBPWM
Portree	Scotland	GBPRT
Scalloway	Scotland	GBSWY
Scrabster	Scotland	GBSCR
Stornoway	Scotland	GBSTO
Troon	Scotland	GBTRN
Ullapool	Scotland	GBULL
Dundee	Scotland	GBDUN
Grangemouth	Scotland	GBGRG
Greenock	Scotland	GBGRK
Invergordon	Scotland	GBIVG
Leith	Scotland	GBLEI
Methil	Scotland	GBMTH

CHINESE TAIPEI

Fishing Plan Year: 2022

1. Details of annual fishing plan for catching vessels and traps (paras 14-15)

The initial eastern Atlantic and Mediterranean bluefin tuna (E-BFT) quota allocated to Chinese Taipei in 2022 is 90 t, of which 50 t will be transferred to Korea pursuant to paragraph 5 of Rec. 21-08. Hence, the adjusted quota is 40 t.

Chinese Taipei has established regulations to prohibit its fishing vessels from engaging in any kind of E-BFT fishery since 2009, and such regulations still remain in force. As a result, no fishing vessel flagged to Chinese Taipei is permitted to catch and retain E-BFT in the ICCAT Convention area in 2022. In addition, the domestic regulations have also required fishermen to discard E-BFT bycatch, record such bycatch information on the logbook or e-logbook, and report to the Fisheries Agency of Chinese Taipei. The bycatch amount in 2021 is 0. In any event, Chinese Taipei will deduct the bycatch amount from the 40 t of adjusted quota.

It should be noted that the E-BFT quota is granted to Chinese Taipei based on its previous catch records, and thus should be deemed the historical right of Chinese Taipei. The prohibition to such a fishery is implemented on voluntary basis, and Chinese Taipei reserves the right to resume the E-BFT fishery at any time considered appropriate by the Fisheries Agency.

		Explanation of CPC	Relevant domestic	
	ICCAT requirement (per Rec. 21-08)	actions taken to	laws or regulations	Note:
		implement	(as applicable)	
1	Catch recording and reporting	1. Chinese Taipei	Article 41 of the	
	(paras 74-88)	has prohibited its	Regulations for	
		fishing vessels	Tuna Longline	
		from engaging in	Fishing Vessels	
		any kind of E-BFT	Proceeding to the	
		fishery since	Atlantic Ocean for	
		2009.	Fishing Operation.	
		2. Any bycatch of E-		
		BFT is required to		
		be immediately		
		discarded, and the		
		amount of discard		
		shall be recorded		
		on the catch		
		logbook or E-		
		logbook for submission to the		
		Fisheries Agency		
		of Chinese Taipei.		
2	Fisheries openings (paras 28-32)	Chinese Taipei has	Article 41 of the	
2	risheries openings (paras 20-52)	prohibited its fishing	Regulations for	
		vessels from engaging	Tuna Longline	
		in any kind of E-BFT	Fishing Vessels	
		fishery since 2009. No	Proceeding to the	
		fishing vessel flagged	Atlantic Ocean for	
		to Chinese Taipei is	Fishing Operation.	
		permitted to catch	<i>3 1 1 1 1 1 1 1 1 1 1</i>	
		and retain E-BFT in		
		the ICCAT Convention		
		area in 2022.		
1				

		1	· · · · · · · · · · · · · · · · · · ·
3	Minimum size (paras 33-35)	Chinese Taipei has	Not applicable.
		prohibited its fishing	
		vessels from engaging	
		in any kind of E-BFT	
		fishery since 2009.	
		Hence, this	
		requirement is not	
		applicable.	
4	By-catch (para 37, including %)	Fishermen are	Article 41 of the
		required to discard E-	Regulations for
		BFT bycatch, record	Tuna Longline
		such bycatch	Fishing Vessels
		information on the	Proceeding to the
		logbook or e-logbook,	Atlantic Ocean for
		and report to the	Fishing Operation.
		Fisheries Agency of	
		Chinese Taipei. In	
		case of by-catch, Chinese Taipei will	
1		deduct the amount	
		from the 40 t of	
		adjusted quota.	
5	Recreational and sports fisheries	Not applicable.	Not applicable.
	(paras 38-46)	Chinese Taipei does	
	(paras 55 15)	not have recreational	
		and sports fisheries in	
		the ICCAT Convention	
		Area.	
6	Transhipment (paras 89-94)	Chinese Taipei has	Not applicable.
		prohibited its fishing	
1		vessels from engaging	
		in any kind of E-BFT	
		fishery since 2009.	
		Hence, this	
		requirement is not	
_		applicable.	
7	VMS (paras 218-224)	All Chinese Taipei's	Article 33 of the
1		vessels operating in	Regulations for
1		the ICCAT Convention area are installed with	Tuna Longline Fishing Vessels
		the VMS, report	Proceeding to the
		vessels positions	Atlantic Ocean for
1		hourly, and are	Fishing Operation.
1		monitored by the	
1		Fisheries Monitoring	
		Centre.	
8	CPC observers programme	Chinese Taipei has	Not applicable.
	(paras 95-100)	prohibited its fishing	
		vessels from engaging	
		in any kind of E-BFT	
		fishery since 2009.	
		Hence, this	
		requirement is not	
		applicable.	
9	Regional observers programme	Chinese Taipei has	Not applicable.
1	(paras 101-107)	prohibited its fishing	
1		vessels from engaging	
		in any kind of E-BFT fishery since 2009.	
L	l	1311CL y 3111CE 2007.	<u> </u>

	Hence, this requirement is not applicable.		
Other requirements, such as: tagging programme (para 44) etc.	Chinese Taipei has prohibited its fishing vessels from engaging in any kind of E-BFT fishery since 2009. Hence, this requirement is not applicable.	Not applicable.	

2. Annual fishing capacity management plan (paras 16-21)

Chinese Taipei has prohibited its fishing vessels from engaging in any kind of E-BFT fishery since 2009. The attached table is filled in accordingly.

3. Annual farming management plan (paras 12; 22-26), as applicable

Not applicable.

4. Monitoring, control and inspection plan

a) CPC's monitoring, control and inspection (para 12 c)

Chinese Taipei has prohibited its fishing vessels from engaging in any kind of E-BFT fishery since 2009. In case of bycatch, fishermen are required to discard the E-BFT, record such bycatch on the logbook or e-logbook, and report to the Fisheries Agency of Chinese Taipei.

b) Joint Scheme of International Inspection (paras 228-231)

Since Chinese Taipei has prohibited its fishing vessels from engaging in any kind of E-BFT fishery, the ICCAT Scheme of Joint International Inspection is thus not applicable.

5. Others

None

Tuna vessel fleet		Fishi	ng fleet					Fis	shing Cap	acity	
Туре	Best catch rates defined by the SCRS in 2009 (t)	2008	2019	2020	2021	2022	2008	2019	2020	2021	2022
Purse seiner over 40m	70.7	0	0	0	0	0	0	0	0	0	0
Purse seiner between 24 and 40m	49.78	0	0	0	0	0	0	0	0	0	0
Purse seiner less than 24m	33.68	0	0	0	0	0	0	0	0	0	0
Purse seine total fleet		0	0	0	0	0	0	0	0	0	0
Longliner over 40m	25	0	0	0	0	0	0	0	0	0	0
Longliner between 24 and 40m	5.68	0	0	0	0	0	0	0	0	0	0
Longliner less than 24m	5	0	0	0	0	0	0	0	0	0	0
Total longline fleet		0	0	0	0	0	0	0	0	0	0
Baitboat	19.8	0	0	0	0	0	0	0	0	0	0
Handline	5	0	0	0	0	0	0	0	0	0	0
Trawler	10	0	0	0	0	0	0	0	0	0	0
Тгар	130	0	0	0	0	0	0	0	0	0	0
Small coastal vessels and baitboats from the Azores, Canary Islands and Madeira	N/A	0	0	0	0	0	0	0	0	0	0
Other (please specify)	5	0	0	0	0	0	0	0	0	0	0
Total fleet/fishing capacity		0	0	0	0	0	0	0	0	0	0
Quota		68.71	84	90	90	90					
Percentage allocated to by-catch			l								
Adjusted quota (if applicable)		68.71	34	40	40	40*					
Allowance for sports/recreational (if applicable)											
Under/ overcapacity		-68.71	-34	-40	-40	-40					

*Chinese Taipei has prohibited its fishing vessels from engaging in E-BFT fishery since 2009. In case of bycatch, fishermen are required to discard the E-BFT, record such bycatch on the logbook or e-logbook, and report to the Fisheries Agency of Chinese Taipei.

Revised proposal on growth rates observed in bluefin tuna farms in the Eastern Atlantic and the Mediterranean

(Submitted by Japan)

Explanatory note

This is a revised proposal of "PA2-606/2021" which Japan submitted to the Annual Commission meeting in November 2021. Background (Section 1) is same as the original proposal, and Section 2 and thereafter are added.

1. Background

Paragraph 28 of ICCAT Recommendation 19-04 (paragraph 27 of Rec. 21-08), which says, "Farm CPCs shall endeavor to ensure that the growth rates derived from the eBCDs are coherent with the growth rates published by the SCRS."

Japan has a serious concern on the recurring high growth rates in farmed BFT because this might be caused by the underestimation of the weight of fish caught and caged for farming purposes. In other words, there is a risk that more BFT are actually caught than reported, thereby undermining the conservation efforts by ICCAT.

In the paper submitted by Japan to the 2019 Annual meeting (PA2-607/2019), Japan identified three potential causes of this problem: i) SCRS Growth table established in 2009 does not take into account regional differences in the growth rates, ii) the current length-weight relationship recommended by the SCRS (SCRS 2016) tends to underestimate the weight of fish in some regions, and iii) the sampling bias in length measurements from stereoscopic cameras video footage.

In order to resolve these scientific and technical difficulties, Japan requested the SCRS to update the growth table and length-weight relationship and explained the possibility of introducing AI systems to analyze stereoscopic camera footage without human bias.

Though the 2009 growth table needs to be updated, it is still the only and best available information on the maximum weight gain of Atlantic bluefin tuna. Therefore, Japan monitored the growth rates of BFT to be imported to Japan using 110% of the SCRS 2009 table as a benchmark for the fish caged since 2019. When a growth rate higher than the benchmark level is observed, Japan suspended the import and engaged in a dialogue with the farming CPC until reasonable explanation for such high growth rate would be provided.

Since such ad-hock dialogue could be time consuming, Japan asked farming CPCs to provide the caging/harvesting data using an excel spreadsheet named "Growth Calculation Sheet" ("GCS", hereinafter) and update them periodically (every two weeks) so that exchanges of information can be commenced, where necessary, well before the fish products would arrive in Japan.

This cooperation with farming CPCs has been working well to enable smooth import process and we believed that it also contributed to better management of the catch and caging of BFT.

As a part of this cooperative effort, Japan analyzed the growth rates of BFT caged in 2019 and shared the result with each farming CPC. High growth rates were observed in some CPCs, and one of such CPCs explained that because bigger fishes were harvested first for economic reasons, the observed growth ratios do not necessarily represent the actual growth rates. It also explained that the growth rates in 2019 could not be comprehensively analyzed because of the huge loss of BFT caused by a storm. In those cases, Japan faced with the difficulties in its examination because Japan has no access to eBCDs destined to other markets than Japan whereas the analysis requires the whole data of the farming cage concerned.

One of farm CPCs offered scientific cooperation with Japan, including invitation of Japanese scientists to caging and harvesting operations, which was helpful for Japan to understand scientific efforts of the CPC. Since the fishes in that CPC's water were fatter than those caught in other waters, the CPC voluntarily used the length-weight conversion formula from Rodriguez Marin (i.e., RWT = 3.50801x10^-5* SFL ^ 2.88691388 ("Formula B")) in calculating the weight of the caged fish in the 2020 fishing season. Formula B gives bigger weight than Formula A, which is the standard length-weight relationship recommended by the SCRS. As Formula B gives bigger weight than Formula A at the time of caging, growth rates are supposed to be smaller than Formula A. On the condition that the CPC would use Formula B in the 2020 fishing season, Japan accepted the import of bluefin from that CPC without the case-by-case monitoring of growth rates upon import applications as a one-year arrangement in 2020.

However, in a retrospective analysis of the 2020 caging/harvesting data, remarkably high growth rates were observed even though formula B was applied. This suggested that the fish which migrate to the CPC's water are fatter than assumed or the analysis by stereoscopic cameras is biased. Japan will continue discussion with the CPC in a constructive manner.

Those experiences, however, made it clear that what Japan can do on the growth rate is limited, because Japan (and its importers) has no control on BFT to be exported to other CPCs nor on farming operation. Consistent efforts by all the importing CPCs and valid control on farmed BFT by farming CPCs using appropriate growth rates are essential to rectify the current situation.

2. Japan's proposal at the 2021 Annual meeting and consideration of other CPC's comments thereon (New Section)

Against this backdrop, at the annual Commission meeting in November 2021, Japan submitted a proposal (PA2-606/2021) that farming CPCs, which have the responsibility in managing and controlling farmed BFT, shall monitor the growth rates for each of their farms, and submit the result of the monitoring, including the reason of higher growth rates, where appropriate, to the ICCAT Secretariat for review by Panel 2.

CPCs provided comments as follows:

- adding a requirement on farming CPCs could create duplication of and potentially conflicting processes given the bilateral cooperation already underway between farming CPCs and Japan.
- development of a functionality in the e-BCD to automatically calculate growth rate of farmed fish would be useful.

Taking into account these comments, we summarized the existing and proposed framework in monitoring the growth rate as follows:

	Farming CPC	Importing CPC	ICCAT
Basic	Farm CPCs shall endeavor	Importing CPCs monitor	Discuss and decide
Role/Responsibility	to ensure that the growth	growth rates of BFTs to be	necessary action
- , - r	rates derived from the	imported in order to	where potential non-
	eBCDs are coherent with	double-check whether	compliance is
	the growth rates published	farming CPCs manage	identified.
	by the SCRS (Rec. 19-04	farming activities	lucitemed.
	para28 (Rec. 21-08	properly, thereby	
	para27))	contribute to more robust	
		and transparent	
		management and control	
		of farmed BFT.	
Current Monitoring	Farm CPCs provide		No formal/regular
Current Monitoring Framework	ľ	Japan monitors the growth rates of BFT to be	No formal/regular involvement
Framework			involvement
	their farming to Japan	imported to Japan. When	
	upon request.	significant high growth	
		rate is identified, the	
		import is suspended, and	
		Japan engages in a	
		dialogue with the farming	
		CPC until reasonable	
		explanation for such high	
		growth rate would be	
		provided.	
		Importing CDCs other	
		Importing CPCs other	
		than Japan do not	
		implement such growth	
		rate monitoring	
Short-term	Farm CPCs shall monitor	Import CPCs should	Panel 2 reviews the
proposal	the growth rates for each	monitor the growth rate	result of growth rates
	of their farms and submit	(comprehensive data	monitoring, and
	the result of the	covering not only BFT to	discuss actions,
	monitoring to Panel 2.	be imported into the CPC	where necessary.
		but also BFT exported to	
	If higher growth rates than	other CPCs shall be	
	the maximum growth rate		
	table established by the	Alternatively, importing	
	SCRS are found, the	CPCs shall be granted the	
	farming CPC shall explain	access rights to the	
	the reason. (Rec. 21-08	necessary data in eBCD	
	para 27 ter).	system).	
		If higher growth rates	
		than the maximum	
		growth rate table	
		established by the SCRS is	
		found, import CPCs	
		should report to relevant	
		farming CPC and Panel 2	
		(Rec. 21-08 para 27).	

Mid-term proposal	If higher growth rates than	ICCAT Secretariat
	the maximum growth rate	reports the observed
(A functionality in	table established by the	growth rates, as well
the e-BCD to	SCRS are found, the	as their anomalies
automatically	farming CPC should report	from the figures
calculate growth	the reason to Panel 2.	established by SCRS,
rate is developed		to Panel 2.
and anomalies from		
the growth rate		Panel 2 reviews the
established by the		result of grow rates
SCRS would be		monitoring, as well as
shown in eBCD)		explanations from
		farming CPCs, where
		appropriate, and
		discuss actions,
		where necessary.

When the growth rate table established by SCRS will be updated in 2023, it shall be applied to the above Monitoring framework.

3. Proposed text for amending Recommendation 21-08 (New)

- 27. The SCRS, on the basis of a standardized protocol to be established by the SCRS for the monitoring of recognizable individual fish, shall undertake trials to identify growth rates including in weight and size gains during the fattening period. Based on the result of the trials and other scientific information available, the SCRS shall review and update the growth table published in 2009, and the growth rates utilized for farming the fish referred to under paragraph 34 (c), and present those results to the 2023 annual meeting of the Commission. In updating the growth table, the SCRS should invite independent scientists who have appropriate expertise to review the analysis. The SCRS shall also consider the difference among geographic areas (including Atlantic and Mediterranean) in updating the table. Farm CPCs shall ensure that the scientists tasked by the SCRS for the trials can have access to and, as required by the protocol, assistance to carry out the trials.
- <u>27. bis</u> Farm CPCs shall endeavor to ensure that the growth rates derived from the eBCDs are coherent with the growth rates published by the SCRS. If significant discrepancies are found between the SCRS tables and growth rates observed, that information should be sent to the SCRS for analysis. <u>Imports CPCs shall also endeavor to monitor the growth rates and send the information of significant discrepancies to related farm CPCs and Panel 2. [For this purpose, farm CPCs shall provide all the relevant data to imports CPCs to monitor the growth rates in a comprehensive manner.]</u>
- 27. ter Farm CPCs shall monitor the growth rates for each of their farm using the information of eBCD, and submit the result of the monitoring, including the reason of higher growth rates than the maximum growth rate table established by the SCRS, where appropriate, to the ICCAT Secretariat by February 15 each year for review by Panel 2 at its intersessional meetings. A functionality within eBCD to automatically calculate growth rate shall be considered by eBCD TWG in 2023.

Attachment to Appendix 6 (New)

Procedure to monitor the growth rate and submit the result to Panel 2

1. Extract raw data by Flag CPC from eBCD system

Download necessary caging and harvesting data from eBCD system. This information is available from "Reports/Section's Raw Data/Flag's Raw Data".

2. Exporting the data to the growth calculation sheet (GCS)

GCS files should be produced for each farm, in which one sheet is used for each cage. Please see attachment for the detail on how GCS works.

3. Report to Panel 2

When the necessary information for each cage is filled, the growth rates by cages are automatically calculated and summarized in a sheet named "Summary List", in which the calculated growth rates are compared to the benchmark growth rates based on the SCRS table. Farm CPCs should submit the Summary list to the ICCAT Secretariat for review and discussion by Panel 2.

4. Monitoring the high growth rate

If higher growth rates than the maximum growth rate table established by the SCRS would be found in a cage in which all caged fishes has been harvested, Farm CPC shall report the expected reason of them to Panel 2.

Template proposal to report random controls Paragraph 214 of Rec. 21-08 (Submitted by EU)

1. Benchmark: Percentage of fish controlled

Farm name	ICCAT Register No.	Total No. of cages after completion of caging operations	No. of cages controlled <u>(1)</u>	Percentage of cages controlled

2. Results random controls

Farm name	Date of the control	No. of the controlled cage	<u>eBCD(s) concerned</u>	Expected number of individuals ⁽²⁾	No. of individuals verified	Difference (No. of individuals)	Difference (%) ⁽³⁾	Follow up/ Actions taken (4)

¹ The number of random controls shall cover at least 10% of the number of cages in each farm after completion of caging operations, always involving at least one control per farm, and rounded up where needed.

² Caged pieces – mortalities (in farm) – harvested pieces

³ [(expected number of individuals – number individual verified) / expected number of individuals] * 100

⁴ In case of detected discrepancies


Specifications for ICCAT Seals (ICCAT Secretariat)

Annex 14 of the *Recommendation by ICCAT amending the Recommendation 19-04 establishing a multi-annual management plan for bluefin tuna in the eastern Atlantic and the Mediterranean* (Rec. 21-08) requires that, prior to their deployment on a purse seine vessel, a trap, or a towing vessel, the provider responsible for the ROP and national competent authorities shall provide a minimum of 25 ICCAT seals to each ICCAT regional [and national observers] under their responsibility and maintain a record of the seals provided and used.

Notwithstanding, at present "ICCAT seals" do not exist, nor does the Recommendation give any specifications or guidance on these. The Secretariat will work with the consortium on availability and design, but request guidance from Panel 2 on the following, presuming that the seals can be designed to order.

As discussed by Panel 2, the Secretariat understands that ICCAT seals should be provided by the consortium to Regional Observers only with the following specifications.

Colour? Yellow Content? ICCAT logo. ICCAT/CICTA/CICAA and number AT000000X Standard size?



Possible example of content:

ICCAT/CICTA/CICAA BFT SEAL No. AT000000X



The seals should be tamper-proof and if possible, laser printed to avoid corrosion.

Responses to requests for clarification on provisions of Rec. 21-08

Торіс	Clarification sought	Panel 2 response	
	Rec. 19-04, Para. 34 and Rec. 21-08, Para 33 requires CPCs take the necessary measures to prohibit catching, retaining on board, transhipping, transferring, landing, transporting, storing, selling, displaying or offering for sale bluefin tuna weighing less than 30 kg or with fork length of less than 115 cm.	The derogations apply in both instances for Regional Observers. I undersized fish are found at th time of harvest, then the observe should sign the eBCD, but may issu a PNC to alert authorities.	
Minimum size	Our understanding is that observers shall not sign eBCDs following harvest if any of the tuna within the eBCD include tuna are less that 30kg or 115cm fork length, indicating the reason for not doing so in the same eBCD. Is this correct?		
	Do these derogations apply also to harvest or only to point of capture? If undersized fish are harvested at farms, should observers sign the eBCD?		
Recording requirements of bycatch / Annex 2	Rec. 19-04, Para 63 and 65 / Annex 2 and Rec. 21-08, Para 74 and 76 / Annex 2 do not explicitly require that bycatch is recorded but does require logbook includes the record of catches including FAO code. The consortium also wishes to note that several electronic logbooks do not allow entry of bycatch species.	Yes, bycatch should be recorded whether retained or discarded. If no space in electronic logbook this should be included on a separate sheet.	
	Is the consortium correct in assuming that bycatch should be recorded in the logbook?		
ICCAT Regional Observer Programme	Rec. 21-08 Paragraphs 101-107, Para 187 and Annex 6 - no longer explicitly state that observers shall sign the eBCD following harvest operations.	Observers should continue to sign the eBCD.	
	Noting that Rec. 18-13 has not been amended and the section for observer signature in section 6 and 7 of the eBCD remain, does signing the eBCD following harvest remain an ROP role with Rec. 21- 08, or is this to be supplanted by verification and validation of the processing and harvesting declarations?		
ICCAT Regional Observer Programme	Rec. 19-04, Para 84 and Rec. 21-08, Para 104 states that one ROP observer shall be assigned to each farm for the whole period of caging operations except for situations of force majeure.	The observer can be shared as long as it is within a single farm.	

Topic	Clarification sought	Panel 2 response
	Can the consortium have clarification on	
	the definition of an individual farm as there continue to be examples of separate farms	
	within the ICCAT record sharing one	
	observer for caging operations?	
	Rec. 19-04, Para 112 requires a prior	Separate or voluntary transfer do
	transfer notification to be sent before the	need prior notification, but not
	start of a transfer operation including	control transfers.
Prior transfer	voluntary.	
notification and	However, voluntary and control transfers	
transfer	in line with 116 do not require a new	
authorization	transfer authorization.	
	Can we confirm that a prior transfer notification needs to be sent for each	
	separate transfer, voluntary transfer and	
	control transfer?	
	In line with Rec. 19-04, Para 88 and Rec.	Recording is only required for
	21-08, Para 118, when a transfer	transport and farming cage, but not
	operation is not authorised, tuna is to be released into the sea in accordance with	release from PS, but observer should observe all releases
	Annex 10. Rec. 21-08, Annex 6 (XXI) also	including those from PS.
	requires releases to be in accordance with	
	Annex 10.	
	However, Rec. 19-04, Annex 10 states: The	
	release of bluefin tuna from farming cages	
	into the sea shall be recorded by video	
	camera and observed by an ICCAT regional	
	observer, who shall draft and submit a	
	report together with the video records to the Secretariat.	
Release from purse seiner / Annex 10		
Senier / Minex 10	While Rec. 21-08, Annex 10 states: The	
	release of bluefin tuna from transport or farm cages into the sea shall be recorded	
	by control camera. All release operations	
	into the sea shall be observed by an ICCAT	
	regional observer.	
	As such there is no explicit protocol for	
	release from the purse seine net.	
	In the case transfer is not authorised and	
	tuna are to be released from the net, should be the release from the purse seine	
	net be videoed as well as monitored by the	
	observer?	
	Based on clarifications from Panel 2	Yes, the understanding of the
Monitoring of	intersessional meeting in March 2021, situations such as no transfer	consortium is correct.
Monitoring of transfer operations	situations such as no transfer authorisation shown at the beginning of	
by video camera	video, non-continuous video record, time	
	and date not displayed, are to be	
Voluntary / control	considered as of insufficient clarity or	
transfers	quality to make estimates and, therefore a	
	voluntary transfer may be carried out by the operator.	

Торіс	Clarification sought	Panel 2 response
	Can we confirm this is correct?	
Voluntary / control transfers	Based on clarifications from Panel 2 intersessional meeting in March 2021, the consortium understands that only the final transfer of any series of original, voluntary and control transfers is required to be recorded in the ITD. Furthermore, the template of the ITD in of both Rec. 19-04 and 21-08, Annex 4 does not include sections where voluntary and/or control transfers may be included and identified as such.	Yes, the understanding of the consortium is correct.
	Can we confirm that there is no requirement to record prior unsuccessful transfers, voluntary transfers and control transfers and only the final definitive transfer is required to be recorded in the ITD section 2 First transfer information?	
Voluntary / control transfers	Rec. 21-08, Para 125 states that if the video footage does not meet the minimum standards, the operator may conduct voluntary transfer(s). The consortium notes that this is different to voluntary transfer guidance in Rec. 19-04 which specifically states in Para 92 that states that the donor operator may carry out "a" voluntary control transfer (i.e., singular) after which if no satisfactory results are produced, the CPC authorities shall order a control transfer. In line with Rec. 21-08, does this mean that the donor operator may carry out as many voluntary transfers as it wishes or is this limited to one voluntary transfer per each control operation? Can the consortium also have confirmation on how observers are to determine if the transfer is a voluntary of control transfer (or indeed if this is necessary)?	 Yes, the operator may repeat voluntary transfers until satisfactory results are obtained. The observers should be able to distinguish the types of transfers by checking who decided to do that: If it is the CPC, it is a control transfer. If it is the operator, it is a voluntary transfer.
Voluntary / control transfers	Rec. 21-08, Para 127 requires that "the separation of the transport cage from a purse seine, a trap, or a farm cage shall not occur before the ICCAT regional observer on board the purse seine, or present on the farm or trap, has carried out its tasks". Are we correct to assume that until the observer has signed (or not signed and entered the corresponding PNC code) the ITD, the observers' tasks are not complete and the transport cage must remain next to the purse seine vessel, farm or trap?	Yes, the transport cage must remain within a visible distance.

Торіс	Clarification sought	Panel 2 response
	Rec. 21-08, Para 127 requires that "the separation of the transport cage from a purse seine, a trap, or a farm cage shall not occur before the ICCAT regional observer on board the purse seine, or present on the farm or trap, has carried out its tasks".	Yes, the understanding of the consortium is correct.
Voluntary / control transfers	The consortium also note that realities of transfers mean nets will be disconnected and hauled in following a transfer. Can the consortium obtain clarification on what is to be defined as separation from the transport cage?	
	The consortium suggests that if the purse seine vessels remain alongside the transport cage and within sight, this fulfils requirements of Para 127 and is not separated.	
	Rec. 21-08, Para 128 states that if after the voluntary transfer the video still does not allow an estimation, the competent authority may seal the transport cage to carry out a control transfer at a determined place and time.	Yes, on the first question, the understanding of the consortium is correct, the observer does not need to monitor the control transfer but should observer the sealing of the cage, after which his task is complete. Regarding the second
Voluntary / control transfers	Are we correct to assume that in such a case, the observer onboard the purse seiner will not monitor this control transfer and the observer's tasks with respect to this transfer are complete? Instead, this will be monitored by a regional observer deployed at the destination farm in line with Rec. 21-08, Para 129?	question, the answer is no, as such monitoring may be done by CPC authority, but the regional observer shall monitor it if the competent authority cannot be present at the control transfer.
Rec. 21-08, Annex 4: ITD	Will the ITD template outlined in Rec. 21- 08 Annex 4 be used throughout the season, considering that Rec. 21-08 comes into force on 17 of June.	It is up to each CPC to use whichever format they choose until such time as Rec. 21-08 enters into force.
Annex 8: Caging authorization	Rec. 19-04 and Rec. 21-08, Annex 8 requires the caging authorization to be shown at the beginning and/or end of the caging video. Unlike the transfer authorization no specific format for caging authorization is established. Our understanding is that the authorization is a means to uniquely identify the video record. As such, can a	No, one authorisation for each caging operation is required
Annex 8: Recording caging	Rec. 21-08, Para 162 states that need to comply with point 1d of Annex 8. Rec. 21-08, Para 165 states that	No, if the opening and closing of the case door is not shown, the stereo video record cannot be used.
operation	stereoscopical camera footage (and conventional) shall be made available to the observer.	

Торіс	Clarification sought	Panel 2 response
	In the case that the only compliant video record available is the stereoscopical video record, is the observer able to use this record to estimate number of tuna caged if the opening and closing of the cage door is not shown?	
Recording caging operation	 Rec. 21-08, Para 165 requires that access to stereoscopical and conventional camera videos are provided to the ROP. Does this indicate that the ROP may be required to estimate weight of tuna caged using stereoscopical footage? The consortium is willing to engage in this but note that this will require additional 	No, this is not required. The observer is required to estimate the number only.
Annex 11: Fish that die during caging	training and access to software. Rec. 21-08, Para 167 and Annex 11 require that fish that die during caging operations shall be reported in the relevant field in section 6 of the eBCD. However, section 6 does not have a relevant field for reporting dead fish, only live fish caged. Where will dead fish following caging be recorded in the eBCD?	The eBCD system needs to be revised to record this information, but the comment box can be used meanwhile until such time the system is updated. This issue should be referred to the eBCD Working Group.
Annex 6: Harvesting	ROP are required, in line with Rec. 21-08, Annex 6, to verify harvesting authorisation. Can the consortium have clarification on what information the harvest authorisation this should contain and what format it should be in? Should it contain all the information outlined in Rec. 21-08, Para 188?	The authorisation should contain the information in para 188, but this is not clearly specified. Observers should take the word of the farm operator that the authorisation is valid.
Harvesting authorisation	In line with Rec. 21-08, any harvest is subject to an authorisation. Is a new harvesting authorisation required for each harvest operation? If so, can the consortium have clarification on what constitutes an individual harvesting operation and therefore subject to a specific harvest authorisation?	The authorisation can cover more than one operation if indicated in the authorisation issued. If no period specified, observer may need to check with the authorities.
Harvesting authorisation	In line with Rec. 21-08, any harvest is subject to an authorisation. If the observer has no evidence of a harvest authorisation being issued, should they not sign the eBCD and/or harvest declaration?	The understanding of the consortium is correct, the observers should not sign in this case.

Торіс	Clarification sought	Panel 2 response
	Rec. 21-08, Paras 192 and 193 and Annex 6 requires validation of the harvest / processing declaration by the ROP.	Observers should not sign if they do not agree with the information contained and should issue a PNC if appropriate.
Processing and harvesting declaration	Are there any circumstances, as is the case with the eBCD, when the ROP would not validate the harvest / processing declaration, for example if not in agreement with the information contained, or undersized fish are included?	
Annex 8: Release operations	Rec. 21-08, Annex 8 establishes minimum standards for video recordings for transfer, caging and/or release operations. Annex 10 only explicitly requires that release of bluefin tuna from transport or farm cages be recorded by camera. As such, can the consortium assume that releases from the purse seine net do not have to comply with Annex 8 minimum requirements?	There is no recording required so Annex 8 would not apply.
Annex 10: ICCAT Release Report	Rec. 21-08, Annex 10 requires that a release report shall be completed for each release operation by the donor or farm operator. The release report template includes catching vessel as possibly carrying out the release. Is a release report required to be produced	Yes, a release report is required for each release, including those from purse seiners.
Annex 10: ICCAT Release Report	following releases from purse seine nets? Rec. 21-08, Annex 10 requires that the ICCAT ROP validate the information in the release report. Noting that there is no section whereby the ICCAT ROP may indicate the reasons for not signing, are there instances when a ROP may not sign a release report?	The Regional Observer should not sign if they do not agree with the content. The reason for not signing may be indicated in the box allocated for observer signature
Annex 10: Farm releases	Release operations from farms must be carried out, in line with Rec. 21-08, Para 9 of Annex 10, within 3 months of the last caging operation of the fish concerned. Can the consortium regard the date listed in the corresponding eBCD(s) for the caging, section 6, be the corresponding date of last operation for the fish concerned?	Yes, the understanding of the consortium is correct.
Annex 11: Treatment of dead fish during first transfer	There is some inconsistent interpretation of treatment of dead fish following first transfer. In some cases, section 3 of the eBCD includes all fish sold to the trader (which occurs prior to the transfer). As such, this number also includes the dead fish that may eventually occur following the transfer. However, Annex 11 of both Rec. 19-04 and Rec. 21-08 state that the	Although the provision only pertains to live fish, the inclusion of dead fish in this section would not be sufficient in itself to warrant issuing a PNC.

Topic	Clarification sought	Panel 2 response
	totals from section 3 and 4 are equal to the total of section 2, while the number of bluefin tuna transferred live as reported in the ITD must equal section 3. Can the consortium obtain clarification that if dead fish are included in the figure for section 3 that this is a PNC?	
Rec. 21-08, Annex 12: ICCAT Caging declaration	In line with definitions of Rec. 21-08, cagings mean any relocation from transport cage or trap to the farm. However, the caging declaration template does not include a section to include a trap in the case the caging is directly from the trap to the farm cage. Can the consortium have confirmation on how trap details shall be recorded in the caging declaration?	In the case the caging of fish coming from a trap is carried out without the use of a towing vessel (directly from the trap to the farm cage), in the caging declaration template the field "Towing vessel name" could be manually replaced by "Trap name".
Rec. 21-08, Annex 14 Para. 128: Sealing operations	Can the consortium confirm that only those cages whereby the competent authority requires a control transfer to be carried out at a determined place and time require a seal to be placed in accordance with Annex 14?	Yes, the understanding of the consortium is correct
Rec. 21-08, Annex 14: Sealing operations	In line with Annex 14, the consortium is required to provide a minimum of 25 ICCAT seals to each ROP prior to their deployment. Can the consortium obtain clarification on how these seals are to be delivered to the consortium for later delivery to the ROPs? The consortium would like to suggest that these seals are delivered to catching vessels by the respective CPC authorities, with a list of these seals provided to the consortium. Upon embarkation the observer takes possession of these seals, corroborating that their identification matches the list provided.	No, as discussed by Panel 2, the consortium is to source the seals and deliver them with equipment to Regional Observers. The cost of these will be charged to the owners/operators as part of the ROP fees.
Transitional period for sealing cages	Can the consortium obtain an early indication of which fleets / CPCs are likely to implement sealing of bluefin cages for the 2022 fishing season?	Please refer to the information contained in the individual fishing plans. Turkey indicated that they will be implementing this provision on a trial basis.

Appendix 10

Updated algorithms for estimating bluefin tuna weight at catch for fish destined for farming operations

(Submitted by the ICCAT Secretariat)

Introduction

Length-weight relationships have several diverse applications, namely to fish biology, physiology, ecology, stock assessment and conversion from numbers to biomass estimates. In biological studies, weight-length relationships enable following seasonal variations in fish growth (Santos *et al.* 2002, Freon, 1979, Jones *et al.*, 1999, Richter *et al.*, 2000). In the case of Atlantic bluefin tuna, a comprehensive analysis of the wild fish size and weight measurements was conducted by Rodriguez-Marin *et al.* (2016), based on the collection of data from different fisheries, gears, and covering a wide spatial-temporal distribution. This research provided the SCRS with a set of size, weight, and size-weight conversion functions for both East and West bluefin tuna stocks (Rodriguez-Marin *et al.* 2016). In 2016 and 2017, the SCRS reviewed and adopted the Deguara *et al.* (2017) and Katavic *et al.* (2018) conversion functions (length to weight) to be used in stereoscopic-camera systems that allow size measurements of bluefin tuna during farming operations and for the estimation of the total weight at catch for fish destined for farming operations in the Mediterranean Sea and Adriatic, respectively.

In 2018 the Commission requested an update to the expected growth rates for farmed bluefin tuna provided by the SCRS in 2010. Due to the logistics of farming operations, the estimation of the initial weight of fish caught destined to farming from size measurements normally taken by stereoscopic camera systems is required. These weight estimates use current SCRS adopted weight-at-size relationships (Rodriguez-Marin *et al.,* 2016; Deguara *et al.,* 2017; Katavic *et al.,* 2018). However, significant differences in fish weight at caging have been noted when compared to the predicted weights from the latter algorithms in specific seasons and geographical areas. These are attributed to the changes in the fish condition throughout the year.

Updated algoritms

Therefore, in 2021 the SCRS revised the length-weight relationships in use for estimating the catch weight for bluefin tuna destined farming for two eastern Atlantic areas (Atlantic coast of Morocco and southern Portuguese coasts), for which there were new data/studies, and concluded:

- 1. *Morocco Atlantic coast* The equation by Rodriguez-Marin *et al.* (2016) provided the best fit to the Moroccan Atlantic catch transferred to cages during the May-June period.
- 2. Southern Portuguese coast (Algarve) The commonly used Rodriguez-Marin *et al.* (2016) and Deguara *et al.* (2017) equations overestimate the weight at caging. Instead, the new equation by Lino *et al.* (2021) provides more accurate estimations of weight for fish caught off the southern Portuguese coast during the exit migration (June August period) from the Mediterranean Sea to the Atlantic Ocean. However, for fish caught in April-May, when moving into the spawning grounds in the Mediterranean Sea, the observed weights were within the expected confidence bounds of the predicted equation by Rodriguez-Marin *et al.* (2016) for these months.

Accordingly, the estimation of the weight of the eastern Atlantic and Mediterranean bluefin catch that will go to farming operations should be done using the individual length measurements at caging operations, the length-weight equation $RWT = \alpha * SFL^{\beta}$ and the specific alpha (α) and beta (β) parameters for the following areas and time/period of the catch operation:

Area of catch	Time/ period of catch	Alpha	Beta	Reference
Adriatic Sea	May-July	3.77278E-05	2.86308	Katavic <i>et al.</i> (2018)
Mediterranean Sea	May-June	2.8684E-05	2.9076	Deguara <i>et al.</i> (2017)
Morocco Atlantic	Мау	3.50801E-05	2.886913883	Rodriguez-Marin <i>et al.</i>
coast	June	3.50801E-05	2.883091788	(2016)
	April	3.50801E-05	2.879610235	Rodriguez-Marin <i>et al.</i>
Portuguese coast	May	3.50801E-05	2.886913883	(2016)
	June-August	6.1160E-05	2.7494	Lino <i>et al.</i> (2021)

where, RWT corresponds to the total weight (in kg) and SFL the Straight Fork Length (in cm).

References

- Deguara S., Gordoa A., Cort J.L., Zarrad R., Abbid N., Lino P., Karakulak S., *et al.* 2017. Determination of a length-weight equation applicable to Atlantic bluefin tuna during the purse seine fishing season in the Mediterranean. *Col. Vol. Sci. Pap. ICCAT*, 73(7): 2324-2332.
- Freon P. 1979. Relations taille-poids, facteurs de condition et indices de maturité sexuelle: rappels bibliographiques, interpretations, remarques et applications. *Doc. Sci. Cent. Rech. Oceanogr. Dakar Thiaroye ORSTOM*, 68: 144-171.
- Jones R.E., Petrell R.J., Pauly D. 1999. Using modified length-weight relationships to assess the condition of fish. *Aquacult. Eng.*, 20: 261-276.
- Katavic I., Grubisic L., Mihanovic M., Petrina Abreu I., Talijancic I., Bubic T.S., Zuzul I. 2018. Length-weight relationships applicable to bluefin tuna juveniles (*Thunnus thynnus*) caught for farming purposes during the purse seine fishing season in the Adriatic. *Col. Vol. Sci. Pap. ICCAT*, 74 (6): 3515-3522.
- Lino P.G., Ortiz M., Morikawa H., Santos M.N. 2021. Review of the size and weight data of eastern bluefin tuna (*Thunnus thynnus*) from Portugal trap/farm. *Col. Vol. Sci. Pap. ICCAT*, 78 (3): 1024-1035.
- Richter H.C., Luckstadt C., Focken U., Becker K. 2000. An improved procedure to assess fish condition on the basis of length-weight relationships. *Arch. Fish. Mar. Res.*, 48: 255-264.
- Rodriguez-Marin E., Ortiz M., Ortiz de Urbina J.M., Quelle P., Walter J., Abid N., *et al.* 2016. Atlantic bluefin tuna (*Thunnus thynnus*) biometrics and condition. PLoS ONE 10(10): e0141478. pmid:26505476.
- Santos M.N., Gaspar M.B., Vasconcelos P., Monteiro C.C. 2002. Weight–length relationships for 50 selected fish species of the Algarve coast (southern Portugal). *Fisheries research*, 59 (1-2): 289-295.

Addendum 1 to Appendix 10

Reporting of information on growth rate algorithms and random controls

In order to complete the information on what algorithms are used by the CPCs farms to estimate the weight at catch of the bluefin tuna destined to farming operations, e.g. 1st caging, it is proposed to update the current M:BFT04 Bluefin tuna Reporting requirement for the Commission "Bluefin tuna caging report"(<u>CP09-FarmCagDc</u>) by adding columns (see below) where the information on the stereo camera system software and size weight function(s) are specified for each caging activity. This updated eform will allow farms to specify for each group of fish the appropriate size-weight function according to the geographical area and time of capture.

Only in 1st caging								
Stereo Camera System Size-weight function								
Manufacture	Software	Version	Reference Alpha Be					
Column35	Column36	Column37	Column38	Column39	Column40			

In addition, and noting the requirements of paragraph 214 of Rec. 21-08, the results of the random controls shall be communicated to the ICCAT Secretariat before the start of the new purse seine fishing season applicable to each CPC in accordance with paragraph 28, for transmission to the Compliance Committee. The Secretariat has included, under event, two additional options "RandomIn" and "RandomOut", in order to report on the figures resulting from these Random Controls. Notwithstanding, an explanatory document(s) should also be submitted summarizing the results and any differences found and for onward submission to the Compliance Committee.



The entries will be similar to the reporting of normal intra-farm transfers but will be distinguished in this way to be able to later calculate the number of controls carried out in an effort to determine if the minimum percentage, as stipulated by paragraph 208 of Rec. 21-08 is being met. The revised CP09 form being proposed is available on the ICCAT website.

Appendix 11

Atlantic Bluefin Tuna MSE - Background & Structure

Executive Summary

This document describes core concepts of the Atlantic bluefin tuna management strategy evaluation (MSE). The intention is to provide sufficient knowledge about the structure of the MSE to facilitate understanding and discussion among scientists, fishery managers and other stakeholders in the lead up to scheduled adoption of a management procedure (MP) in November 2022.

Background

The SCRS's Bluefin Tuna Species Group has been developing a management strategy evaluation (MSE) framework for Atlantic bluefin tuna (BFT) since 2014 with support from the Atlantic-Wide Research Programme for Bluefin Tuna (GBYP). In 2015, the Commission called for adoption of a management procedure (MP) based on the MSE (Rec. 15-07), and preliminary work was first presented to the Commission in 2016. Since then, an MSE expert has been contracted to develop and coordinate the MSE. There have been multiple meetings in which the SCRS interacted with the Commission on MSE, and this included apprising the Commission of progress for the purpose of soliciting feedback. The Commission adopted conceptual management objectives for BFT in 2018 (Res. 18-03) to help guide MSE development. The MSE work is on track for ICCAT to adopt an MP in 2022, in accordance with the Commission's MSE workplan. Further discussion on the need for and rationale behind MSE is provided in **Addendum A to Appendix 11**.

MSE Overview

Mixing of East and West Stocks

The Atlantic bluefin tuna MSE framework assumes that there are two genetically distinct *stocks* (western and eastern) that migrate and mix throughout the North Atlantic. The 45°W management boundary is used to divide the East and West *management areas*, but unlike the current stock assessment, the MSE takes account of the reality that bluefin from the eastern stock migrate into the West management area, and *vice versa*. Only western fish are assumed to be found in the Gulf of Mexico, and only eastern fish are assumed to be found in the Mediterranean Sea, but stock mixing takes place in the other 5 spatial strata, with stock composition varying by calendar quarter and age class (i.e., 1-4, 5-8, and 9+ year olds). Stock movements are projected based on data from electronic tagging, as well as genetic and otolith analyses (GBYP-supported research). Importantly, conservation targets are (appropriately) by *stock*, not by *area*.

Indices of Abundance

Data from 26 different indices, both fishery dependent and independent, are used to condition the MSE. The MSE's historical period is from 1965 through to 2019 (with an additional data-poor historical period of 1864-1965), and analysis of projections focuses on the next 30 years. The MSE computer code was independently reviewed in 2021, and no substantive problems were found.

Operating Models

Each operating model (OM) in the MSE represents a plausible scenario/a potential truth for the dynamics of the stocks and the fishery. The BFT MSE includes 48 main operating models (i.e., the "reference set or grid of OMs") based on four major sources of uncertainty:

- 1. Recruitment: the number of age 1 fish; reflects stock productivity over time (3 options)¹
- 2. Spawning fraction/Natural mortality: the percent of individuals who reproduce/die of natural causes at a given age (2 options)
- 3. Scale: Rough abundances of fish in the West and East management areas (4 options)
- 4. Length composition weighting: a gauge of the confidence in the size data (2 options)

The 48 OMs allow for all combinations of these options (3x2x4x2=48). The relative plausibility of each assumption has been ranked by the SCRS according to a schema, referred to as "weighting," so that the results reflect more importance given to the more plausible OMs. The recruitment and scale options have been weighted based upon expert opinion, and the other two uncertainties are weighted equally. There are 44 additional "robustness" OMs to evaluate less likely but still possible scenarios, similar to more extreme "sensitivity runs" in a stock assessment.

Management Objectives

Based in part on suggestions from the March 2019 Panel 2 intersessional meeting, the BFT MSE includes seven key performance statistics as an initial benchmark for evaluation of the Commission's selected management objectives (see **Addendum B to Appendix 11**). Additional performance statistics are being evaluated to provide supplemental information, and full results are available elsewhere.

Management Procedure in Practice

Figure 1 illustrates how a management procedure will work. Two years of index data will be used to calculate the TACs for both the eastern and western areas for the subsequent 2-year period. In brief, as the population grows, the indices will increase, and the TACs will then increase. Similarly, if the population decreases, the indices will decrease, and the TACs will then decrease. Depending on the MP adopted, TAC changes could be limited by maximum or minimum TACs, or stability clauses restricting the percent change in TAC from one management cycle to the next.

Other Resources

Atlantic Bluefin Tuna MSE splash page, including interactive Shiny App (English only)

Harveststrategies.org MSE outreach materials (multiple languages)

Key terminology used in this document is available as **Addendum C to Appendix 11**.

¹ The first two recruitment scenarios in the OMs mimic the still unresolved debate between the low and high recruitment scenarios for the west Atlantic bluefin assessment. For the first of these two scenarios, the western stock switches from a high to a low productivity regime in the mid-1970s, while the eastern stock switches in the opposite direction in the mid-1980s. For the second recruitment scenario, there is no regime shift for either stock (this corresponds to the high recruitment scenario for the west Atlantic bluefin assessment). The third recruitment scenario in the OMs is identical to the first historically, but sees a reversal of the earlier regime shifts in the near future. The three options are weighted 40/40/20%.

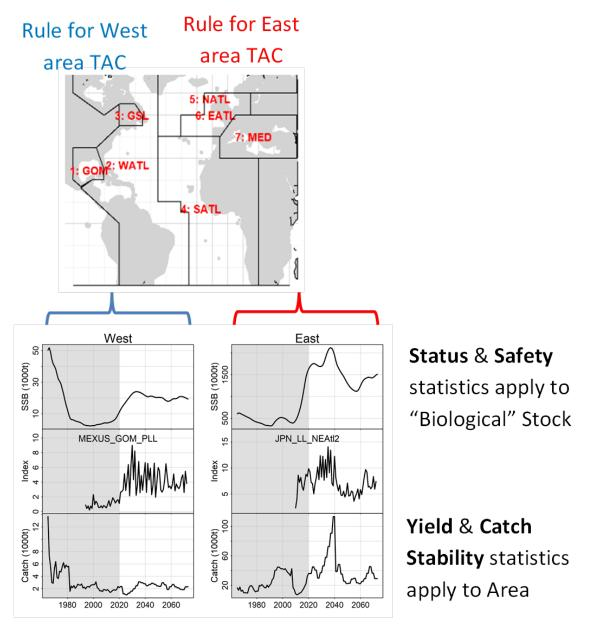


Figure 1. Illustration of how a management procedure would operate. Any CMP would consist of two catch rules, one for each area. The top panel shows the 7 geographic strata used in the MSE. Strata 1-3 are part of the western management area, and strata 4-7 are part of the eastern management area. The time series plots in the bottom panel show the historical period starting in 1965 and projections through 2073 for the West (left) and East (right). The top time series shows spawning stock biomass (SSB), the middle shows the values for one index used in the catch rule (Mexico-US Gulf of Mexico longline index for the West and Japanese longline index for the East, in this example), and the bottom shows the total allowable catch. Values are for one potential outcome from one example CMP, and based on one operating model. In essence, any increase or decrease in the SSB leads to an increase or decrease, respectively, in the abundance index, which in turn modifies the TAC to similarly increase or decrease, based on the CMP. This is why the three time-series have roughly similar, but slightly offset, trends. Note that performance statistics related to status and safety are reported by biological stock, whereas statistics related to yield magnitude and stability apply to management area.

Addendum A to Appendix 11

Motivation for and advantages of MSE

The move towards Management Strategy Evaluation (MSE) as the basis for managing fisheries had its origins in the "Precautionary Principle" enunciated at UNCED in Rio de Janeiro in 1992. The 1995 FAO Technical Consultation on the Precautionary Approach (PA) to Capture Fisheries, held in Lysekil, effectively endorsed the MSE approach (as developed shortly before then in Australia and in the Scientific Committee of the IWC) as the way for fisheries management to take the PA into account. Decision rules for setting catch limits needed to be adopted, where these had been shown through using simulation testing to be very likely to avoid undesirable outcomes.

A meeting of all the tuna RFMOs (i.e., Kobe III) in 2011 decided on a general move towards this approach for setting catch limits. This was reconfirmed by ICCAT for eight priority stocks, including the two stocks of Atlantic bluefin tuna, in 2015 (Rec. 15-07), both to follow the Kobe III agreement and as a way to implement ICCAT's principles of decision making practically (Rec. 11-13).

A further motivation for moving away from the conventional "best assessment" approach to setting catch limits was to be able to introduce greater stability into fisheries management decisions in the interests of the industry. The often-poor precision of fisheries assessments, clearly evidenced by the differences between the 2020 and 2021 WBFT assessments, and changes made over time to attempt to improve the associated methodology, frequently leads to catch limit recommendations that can be highly variable from year to year. MSE allows this to be avoided by providing a basis that allows limits to be set on the extent of this variability without placing the resource at undue risk. MSE can also be used to evaluate - and account for - the main sources of uncertainty in both biological and fishery dynamics, as well as natural variability. Critically, in the case of Atlantic bluefin tuna, the MSE accounts for mixing between two distinct stocks, an influential complexity that the current stock assessment has been unable to address. Furthermore, time spent by scientists attempting to explain changes in models from one year to the next and in perennial negotiations over minor changes to catch limit recommendations (which will have only very limited impact on the resource) can be put to better use.

Responsible fisheries management requires an appropriate choice between maximising the catches to be achieved in the longer term, while at the same time avoiding serious risk of the stock unintentionally resulting in the stock being reduced to a dangerously low level. MSE provides the basis to quantify the trade-offs involved and make them clearly understood by decision makers. It also allows for more holistic consideration of socioeconomic objectives. Importantly, MSE provides a structured feedback approach to incorporating new index information, with the progress of time.

Addendum B to Appendix 11

Management objectives (from Res. 18-03), 2019 guidance from Panel 2 on how to operationalize the management objectives and the proposed corresponding performance statistics

Management Objectives (Res. 18-03)	Guidance from PA2 (2019)	Corresponding Performance Statistics
The stock should have a greater than [_]% probability of occurring in the green quadrant of the Kobe matrix	"There should be a 60% or greater probability of being in the green zone of the Kobe plot. The SCRS will present results of the simulation in plots with a trajectory so that managers can evaluate the status of the stock (F relative to FMSY and B relative to BMSY) at intermediate points between zero and 30 years, and at the end of the 30-year	AvgBr – Average Br [i.e., biomass ratio, or spawning stock biomass (SSB) relative to dynamic SSB _{MSY} ¹] over projection years 11-30 Br30 – Br after 30 years OFT – Overfished Trend, SSB trend if Br30<1.
There should be a less than [_]% probability of the stock falling below B _{LIM} (to be defined)	 "There should be no more than a 15% chance of the stock falling below B_{LIM} at any point during the 30-year evaluation period. A definition of B_{LIM} should be recommended by SCRS." 	LD – Lowest depletion (i.e., SSB relative to dynamic SSB _{MSY}) over 30- year projection period
Maximize overall catch levels	"Evaluate outcomes related to maximizing mean catch levels with respect to each management area over the short, medium, and long- term."	AvC10 – Median catches (t) over first 10 years AvC30 – Median catches (t) over 30 years
Any increase or decrease in TAC between management periods should be less than [_]%	"Evaluate outcomes of 20%, 30%, and 40% as well as no limitation on the change in TAC between management periods."	VarC –Variation in catches (%) between management cycles

 1 Dynamic SSB_{MSY} is a set fraction of dynamic SSB₀, which is the spawning stock biomass that would occur in the absence of fishing, historically and in the future. The value can change over time since it is based on current recruitment levels, which typically fluctuate.

Addendum C to Appendix 11

Key terminology used in this document

AvC10: Average catch years 1-10, measures short term yield.

AvC30: Average catch years 1-30, measures long term yield.

Br30: Spawning biomass relative to dynamic SSB_{MSY} in projection year 30.

Limit reference point (LRP): A benchmark for an indicator that defines an undesirable biological state of the stock such as the B_{LIM} or the biomass limit which is undesirable to be below. To keep the stock safe, the probability of violating an LRP should be very low.

LD: Lowest depletion (spawning biomass relative to dynamic SSB_{MSY}).

Management objectives: Formally adopted social, economic, biological, ecosystem, and political (or other) goals for a stock and fishery. They include high-level or conceptual objectives often expressed in legislation, conventions or similar documents. They must also include operational objectives that are specific and measurable, with associated timelines. When management objectives are referenced in the context of management procedures, the latter, more specific definition applies, but sometimes conceptual objectives are adopted first (e.g., Rec. 18-03 for ABFT).

Management procedure (MP): Some combination of monitoring, assessment, harvest control rule and management action designed to meet the stated objectives of a fishery, and which has been simulation tested for performance and adequate robustness to uncertainties. Also known as a harvest strategy.

Management strategy evaluation (MSE): A simulation-based, analytical framework used to evaluate the performance of multiple management procedures relative to the pre-specified management objectives.

Operating model (OM): A model representing a plausible scenario for stock and fishery dynamics that is used to simulation test the management performance of CMPs. Multiple models will usually be considered to reflect the uncertainties about the dynamics of the resource and fishery, thereby testing the robustness of management procedures.

Performance statistic: A quantitative expression of a management objective used to evaluate how well an objective is being achieved by determining the proximity of the current value of the statistic to the objective. Also known as a performance metric or performance indicator.

Reference Grid: The operating models that represent the most important uncertainties in stock and fishing dynamics, which are used as the principal basis for evaluating CMP performance. The reference operating models are specified according to factors (e.g., natural mortality rate) that have multiple levels (possible scenarios for each factor, e.g., high / low natural mortality rate). Reference operating models are organized in a usually fully crossed orthogonal 'grid' of all factors and levels.

Robustness Set: Other potentially important uncertainties in stock and fishing dynamics may be included in a Robustness Set of operating models that provide additional tests of CMP performance robustness. They can be used to further discriminate between CMPs. Compared to the Reference Grid operating models, the Robustness Set models will be typically less plausible and/or influential on performance.

VarC: Average % variation in TAC between management periods.

Appendix 12

Atlantic Bluefin Tuna MSE - Preliminary Results & Next Steps

Executive Summary

This document presents updated results of the Atlantic bluefin tuna management strategy evaluation (MSE). The intention is to provide sufficient knowledge to facilitate discussion among scientists, fishery managers and other stakeholders at the 4 March 2022 meeting of Panel 2. This document summarizes some preliminary results and highlights key areas for Panel 2 input.

Candidate Management Procedures

There are currently 9 candidate management procedures (CMPs)¹ under development by 6 different international teams of scientists (**Table 1**). All currently assume a 2-year management cycle and calculate a separate total allowable catch (TAC) for the West and East management areas.

Key information

The SCRS proposes a two-step process for facilitating CMP selection.

Development tuning for CMP comparison (Step 1)

- CMPs are being tested on a common Br30² performance level (currently 1.0, 1.25 or 1.5, for each stock)
- SCRS will then rank CMPs across the remaining performance statistics corresponding to yield, status, safety and stability objectives
- Panel 2 will then be able to evaluate relative performance of the CMPs to select one or several top CMPs

Performance tuning of culled list of CMPs to determine the final CMP specifications (Step 2)

- All CMPs include at least one tuning parameter for each area that can be adjusted to determine how heavily or lightly it applies fishing pressure.
- These tuning parameters can be altered to achieve desired performance on the risk-reward tradeoff (i.e., catch vs. biomass) for each of the East area/eastern stock and West area/western stock.
- Once top performing CMPs are selected in step 1 they will be *performance tuned* to best achieve Commission objectives. This dial setting will be fixed for the adopted MP.

Preliminary Results

We present preliminary results from anonymous CMPs selected to show key performance tradeoffs for competing management objectives. All CMPs will be refined and improved over the coming months. **Figures 1-6** depict preliminary results and key material. As requested by Panel 2 we have added a table of the percentage of biomass in each area that is of Eastern Stock origin by decade and by region, overall operating models in the reference grid (**Table 2**).

¹ While 9 CMPs are under development, not all will be deemed effective enough to be eligible candidates for MP adoption. Only 2 or 3 CMPs will be presented to the final Panel meeting before the Commission meeting for selection of one to present to the Commission. ² Br30 is the biomass ratio, or spawning stock biomass (SSB) relative to dynamic SSB_{MSV}, after 30 years.

¹⁰⁴

Next Steps

Three Panel 2 meetings are scheduled in 2022 for the exchange of information among the SCRS, Panel 2, and stakeholders in advance of the 2022 Commission meeting. The Bluefin Species Group has also appointed ambassadors to help improve understanding of the MSE and answer questions and will continue with the Ambassador meetings. These experts include English, French and Spanish speakers.

At the 4 March 2022 Panel 2 meeting, feedback will be requested on:

- The % TAC change and retention of the default of no caps
- Performance statistics, noting that we currently have 17 but have elevated 8 to be the most useful for distinguishing performance differences across CMPs: AvgBr, Br30, OFT, LD (5% and 15%iles), AvC10, AvC30, VarC (See PA2_24 for descriptions) and still have a statistic for fishing mortality in development
- Initial operational management objectives
- The process of CMP selection and CMP performance tuning.
- What additional information PA-2 needs to facilitate the decision points (Noted below) for the 9 May Panel 2 meeting.

At the 9 May 2022 Panel 2 meeting, feedback will be requested on:

- Decisions on final operational management objectives (e.g., Blim) and associated performance statistics
- Decisions on the process for final CMP selection- culling the 9 down to 3 or fewer
 - Development tuning
 - Performance tuning
- Decisions on certain CMP specifications
 - Final agreement on TAC change interval
 - Final agreement regarding limitations on % TAC change up and down
- Feedback on the culled list of CMPs

Other Resources

Atlantic Bluefin Tuna MSE splash page, including interactive Shiny App (English only)

Harveststrategies.org MSE outreach materials (multiple languages)

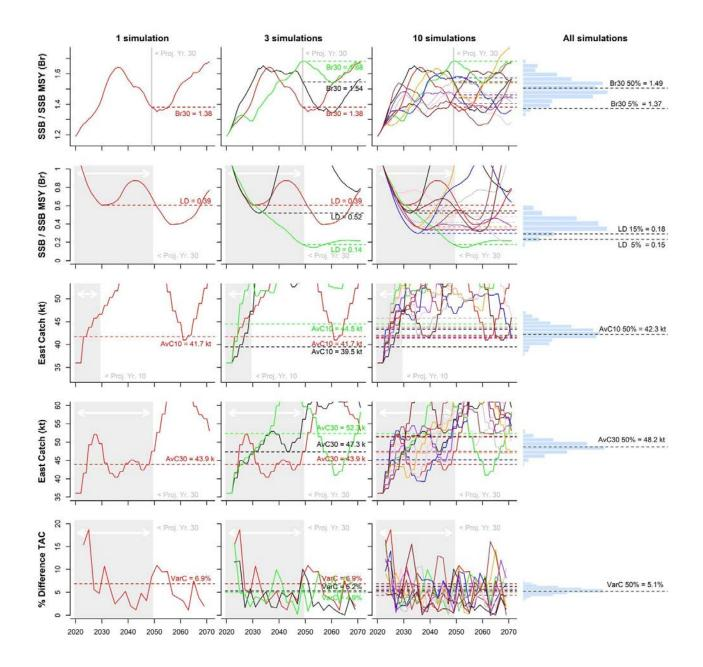


Figure 1. Visual descriptions of the calculation of five key performance statistics illustrating one simulation (first column), three simulations (second column) and ten simulations (third column) for one operating model (OM) and one CMP. The fourth column shows a histogram of values across all simulations (100 in this case) over the relevant time period (shaded area), providing an example of how the statistic is calculated (black text).

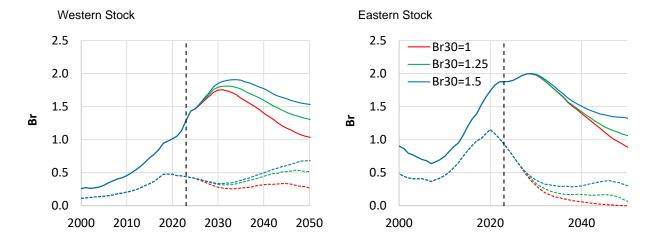


Figure 2. Western (left) and Eastern (right) stock time series of SSB/SSB_{MSY} (median and lower 5 percentile across all OMs) for three different Br30 tuning targets for the CMPs shown in previous Figure (CMP1-red, CMP2-green, CMP3-blue). These three CMPs are one actual CMP tuned to three different Br30 values. The solid lines show the median, and the dashed lines show the lower 5th percentile (i.e., meaning that 5% of biomass values across all OMs and all simulations fall below the dashed lines). The red dashed line in the right panel illustrates the risk of eastern stock collapse with a development tuning target of Br30=1.

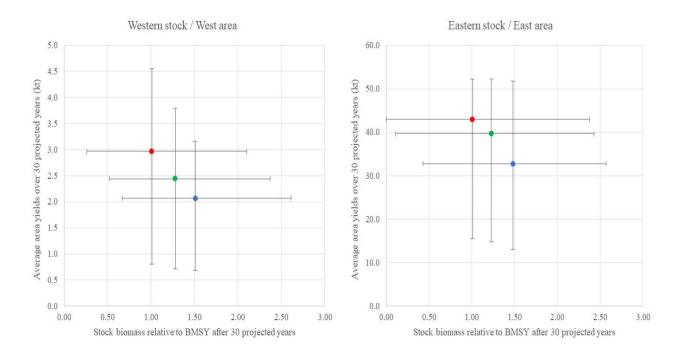


Figure 3. Western (left) and Eastern (right) Area Yields (what is taken by fishing over 30 years, expressed as annual average) vs spawning stock biomass (how much of the resource remains after those 30 years) for three CMPs (CMP1 – red, CMP2 – green, CMP3 – blue), with three different median Br30 tunings. The 90% probability intervals are also shown (by the error bars), again illustrating the danger of stock collapse with a development tuning target of Br30=1.

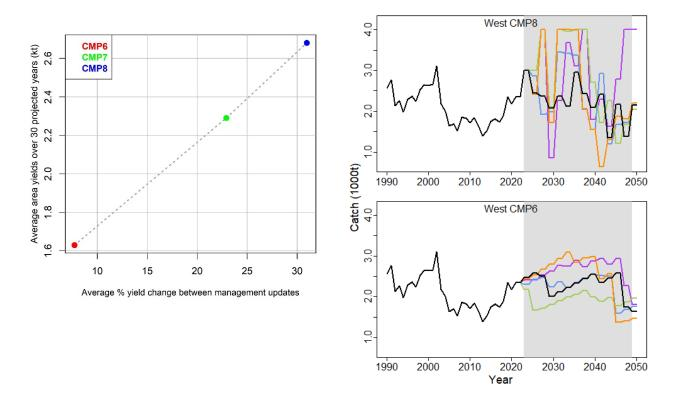


Figure 4. Performance trade-off between West area yields and yield variability. The left panel shows the tradeoff on average over the 30-year projection period across three CMPs (CMP6 – red, CMP7 – green, CMP8 – blue) with comparable biomass performance. Higher catches of CMP8 (upper right blue point) result in higher variability (>30%) of the extent of TAC changes whereas CMP6 (lower right red point) has lower but more stable catches (<10% average annual change in TAC). The right panel shows the time series of annual catches for CMP6 (bottom right) and CMP8 (top right) for the 30-year projection period (shaded), as well as the historical period. The four colored lines depict projections from four different possible future simulations (possible realities, arising mainly from differences in future recruitments) generated from one operating model to display the potential variability, with the median shown in black. The tighter cluster of catch trajectories for CMP6 illustrates the greater stability in catches compared to CMP8 with its higher average yield, demonstrating the trade-off between yield and yield variability.

West	Br30 target	VarC (median)	AvC10 (median)	AvC30 (median)	LD (5th percentile)	LD (15th percentile)
CMP1	1.25	13.79	3.09	2.87	0.22	0.43
CMP2	1.25	11.36	2.05	2.21	0.26	0.48
CMP3	1.25	15.97	2.96	2.53	0.02	0.25
East	Br30 target	VarC (median)	AvC10 (median)	AvC30 (median)	LD (5th percentile)	LD (15th percentile)
CMP1	1.50	16.72	39.06	37.65	0.30	0.55
CMP2	1.50	11.41	34.74	28.50	0.33	0.52
CMP3	1.50	13.95	41.48	30.29	0.07	0.29

Figure 5. Demonstration of the 'Quilt' plot, which illustrates an approach for summarizing the performance of candidate management procedures from development tuning. All CMPs are tuned to meet the same median Br30 value (in this case, 1.25 for the western stock and 1.5 for the eastern stock) to elucidate relative performance across other statistics. This 'levels' the field to facilitate evaluating choices amongst top performing CMPs. Six key performance statistics are shown, which are illustrated above. The absolute value of the statistic is shown, and the CMPs are ranked, and color coded within a column. The colors are simply for visual representation of best (green), intermediate (yellow) and worst (red) within a column. Note that while red highlights the worst performing CMP for that statistic, it does not necessarily indicate unacceptable performance.

	VarC	AvC10	AvC30	AvgBr	LD		Cato	h by Area (1000t)		ſ	SSB/	SSBMSY dynamic	
	(50%)	(50%)	(50%)	(5%)	(5%)								
CMP1 +20 / - 20% on						- 80	Simuation 1			8 -			< <u> </u>
TAC change	11.3	35.9	31.1	0.40	0.07	0	Simulation 2				CMP1	1	$\langle \rangle$
CMP2 +20 / -30% on										<u>د</u>	CMP2	//	\mathbb{N}
TAC change	12.3	36.6	30.9	0.61	0.11	-				2		/	
						- 09	1			。			
% change in performance	9%	2%	-1%	51%	51%					~ 7		11	
Higher per reduction a stock recov	allow very	/s fo with	r fas i little	ter		0 20 				0.0 0.5 1.0 1.5	K		
loss in yiel	d ov	er tir	me				2020 20)40 20)60	-	020 20)40 20	060

Figure 6. Rationale for allowing asymmetrical catch stability restrictions, using 20% for TAC increases but greater than 20% percent for TAC decreases. Allowing greater than 20% reductions in TAC leads to limited loss in total catch and substantial improvement in safety. The table on the left shows performance and percent change in performance for five performance statistics for two CMPs. CMP1 uses a maximum change of 20% for both TAC increases and decreases. CMP2 limits TAC increases to 20% but with up to a 30% limit on TAC decreases. Higher percentage TAC reduction allows for faster resource recovery with minimal loss in yield and minimal change in variability in catch. The Figures on the right show the catch (for the Eastern area, middle right) and SSB/SSB_{MSY} (for the Eastern stock, far right) for two simulations of each CMP.

СМ	Indices used	C 1	Formulae for calculating TACs	References
P	EAST	WEST		
FZ	FR AER SUV2 JPN LL NEAtl2 W-MED LAR SUV	US RR 66-144, CAN SWNS RR US-MEX GOM PLL	TACs are product of stock-specific F0.1 estimates and estimate of US-MEX GOM PLL for the West and W-MED LAR SUV for the East.	SCRS/2020/144 SCRS/2021/122
AI	All	All	Artificial intelligence MP that fishes regional biomass at a fixed harvest rate.	SCRS/2021/028
BR	FR AER SUV2 W-MED LAR SUV MOR POR TRAP JPN LL NEAtl2	GOM LAR SUV US RR 66-144 US-MEX GOM PLL JPN LL West2 CAN SWNS RR	TACs set using a relative harvest rate for a reference year (2018) applied to the 2-year moving average of a combined master abundance index. In recent refinement, the weighting range across individual indices on the east area master index has been reduced, given, resulting in improved resource conservation performance.	SCRS/2021/121 SCRS/2021/152
EA	FR AER SUV2 W-MED LAR SUV MOR POR TRAP JPN LL NEAtl2	GOM LAR SUV JPN LL West2 US RR 66-144 US-MEX GOM PLL	Adjust TAC based on ratio of current and target abundance index.	SCRS/2021/032 SCRS/2021/P/046
LW	W-MED LAR SUV JPN LL NEAtl	GOM LAR SUV MEXUS_LL	TAC is adjusted based on comparing current relative harvest rate to reference period (2019) relative harvest rate.	SCRS/2021/127
NC	MOR POR TRAP	US-MEX GOM PLL	TAC is updated using an average of an index in recent years compared to and average in previous years. The scale of TAC increase/decrease is controlled based on the trend in catches and indices	SCRS/2021/122
PW	JPN LL NEAtl2 GOM LAR SUV	US-MEX GOM PLL GOM LAR SUV	TAC is adjusted based on comparing current relative harvest rate to reference period (2019) relative harvest rate.	SCRS/2021/155
TC	MOR POR TRAP JPN LL NEAtl2 W-MED LAR SUV GBYP AER SUV BAR	US RR 66-144	TAC is adjusted based on F/F_{MSY} and B/B_{MSY} .	SCRS/2020/150 SCRS/2020/165
TN	JPN LL NEAtl2	US RR 66-144 JPN LL West2	Both area TACs calculated based on their respective JPN LL moving averages.	SCRS/2020/151 SCRS/2021/041

Table 1. Table of candidate management procedures (CMPs), indicating in red where changes have occurred since the November Panel 2 meeting.

East indices: FR AER SUV2 – French aerial survey in the Mediterranean; JPN LL NEAtl2 – Japanese longline index in the Northeast Atlantic; W-MED LAR SUV – Larval survey in the western Mediterranean; MOR POR Trap – Moroccan-Portuguese trap index; GBYP AER SUV BAR – GBYP aerial survey in the Balearics

West indices: US RR 66-144 – U.S. recreational rod & reel index for fish 66-144 cm; CAN SWNS RR – Canadian Southwest Nova Scotia handline index; US-MEX GOM PLL – U.S. & Mexico combined longline index for the Gulf of Mexico; GOM LAR SUV – U.S. larval survey in the Gulf of Mexico; JPN LL West2 - Japanese longline index for the West Atlantic

Table 2. Percentage of biomass in each area that is of Eastern Stock origin by decade and by region, over all 24 operating models (noting that for recruitment level 3 the historical time period is the same as for recruitment level 1) in the reference grid. The six areas are WATL: Western Atlantic, GSL: Gulf of St Lawrence, SATL: South Atlantic, NATL: North Atlantic, EATL: East Atlantic are described in more detail in the Trials Specification Document. The 5th and 95th percentiles are shown to illustrate the range of variability across the 24 operating models.

Eastern Biomass %		Year					
Area	Percentile	1970	1980	1990	2000	2010	2019
	5%	29.3%	24.7%	28.8%	33.8%	32.6%	46.5%
WATL	Median	40.8%	55.3%	68.6%	80.0%	75.6%	79.8%
	95%	58.4%	63.3%	82.4%	87.7%	84.1%	84.7%
GSL	5%	7.3%	15.8%	20.5%	17.5%	15.5%	24.5%
	Median	22.0%	36.4%	47.2%	60.1%	56.8%	59.7%
	95%	45.3%	49.7%	78.4%	81.1%	86.4%	79.3%
SATL	5%	99.9%	99.9%	99.9%	99.9%	99.9%	99.9%
	Median	100.0%	100.0%	100.0%	100.0%	100.0%	100.0%
	95%	100.0%	100.0%	100.0%	100.0%	100.0%	100.0%
NATL	5%	96.6%	96.9%	98.9%	99.0%	98.7%	98.4%
	Median	98.6%	99.3%	99.7%	99.8%	99.8%	99.8%
	95%	99.7%	99.8%	99.9%	99.9%	99.9%	99.9%
EATL	5%	99.7%	99.8%	99.9%	99.9%	99.8%	99.9%
	Median	99.9%	99.9%	100.0%	100.0%	100.0%	100.0%
	95%	100.0%	100.0%	100.0%	100.0%	100.0%	100.0%